

CITY OF FORT LAUDERDALE COMMUNITY REDEVELOPMENT AGENCY

September 9, 2021

Mr. Felipe Yalale Yalale Holdings LLLP 500 West Cypress Creek Road, Suite 455 Fort Lauderdale, Fl 33309

Mr. Frank Guerra Altis Cardinal Living LLC 901 Ponce De Leon Blvd. Suite 401 Coral Gables, Florida 33134

This Amended Letter of Intent replaces and supersedes that Letter of Intent dated January 28, 2020.

Re: Letter of intent to provide a forgivable loan in an amount not to exceed Eight Million Four Hundred Thousand and No/100 Dollars (\$8,400,000) and a non-forgivable loan in the amount of Three Million Six Hundred Thousand and No/100 Dollars (\$3,600,000) to West Village, LLC, a Florida limited liability company ("West Village" or "Borrower") to be secured by a lien on multiple parcels described in Exhibit A (the "Property") to partially fund hard costs of construction of a mixed use development on the Property (the "Project")

Dear Mr. Yalale and Mr. Guerra:

This letter is intended to establish a framework for preparation and execution a Development Agreement under the Development Incentive Program (the "Development Agreement") by and between the Fort Lauderdale Community Redevelopment Agency (the "Lender" or "CRA") and West Village. Subject to the terms and conditions set forth herein and in the Development Agreement and other documents, Lender agrees to fund a forgivable loan to Borrower in an amount not to exceed Eight Million Four Hundred Thousand and No/100 Dollars (\$8,400,000) (the "Forgivable Loan") and a non-forgivable loan in the amount of Three Million Six Hundred Thousand and No/100 (\$3,600,000) (the "Non-Forgivable Loan") (collectively, the Forgivable Loan and Non-Forgivable Loan are referred to as the "DIP Loans") that will be used to fund hard costs of construction of the Project on the Property. It is

anticipated that the parties shall negotiate and execute a Development Agreement within four(4) months after the date the CRA board approves this award of funding under this amended Letter of Intent and ratifies the sale of the CRA Property.

ACQUISITION OF LAND: West Village acquired title to the real property located at 714 Sistrunk Blvd. and 526 NW 7th Terrace, Fort Lauderdale, Florida ("CRA Property") from the Agency pursuant to the Letter of Intent dated January 28, 2020.

COMPLETION DATE: The Project and all amenities shall be completed within sixty-four (64) months from the effective date of the Development Agreement, subject to extensions granted by the CRA's Executive Director for delays caused by circumstances beyond the Borrower's control but not due to a lack of funding to complete the Project. Completion Date is defined as the date on which a Certificate of Occupancy has been issued by the City of Fort Lauderdale or other governing authority and an approval letter of the Project has been issued by the Agency or its successor. If the Project is not completed by the sunset date of the CRA, then the CRA obligation to fund any undisbursed funds under the DIP Loans may be terminated.

USES OF PROCEEDS: West Village acknowledges that the proceeds of the DIP Loans shall be used to reimburse or fund hard costs of construction of a mixed use development, consisting of two (2) six (6) story buildings which shall include 455 multifamily rental units of apartments and townhomes, commercial space of 17,752 square feet approximately and a six story parking structure with 533 parking spaces (the "Project") according to a construction budget approved by the CRA Executive Director, as may be amended by Borrower and its construction lender, so long as such expenses are allowed in accordance with Part III, Chapter 163, Florida Statutes. The proposed site plan and illustrations are attached hereto as Exhibit B. The CRA proceeds shall not be used for operating and administrative expenses of the Project, general conditions or for soft costs related to construction of the Project. Further, hard costs are defined as costs for work, labor and materials required to construct the buildings.

PHASES OF CONSTRUCTION: West Village intends to construct the Project in one phase.

RESERVATION OF COMMERCIAL SPACE: As a condition of the DIP Loans, Borrower shall cause the owner of the Property to provide 4,000 square feet of commercial retail space of the Project to the CRA, or its successors, for a minimum of five years at a rate of \$12.00 per square foot plus common area maintenance expenses, with the understanding that the CRA, or its successors, may sublet all or a portion of the retail space to small businesses as part of its initiative to support and sustain small businesses. The CRA, or its successors, shall have the absolute right to assign its entire leasehold interest to a third party, without recourse. All subtenants must comply with applicable rules and regulations of related to rental of the retail space

and will receive the same benefits and privileges as other similarly situated tenants. The CRA, or its successor, reserves the right to charge rent in excess of the rate charged by West Village and the Borrower, or its successor and/or assigns, shall not be entitled to share in the excess rents or receive any benefits from the excess rents.

CONDITIONS FOR CLOSING: The Lender shall have no obligation to close on the DIP Loans until completion of the following conditions to the satisfaction of the Lender in its sole discretion:

- 1. Review and acceptance of environmental assessment on the Property;
- Satisfactory evidence that Borrower has sufficient equity to complete construction of the Project;
- 3. Receipt and review of a draw schedule, construction schedule and budget, sources and uses, project schedule, survey and schedule of values for the Project:
- 4. Receipt and review of a construction contract between the Borrower and a qualified and experienced general contractor along with copy of the general contractor's license;
- 5. Certificate of Good Standing and corporate authorization of the Borrower and its controlling entities;
- 6. Builder's Risk Insurance and Payment and Performance Bond listing the CRA as an additional obligee (to the extent required by the Borrower's construction lender) and such other insurances as are customary and standard for a Project of this scope and size;
- 7. Title Insurance Commitment and policy insuring the interest of the CRA in the Property in the amount of the DIP Loans, deleting all schedule B-I requirements and all standard exceptions, subject to those special exceptions approved by the Executive Director;
- 8. Simultaneous closing with the construction lender which shall include a guaranty of payment and completion by Alberto J. Suarez, Anthony Seijas, and Frank Guerra and any other individual, if required by the construction lender:
- 9. All development approvals from the appropriate governing authority have been issued for the Project;
- 10. Execution of the CRA documents for the DIP Loans, including without limitation, the Promissory Notes, Second Mortgage, Assignment of Leases, Rents and Profits, Assignment of Development Approvals, Environmental Indemnity Agreement, Construction Loan Agreement, Regulatory Agreement, Security Agreement, UCC-1 Financing Statement, Funding Agreement, Development Agreement, Commercial Lease, Negative Pledge Agreement and such other agreements and instruments required by the CRA
- 11 in the Property or Borrower and its controlling entities along with copies of the organizational documents;
- 12. Such other documents, instruments, studies, analysis and evaluation as required by the CRA in the exercise of its reasonable discretion.

(Note: The CRA reserves the right to assign and convey all right, title and interest in the DIP Loans to a third party, without recourse, without consent of the Borrower. However, the CRA will provide Borrower advance notice before any assignment or conveyance contemplated in this paragraph.)

LOAN PAYMENTS AND TERM: Repayment of the Forgivable Loan shall not be required except in the event of default as defined in the Development Agreement. The Non-Forgivable Loan requires a repayment of \$360,000 payable in quarterly installments per year over ten (10) years starting twelve (12) months from the date a Certificate of Occupancy is issued for the Project and each anniversary date thereafter. The Non-Forgivable Loan may be prepaid in whole or part without any prepayment penalty and shall contain a 15 day grace period. Thereafter, a late fee of 5% of the payment due shall be assessed. Neither loan shall be subject to a charge of interest except in the event of default. Upon such an occurrence, interest shall accrue at the maximum rate permitted by law

The Forgivable Loan shall be discharged upon satisfaction of the following conditions:

Issuance of a Certificate of Occupancy by the appropriate governmental authority for the entire Project.

The Non-Forgivable Loan shall be satisfied upon payment of the principal balance owed plus accrued interest, late fees, advances and other fees, costs and expenses due and owing under the Non-Forgivable Loan. If the Project is refinanced or sold, then the Non-Forgivable Loan shall be due in full.

COVENANT TO FUND: The Lender shall budget and appropriate legally available funds sufficient to fully fund the DIP Loans by Fiscal Year 2022/2023, beginning with fiscal year 2019/2020, as follow, subject to the approval as to form and substance by the CRA's General Counsel and City Auditor, as follows:

Fiscal Year- 2019/2020- \$1,000,000

Fiscal Year- 2020/2021- \$3,000,000

Fiscal Year- 2021/2022- \$3,500,000

Fiscal Year- 2022/2023 \$4,500,000

Such obligations to annually appropriate and disburse the DIP Loans are subordinate to overhead and administrative costs related to operating and managing the CRA and senior CRA debt and previously approved CRA projects.

LOAN DISBURSEMENTS: The Borrower and Lender, in consultation with the construction lender, shall develop a schedule for disbursement of the DIP Loans proceeds as constrained by the CRA annual budget appropriation and construction schedule for completion of the Project. Such disbursement schedule shall be incorporated in a Construction Loan Agreement and Funding Agreement, if necessary. Both parties anticipate a portion of the DIP Loans may be available to fund construction draws. If so, then, after the Borrower's cash equity contribution required by the Lender has been exhausted, the CRA shall fund construction draws pari passu with the construction lender and only for hard costs. To the extent CRA funds are available after construction has commenced and the construction lender has to advance construction funds on behalf of the CRA, then CRA funds will be used to reimburse the construction lender for hard costs only and only to extent that the CRA would have funded had the proceeds been available. The construction lender may make additional or future advances under the construction loan so long as the principal balance of the Forgivable Loan and the principal balance of the construction/permanent loan does not exceed a loan to value ratio of 100% as determined by a current MAI appraisal based on the as completed Project.

DEVELOPMENT FEE: Subject to reconciliation with any conflicts with the requirements of the construction lender, Borrower, or its affiliates or other related third parties, agree to receive its Development Fee for this Project in stages. Ten Percent (10%) of the fee shall be paid at closing on the construction loan, sixty five percent (65%) during construction (prorata over the total number of construction draws) and the balance shall be paid upon issuance of a Certificate of Occupancy for the entire Project. The CRA reserves the right to change the timing of payments upon review of the construction lender draw schedule and other relevant factors. Notwithstanding, the DIP Loans are not a source of payment for the Development Fee.

CLOSING COSTS: Borrower shall bear all closing and transactional fees, expenses and costs, including without limitation, documentary stamp taxes, intangible taxes, title insurance premium and search fees, recording fees, in connection with closing on the DIP Loans.

SECOND MORTGAGE AND SUBORDINATION: The DIP Loans shall be secured by a second mortgage, assignment of leases, rents, profits and proceeds on the Property, including the CRA Property, and security interest in the personal property of the Project in favor of the CRA, subordinate to the lien of the First Mortgage of the

construction/permanent lender. The Borrower agrees that the First Mortgage shall include a provision requiring the First Mortgagee to give notice of default and an opportunity to cure in favor of the CRA. Borrower shall execute a negative pledge agreement in which it agrees not to further encumber the Property including the CRA Property. Any approvals of subsequent agreements required by Borrower or the First Mortgage lender as a condition of closing the DIP loans, shall be granted at the discretion of the CRA's Executive Director without any further approval of the governing body of the CRA, subject to approval of the CRA General Counsel.

LOCAL CONTRACTING: Borrower will use its best efforts to work with the Lender to notify local business firms, minority owned firms, women-owned firms or labor surplus area firms of the opportunity to submit bids for construction work on the Project, with the goal of achieving a minimum 30% participation for minorities. Further, Borrower shall use its best efforts to hire local business firms, minority owned firms, women owned firms for the operation and management of the residential and commercial uses within the Project and shall provide annual reports, in form, substance and content, acceptable to the CRA and its successors and/or assigns. The CRA reserves the right to record a Regulatory Agreement on the Property as a covenant running with the land.

LOAN DEFAULT: The occurrence of any one or more of the following Loan Defaults and the continuance thereof uncured or uncorrected for a period of 30 days, or longer period of time as may be necessary so long as Borrower is diligently pursuing cure, following proper notice, except for monetary defaults which shall have a grace period of 15 days and Lender shall not be required to give notice:

- 1) Borrower fails to maintain managerial control and decision-making authority over the Project until the DIP Loans are satisfied; or
- 2) A final order, judgment or decree is entered by any court of competent jurisdiction adjudicating the Borrower bankrupt or insolvent; or
- 3) Any misrepresentation made by Borrower in any material respect and which adversely affects the rights, duties and obligations of the CRA; or
- 4) Foreclosure proceedings have commenced against the Project; or
- 5) A default under the First Mortgage and subsequent failure to cure within applicable cure periods; or
- 6) Failure to make payments under the Forgivable Loan as they become due or pay the real property taxes and insurance on the Project; or

7) Such other commercially reasonable defaults as incorporated in the Development Agreement and other CRA loan documents.

MAINTENANCE/REPAIRS: Upon completion of the Project, Borrower, its successors and/or assigns, shall have a continuing obligation to maintain the Project in good repair and provide adequate insurance coverages at its expenses, all as set forth in the Development Agreement. All construction will be done in accordance with necessary approvals and the permitted and approved set of plans and specifications by the appropriate governing authority.

INSURANCE: The Borrower and/or the general contractor for the Project, as applicable, shall purchase and maintain at its own expense, insurance, as may be required by the Lender and shall include the Lender as an "Additional Insured".

RIGHT TO AUDIT: Lender shall have the right to audit, at its expense, the books and records relating to the Project as may be reasonably required, and Borrower shall provide CRA with necessary information to conduct such audit.

CROSS DEFAULT: The Development Agreement, and the Second Mortgage will be cross defaulted with the construction loan and First Mortgage. A default under the Forgivable Loan shall be deemed a default under the Non-Forgivable Loan and vice versa.

BROKER: Borrower certifies that there were no brokers engaged as a result of these DIP Loans and indemnifies the Lender against any claims, losses, fees or expenses in connection with these DIP Loans.

TERMINATION: Prior to execution of the Development Agreement, Lender or Borrower may terminate this letter of intent if any of the following events shall occur: If the Borrower:

- a. Applies for or consent to the appointment of a receiver, trustee, or liquidator for it or for any of its property;
- b. Admit in writing an inability to pay its, debts as they mature;
- c. Make a general assignment for the benefit of creditors;
- d. Be adjudicated bankrupt or insolvent;

- e. Files a voluntary petition or an answer seeking reorganization or an arrangement with creditors or take advantage of any bankruptcy, reorganization, insolvency, readjustment of debt, dissolution, or liquidation law or statute, or file an answer admitting the material allegations of a petition filed against it or them in any proceeding under any such law; or
- f. If condemnation proceedings are commenced against the Project or any part thereof;
- g. If the Lender and Borrower are unable to agree to the terms of the Development Agreement; or
- h. Failure by Borrower to close on the CRA Property; or
- Borrower fails to secure the necessary equity and construction loan on or before June 30, 2022.

ASSIGNMENT: During the term of the DIP Loans, Borrower, developer and owner of the Property shall not sell, assign, convey or transfer (all of the foregoing referred to as an "Assignment") its interest in the Project or Property to any person, or a controlling interest in Borrower or such entities which hold the right, title and interest in the Property or developer of the Project, without the express written consent of the CRA which shall not be unreasonably withheld. CRA shall either approve such Assignment or specify in reasonable detail the basis for its disapproval within thirty (30) days after request for such approval. Such Assignment shall not be valid until the CRA has consented in writing to such Assignment and there shall have been delivered to CRA a true copy of the proposed instruments effecting such Assignment, and an original counterpart of an agreement in which each such assignee assumes and agrees to perform all the terms, covenants and conditions under the DIP Loans on Borrower's, or such applicable entity's, part to be performed, including those matters that arose or became due prior to the effective date of the Assignment, and proof that the assignee has been approved as the successor under all third party agreements affecting the Project and Property. After the aforesaid instruments have been delivered to CRA and CRA has consented in writing to such Assignments, then from and after the effective date of Assignment, the assigning party shall be released of all obligations under the DIP Loans for matters arising after the effective date of the Assignment, but shall remain liable to the CRA for all obligations under the DIP Loans relating to matters that arose or became due prior to the effective date of the Assignment. The factors upon which CRA may base its decision on whether to grant consent to an Assignment will be limited to whether (i) the proposed assignee and/or any of the direct or indirect principals of such proposed assignee (as may be set forth in a certification to the Agency by a certified public accountant) meets standards of creditworthiness and have sufficient financial resources to acquire, operate, manage and maintain the Project, (ii) the proposed assignee has the reasonable ability to perform the obligations of the Borrower under the DIP Loans or other parties related to the Project; (iii) the proposed assignee has prior business experience related to operating property with uses similar to the Project, (iv) the reputation of the proposed assignee, (v) the form of the documents evidencing the assignment and the assumption, and (vi) other reasonable factors. Borrower agrees to disclose the principals with controlling interest in the Borrower, owner of the land and building and the developer of the Project and to provide such documents requested by the CRA in a timely manner. Notwithstanding this process for Assignment, Frank Guerra, Alberto J. Suarez and Anthony Seijas and Felipe Yalale shall retain managerial and decision making control over the Project during the term of the DIP Loans.

PUBLIC RECORDS. Unless a specific statutory exemption exists, all documents, instruments, surveys, reports, etc. received by the CRA are subject to review by the public.

The Letter of Intent shall be made and construed in accordance with the laws of the State of Florida.

The individuals executing this Letter of Intent are authorized to execute this letter on behalf of the respective entities.

The provisions of the Letter of Intent cannot be modified unless such modification is in writing and signed by Lender and Borrower.

This Letter of Intent has been issued for the sole and exclusive benefit of the Borrower and no third party shall have any rights hereunder without the express written consent of the Lender. Further, Borrower shall not assign its rights under this Letter of Intent without the written consent of the Lender which may be withheld in its sole discretion.

Lender and Borrower agree to act in good faith to formalize the Development Agreement within a timely manner. However, nothing in this letter of intent shall be deemed an obligation of Lender or Borrower to execute a Development Agreement.

This Letter of Intent may be executed in one or more counterparts, each of which shall constitute an original and together shall constitute one agreement.

SIGNATURES ON FOLLOWING PAGE

IN WITNESS OF THE FOREGOING, the parties have set their hands and seals the day and year first written above.

WITNESSES:	AGENCY FORT LAUDERDALE COMMUNITY REDEVELOPMENT AGENCY, a Community Redevelopment Agency created pursuant to Chapter 163, Part
Print Name	III, Florida Statutes
	By
ATTEST:	CRA General Counsel: Alain E. Boileau, General Counsel
Jeffrey A. Modarelli, CRA Secretary	Lynn Solomon, Assistant General Counsel
AGREED TO AND ACCEPTED this _	of September, 2021.
WEST VILLAGE, LLC, a Florida limited liability company	
By: Yalale Holdings LLLP, a Florida Li	mited Liability Partnership,
Felipe Yalale MOND GRO	
By: Altis Cardinal Living LLC, a Florid	a Limited Liability Company,
Its: Manager Avl Jec Frank Guerra, Manager	

EXHIBIT A

(LEGAL DESCRIPTIONS OR SUMMARY)

Exhibit "A"

OWNER	FOLKO	ADDRESS					
SISTRUNK 2245 LLC	504203011510	NW 7 TER FORT LAUDERDALE FL 33311					
SISTRUNK 2245 LLC	504203011270	701 W SISTRUNK BLVD FORT LAUDERDALE FL 33311					
SISTRUNK 2245 LLC	504203011280	785 NW 7 AVE FORT LAUDERDALE FL 39311					
SISTRUNK 2245 LLC	504203011560	NW 7 TER FORT LAUDERDALE FL 93311					
SISTRUNK 2245 LLC	504203011570	NW 7 TER FORT LAUDERDALE FL 35311					
SISTRUNK 2245 LLC	504203011580	NW 7 TER FORT LAUDERDALE FL 33311					
220145 LLC	504203011440	502 NW 7 TER FORT LAUDERDALE FL 33311					
SISTRUNK 2245 LLC	504203011480	NW 7 TER FORT LAUDERDALE FL 33311					
SISTRUNK 2245 LLC	504203011420	500 NW 7 TER FORT LAUDERDALE FL 88811					
SISTRUNK 2245 LLC	504203011290	NW 7 AVE FORT LAUDERDALE FL 33311					
URBANO 500 LLC	504203011460	516 NW 7 TER FORT LAUD ERDALE FL 93811					
URBANG 500 LLC	504203011470	518 NW 7 TER FORT LAUDERDALE FL 93811					
SISTRUNK 2245 LLC	504203011380	509 NW 7 AVE FORT LAUDERDALE FL 33311					
SISTRUNK 2245 LLC	504203011400	NW 7 AVE FORT LAUDERDALE FL 33311					
SISTRUNK 2245 LLC	504203011410	NW 7 AVE FORT LAUDERDAUE FL 93311					
220145 LLC	504203011520	NW 7 TER FORT LAUDERDALE FL 33311					
220145 LLC	504203011530	NW 7 TER FORT LAUDERDALE FL 33311					
SISTRUNK 2245 LLC	504203011300	NW 7 AVE FORT LAUDERDALE FL 33311					
SISTRUNK 2245 LLC	504203011320	NW 7 AVE FORT LAUDERDALE FL 93311					
SISTRUNK 2245 LLC	504203011390	NW 7 AVE FORT LAUDERDALE FL 33311					
SISTRUNK 2245 LLC	504203011340	NW 7 AVE FORT LAUDERDALE FL 33311					
SISTRUNK 2245 LLC	504203011350	NW 7 AVE FORT LAUDERDALE FL 33311					
SISTRUNK 2245 LLC	504203011960	NW 7 AVE FORT LAUDERDALE FL 33311					
SISTRUNK 2245 LLC	504203011390	NW 7 AVE FORT LAUDERDALE FL 39311					
SISTRUNK 2245 LLC	504203011540	NW 7 TER FORT LAUDERDALE FL 33311					
SISTRUNK 2245 LLC	504203011550	NW 7 TER FORT LAUDERDALE FL 33311					
SISTRUNK 2245 LLC	504203011450	NW 7 TER FORT LAUDERDALE FL 33311					
SISTRUNK 2245 LLC	504209011370	517 NW 7 AVE FORT LAUDERDALE FL 33811					
SISTRUNK 2245 LLC	504203011490	NW 7 TER FORT LAUDERDALE FL 93311					
FORT LAUDERDALE COMMUNITY REDEVELOPMENT AGENCY	504203011500	526 NW 7 TER FORT LAUDERDALE FL 93311					
FORT LAUDERDALE COMMUNITY REDEVELOPMENT AGENCY	504203011590	714 SISTRUNK BLVD FORT LAUDERDALE FL BS311					

EXHIBIT B SITE PLAN ILLUSTRATIONS

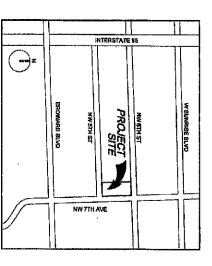




CITY SUBMITTAL - DRC REVIEW FOR

501 NW 7TH AVENUE FORT LAUDERDALE FL 33311

WEST VILLAGE SITE PLAN





LOCATION MAP SECTION 34, TOWNSHIP 485, RANGE 42E

Exhibit 2

PROJECT No. 09535.01 SUBMITTAL DATE: 03/08/2019 Signs of Florids Cartificate of Authorization Number - 7928 PH (954) 786-3400 2160 NW 82rd Avenue Dorst, Florids 33122

CAM # 20-0011 Exhibit 2 Page 1 of 32

CAM # 20-0011 Exhibit 2 Page 2 of 32

SITE:
PARGILIE
PRODUCTS IN USETNAM
INCOPPE LANGERQUER, 2251
POSICIONO SAGREGICES TOTOM SOURDINGS WOLL TOTOMORY WAS THE SUE WOORTS NOS THE SOUR WOORTS PRINCIPLE
SITE ACCORDANCE TO MAY AND
SITE ACCORDANCE TO MAY AND
SITE OF CAUGHT COME
SI PARCEL I STIT MODRESS INV 2 ANE FORT LANCESCALE PL 2001 POLICI PO SOCIOTO COS POLICI PO SOCIOTO COS SURVEY NOTES: COTTONO SOCIALISMENT OF SCHOOL AND LOCAL PROPERTY AND LANGUAGE TO SCHOOL AND LANGUAGE TO SC AND HOUSE OF THE PARTY OF THE P THIS SUPPLY SETUPDING OF COMMINION AND PROPERTY OF MEMBERS BETWEEN THE SUPPLY SETUPDING ACCUSACY OF FROM HE WAS RETAKE ORGANIZED THE FUND AND OF SUPPLY SETUPDING THE ACCUSACY OF FAMILY BY MESSAGEMENT AND ALL DATED OF ACCUSAGE ORDINATION PROMISE WAS FORMULTED BY SECUPTIONS OF MEMBERS AND ACCUSACY OF THE SETUPDING ACCUSACY OF THE SETUPDING AND ACCUSACY OF THE SETUPDING AND ACCUSACY OF THE SETUPDING AND ACCUSACY OF THE SETUPDING ACCUSACY OF THE SETUPD THE EXPECTED VERNICAL ACCIDACY OF THE INFORMATION SHOWS INSIGHT OF A SIGN TO BASED SUBVICIOUS AND A T FOR SUBVICIOUS THE EXPECTION ACCIDANCE AND A T FOR SUBVICIOUS AND A T FOR T SUBVICIOUS AND ndendale primje (octobel et dage octobelog af dage), medaleke ame bele amende for medaleke et delekt, et befør Ramind beforeke helde hene octobelog framende film e bedockeld, med for med kennet for med skoket, delekted bokke «Order amende film THE AVAILATION OF RILE SAID OF THE PLANDAL MARKETSON WE CODE TO HAT FACE OF THE SURVEY WILL WHICE THE SURVEY WAND COMED TO THE SURVEY WAND OF THE SURVEY WAND OF THE SURVEY WAND. REARDER DERWY HER EIN JER EN STE DAN ALASSAND BECHNEC OF MOTTHEFFEN FAST ALDRECHE WERTH LOF OF ROME AL MOT TAMERIALE, ALZONOME TO SHE FAST HEREOF, AN RECONDER HEALT ROOM I, AT PASC AL OF THE PRINCE RECONDER HE HAN SHE CLARK FALVEN LANDE ENFORM HEREOM HERE MEETEN-CITES FOR MEETEN OF YEAR, EASE WORLD, OWNERSHOP, ON OTHER HEETE ATTOMISTS THE EASE SERVICE, LLC, TITLE POLICY RESERVES MEETEN STRUKFT, LEDTER II III DIE o nej theren beden type fand kennet tylk fynk ferddiethio bedroedwaat bost mondet tyfteitlict mettoend Het yn sjottaand to dittituae e lungtitichen bytholechent beit TO THE MATCHAL FLOOD RELEVANCE PROSPERA, PLOOD RESPONDED BATE LAP PROSPERAP NOT TO COMPANY, COMMISSION FOR THIS DAME AUGUST 18, 291-1 THIS PROPRIETY LIES BEZONE IS DUTINZED O 291 AMORDA, CHI-MACE OF FLOOD HAZIND, INCHE PLOOD COME) े कर है रहते हैं के अने भूति ने अपने अंतर अंतर अंतर अंतर के लग्ने अन्य है अने हैं किए हैं होता है अने हैं किए पर दे दे जाते प्रतिकृति के अपने के प्रतिकृति के प् COMPAN SECRETARION OF COMPANY SECRETARION OF COLL TANGENCY ON THE TANGENCY TO THE COLL TANGENCY THE TANGENCY THE TANGENCY TO THE TANGENCY TO THE TANGENCY TO THE TANGENCY THE TANGENCY TO T CONTRACTOR CONTRACTOR

SAW LANGES TO STREET SASS

ALT THE TANK THE TANK TO STREET SASS

ALT THE TANK THE TANK TO STREET SASS

ALT THE TANK THE TANK THE TANK THE TANK THE TANK THE TANK THE TA MOUD SOCIETY STATES OF THE STA ACTORIC SPOOLS 1881 ASS SALI POOLS 1881 ASS SALI POOLS 1881 ASS BATCH 70 PACE OF SHOOM SALES OF SALES O PARTED 27

PARTED AT PROPERTY OF THE PARTED AT CHICAGO PACAGO P CERTIFICATION:
THE REPORT OF T PARCE N. 1921 SALOUT K. HOTHI LEOTEDHE, ACCOMING TO THE PLOT THEREON AS RECOVERED IN PLC BOOK T, PAGE N, PUBLIC RECOVER IN PARCE COUNTY, ROWING, DANS LANCES ESTAINS, LYMIN AND DRIVES IN BROWNING COUNTY, ROWING, DANS N, PAGE N, PUBLIC RECOVERS PARAZILA. LOT 79. RICKE N. HORRY LAURISTRALE, ACCORDAN TO THE FLOT THEREOF AS INCOMEDIO AS PLAT BOOK F. PAISS OF THIRLE RECORDS OF MAINTAINED CHARTE FLORICAS, SACLARIES STALKES, LYRIS AND DERMA OF PROMINDO COURTY, FLORICA. ANCEL IS. 1013 ET 140 DE, TEXCE IS, HOMEN LAUDREMEE, ACCORDING TO THE PLAT THRINGS AS RECORDED AN FLAT BOOK I, PAGE 48, MINI RECORDE OF BRANK CHOIL FOURTH, FLÜRICH, SANCE HOUS BY LATTE, VERICH AND JESUL DE PROPURE COSETY, PLORICA MARCH M. ACOMINATORNA, ACCORDANT ACCORDAN TO THE RACT THORETH ALBERT OCCURTY, PLANT ROOK I, THERE M. WINNERSTONED MARCH M. ACOMINATORNA, ACCORDANT ACCORDANS TO THE RACT THORETH ACCORDANT, PLANT ROOK I, THERE M. WINNERSTONED MARCH M. ACOMINATORNA ACCORDANT ACCORDANCE TO THE RACT THORETH ACCORDANT, PLANT ROOK I, THERE M. WINNERSTONED namen de endem en de la mental de la compaño en tra rum tráncor de reconsed se trat node el para de prime decembre La trator el forme, planca, succulos servate, en de adema de sociado de comete, reconse, esta trateja trategad MARCH, 11 A MARCH, AND SE, ROCK NE, MERTH NAUSBRONE, ACCORDED TO THE READ FORTION AS BECCORDED IN RUE MOCK, I, AUG. AL MARCH RECORDED OF MANAGEME COLUMN, EXCERT, MARCH LIMBS STEELE LEVEL ACCORDER OF MERCHWARD COLUMN, NEUTRIAL USES THE TWO 1875CD WANCE IN 19-MAY ROOM IN HORTH LANGERMAL ACCIDENCY TO HE WAS TRAVELY AS RECOVED IN PLAT BOOK I, MAKE AL PERKE COSTA IN 19-MAY NA ROOM IN HORTH LANGERMAL ACCIDENCY TO HE WAS BROWNED COUNTY, NORMAL ESS HE SHAT IS ARE THERETOR WASHINGTON COUNTY, FLORIDA, SHO LANGERMANTE, LITHER ASSESSIONED HERCHFOOL COUNTY, NORMAL ESS HE SHAT IS ARE THERETOR WASHINGTON COUNTY, FLORIDA, SHO LANGERMANTE, LITHER ASSESSIONED HERCHFOOL COUNTY, NORMAL ESS HE SHAT IS MARCIA (* 1805 M. NOTALLONGRALI, ACCOMPAÑAÑA PAÑALI TAÑAÑA AS RECORDO ALPANACOS LAMÁLA, RUBLÁ RÁGIASA OFILATOR MANACORECCURTA, ILOROM, AMO CHRÓS RIQUEZ, IRROS MO MINOS MARCHANO COMPAT, RABROM, LÍME TREJEST INFÍLIT NOTROS RAPERTY AND ALL TOWNS LAUGHDOME, ACCOMMENT TO THE PLAN THERETY AS RECORDED BETWEENOW, 1, PARTIES, BRILLE RECORDS OF BRANCHED BETWEEN AS RECORDED BETWEEN AND ALL THE THERETY PROPERTY BETWEEN AS RECORDED AND ALL THE SECOND AS A PROPERTY SECOND AS A PROPERTY AS A PROPERTY AS A PROPERTY AND A PROPERTY AND A PROPERTY AS A PROPERTY AND A PR умерс, г 1918 жул, 12 жол 31, вост 14, астото Александа, Арсепраед 10 таб прит тубабут аб вероторо не кул ассес Селад се уманс Всесте в така даер сорот, прверя, 846 ужив батоків, стасу неу профенера серето серету, Асласи. MATCH IS NO 24, ROOM IA MATTH L'AIGHBHAIL ACCORDAG TO THE TAM THERROE AS RECORDET IN TAM BOOM I, TAMÉ AS, NAILE RECORDAGE MALINAULE COUNT, RUBBAN, SHE LIMEN SHEATH, L'INDIA AND READ IN IMPRIMEND COLUMN, RUBBAN IL SAN THE FAST CHIEF RECORDAGE MALINAULE COUNTY, RUBBAN, SHE LIMEN SHEATH, L'INDIA AND READ IN IMPRIMEND COLUMN, RUBBAN IL SAN THE FAST CHIEF PARTILI, Z. Lotis Jado, A. Kozini A. Kozini Pludiároká. Accordano po del Rilat Hadreda as Ricchergo Hájat rédoci, paga al period recordo Of Lormande Zolast, Fichrica. Sed Lengs Stiatz, Lyho, and render Hadreda Courty, Rourda, (1254 sidos ritot d'enve PRICE, I DITS 2 AND 12 EUDON 14, INDRING WOOD LANDS TOURS TO THE PLAT THEREOF AS RESIDENCE THRAS THEORY, IN MER AS, THIS CE RECORDS OF LINES AND SCOUNTY, PLOTEIN, WOOD LANDS STULKTI, LYING AND REPORT HER THROWNED CHAPTER, FLUNDS, ALEXS HOME FROM OF HAVE the land reference to have recom a setanted by the count of emonate, state of ploton, and is desirably as Follows the (understand), less powers, provincients, l'aid sometion no capidolls albeits (district doine, accessanderatrés, as on the Distribée (distribus) inant have andr a curaine, suivery de a transit de l'and distributed als follors ANCHE ANCHE AL MONTH LANGESCHAFT, OCCUPATION OF THE PROPERTY OF SECURICAL MONTH, PLANTED AND THE SECTION OF THE PROPERTY OF THE SECTION OF THE PROPERTY OF THE PROPERTY OF THE PROPERTY OF THE SECTION OF THE PROPERTY OF THE ANDER CAMPA, VINDERS FOR THE TRANSPORT TO THE WAY DESCRIPT TO THE TRANSPORT THE SECURITY OF THE TRANSPORT OF T THE PROPERTY OF THE TRANSPORT OF THE TRANSPORT TO THE WAY DESCRIPT TO THE TRANSPORT OF THE TRANSPOR once. S Of 11 hour 4, month landbouge accomming to the MLM therefor as recommed betalt moon 1, uses as presid recombs Enhanced Couple, Ploten, end lands steate, then anothered werenaved couplet, plotens, lich the Eusy is fert therefor PROCEA. (URS 2, P. N. R) AND G. BLOCK K. ADERS (AUDITUM), ACCORDING TO THE FLAT THERBOOK AS RECORDED IN FLAT STOCK Y FACE AS THE SECOND OF HIMMANDE COLOUTY ELEVEN, INC. LAMBS STUDYE LYMIN AND MESON ASSISTED COLOUTY FLUTHER, LISTS THE SECOND STEEL THERBOOK COLOUTY FLUTHER, LISTS THE SECOND STEEL THE ynchij Cysamud, Rock Hannen Laucethall Accholuse 175 fresau Hebber as Reconsto in Past Scor. Lyge 4a, feirchetho Se arrander Colete, Reconda, Syst Lymb Seillet, Lyng and Berg et Bergrafo Colute, July 100. e "ne desert property has eccess to have a frield, dat de street, dat de altres dock de trédése the scools of al Deuxes (composée) has eccolone et Peregraphi, al Johann de the Street Chamid to Chamba that the Serent Peregraf 5 ties (12.24) AMERILA. 1971 M. RICCH M. HERFA LAMERSHAM ALEXINEMNI TO THE PLAT THEREOF AS REQUESTED IN MAY 300M T, PAGE AT THRUE MELDINGS OF MANDALINE COORTY, TAPRON, MET LAMER STRINTS, L'HACLAND REMO HI RECHARDO COLUTY, TLARIDA. 9 TRANS IS NO QUARTERYD SWODINGE OF BYTE USE AS A SELO O WASTE DWGA, SCHOOLS ON CAMALS OF THE SYS nde 19 (destriku), het werd hat des het gest to ender it beset sys een en ziczozzek syn te kristerijkelt. Des eeldend jarteen syn en en de stad het de stad het de stad de stad syn een de stad syn en de stad het de st Des mit desekt dest oostelet het de destrik syn en de stad de stad stad in de stad syn en de stad de PARCILLY. WITH AM MAY PAY TO REALIZE VENDED A LANGER AND ADDRESS TO THE PLANT THEREOM AS RECORDED AN EAST BOOK IL WILE AL RECORDED OF MANAGEMENT COUNTY, JUCKSON, SADELANDS STRUKTI, LEWIS AND REALIZE MERCHANDED COUNTY, AT ORDER LESS THE TASK AN TIGHT. THEREOM SAPCL IS THE EAST OF FEET OF LOTS MEET ALL MOCK IS, MICHTHIS LANGFORMED TO THE SHAT THE MICHT SEE SECONDED IN THAT BOOK I THE CASE OF MEET ALL MICHTES OF SHAMPHON CLUSTET, ACHOMA, MOT LANGES STELLET, TYTHO AND REMOVED BOTHAMS CLUSTET, ACHOMA, LINE THE SHAPP HE SHAPE SHAPPENED OF THE SHAPP ACHOMA SHAPE LANGES STELLET, TYTHO AND REMOVED BOTHAMS CLUSTET, ACHOMA LINE YANTOLIA 1971 A. WOLA, TACKI M. MARNI DANGONALI. ACCORNAGI 10 THA PLAT THÝTEDÝ AS RÉCONDED RESART BOOK 1, PACE 41. POKIG RECONDE OF NI-MEDIOE CODITY, FLORION, SAUDLAGRANTHATÍ, LINIG AKODIČÍMO NEMOTIMOÚ COLIMÍT, TLORICH. HANDA SY. 107 MJ, IDOCH IV, PROTNI LAUDREDLAE, ACCARDACT, TO THE RUT THREEST AS RECORDED IN RUT 200K I, PASE AI, PASEC RECORDS OF ISSUE STORE COUNTY, FORTIA, 1940 LANDS SKYCHTE, LYNG AND SEDIE HERBORNED COUNTY, FLORICA ISSUE STORE COUNTY, FORTIA, 1940 LANDS SKYCHTE, LYNG AND SEDIE HERBORNED COUNTY, FLORICA MARTINE COMPATA ACOMPA SAMELANDE BITUMELLAND AND MORROU AU STELLUNGO AN RECEDON I PAGE AL PARLE RECIDENS ON MARTINE COMPATA ACOMPA SAMELANDE BITUMELLAND AND MORROU AU STELLUNGO AN RECEDON I PAGE AL PARLE RECIDENS ON MARTINE COMPATA ACOMPA SAMELANDE BITUMELLAND AND MORROU PARAMETER ACOMPA ANTALAS OF MARION (A UNION) HASTERIANS, ACCUMENTS TO THE PLAY THE REQUEST RECIPIOND IN THAT INDOES, I PHILE AL MISSUS RECORDS OF HANNACHEE COUNTY, TLOMON, SANTLANDS STUMBE, KYNKS AND RESING HE RECORDED TO THE PLAY THOMPON. NATICA SE ROTH LA ROTH LA ROTHOUS STUTES, LANGE TO THE PLAT THORSON AS SECURIOUS ON PLAN BOOKS 1, PAGE 41 MIRLUS RECORDS OF MANUSCRIPTION AND ROTHOUS STUTES, LANGE AND RECORDS OF MANUSCRIPTION AND ROTHOUS STUTES, LANGE AND RECORDS OF STUTES, LANGE PARTIX DI OT 1. RECEX H, IDDRY LANDRIGAIE, ACCIDING TO THE PART THRISTOP AS REQUIRED IN PLAT BOOK I, PAGE M, PUBLIC RECEKTS OF MANACAGE COUNTY, PLANDEL SAID LANDS SITUATI, LYMO AND SEMBLE M DECHARDO COLONY, PLANDA PMERA 25. RANDO 16, MORTH LANDRINGE, ACCORDING TO THE MAY THESCOP AS RECORDED IN PLAY BOOK 1, PMER AT, MELET RECORDES OF RAND-DIGE COUNTY, JULISON, JANS LANDRESSTORES, L'ANG AND REMIGHE MORTAN-NO COURTY, RECORD, ANTEL IV. 1915 JA 140-35. DAŽDA 14, HORTH LANDEDIKĖ, ACTOROMO TO 150, PAT THERIDO 16, RECONOSEI M PLAT BOTA 1, PAČT 41, PATIC RECONOS OF MAMBELOE COURTY, COMON, SARCIANOS RYTURĘ, TOPICA MO BRITO MIRODYMOTO COURTY, TLORICA. SHOUR PROJECT NEWSON . DRISSON **ALTA/NSPS LAND TITLE SURVEY** X KEITH
301 EAST ATLANTIC BOILEVARD
POMPANO SEACH FLORIDA 35653-8643
(854) 788-360 FAX (834) 783-5506
(854) 1889-(874) 188-0506 17-59 SCHE 44 FIELD BOOK BLOCK 14 NORTH LAGDERDALE PLAT BOOK 1, PAGE 48, BLOCK CHY OF FORT LAUGEDDALE. BROWNING PAGE abt

CAM # 20-0011 Exhibit 2 Page 3 of 32

CAM # 20-0011 Exhibit 2 Page 4 of 32

CAM # 20-0011 Exhibit 2 Page 5 of 32


> CAM 21-0852 Exhibit 5 Page 18 of 45

emission as 2000 9 व्यवस्था का अंद्र का अंद्र CAM # 20-0011 Exhibit 2 Page 6 of 32 SHEET NUMBER FORT LAUDERDALE FL 33311-8024 ILLUSTRATIVE SITE WEST VILLAGE

> CAM 21-0852 Exhibit 5 Page 19 of 45

KEITH LC-101 FORT LAUDERDALE FL 33311-9024 SHEET 1 of 19535.01 PERSPECTIVE VIEW WEST VILLAGE

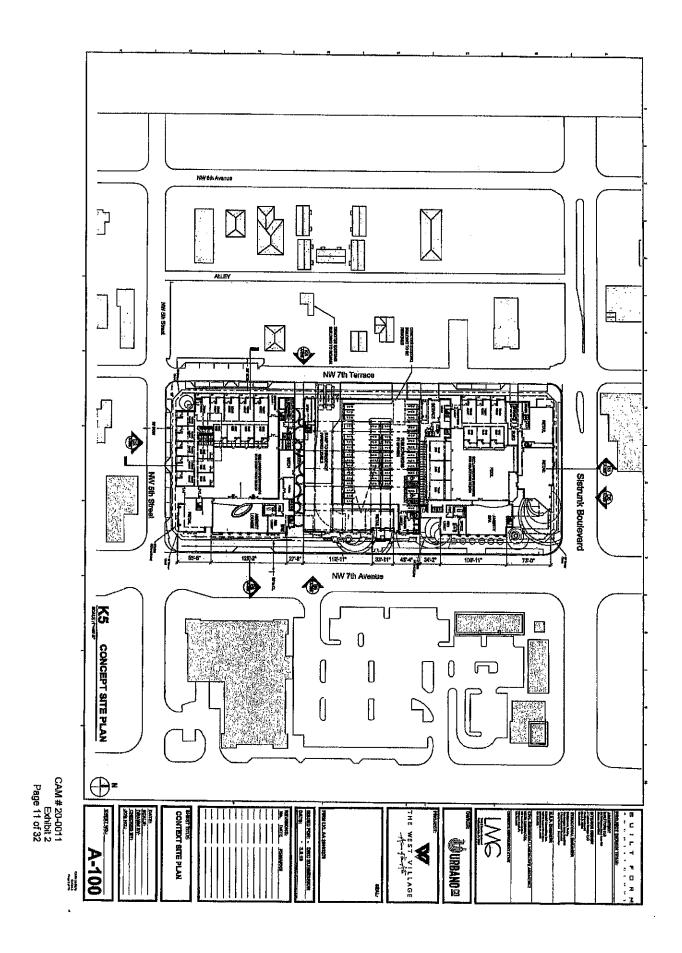
CAM # 20-0011 Exhibit 2 Page 7 of 32

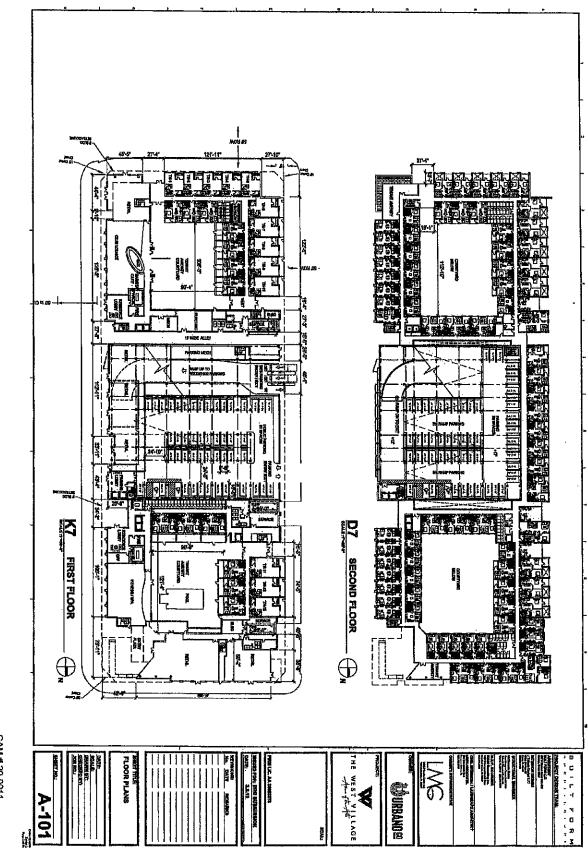


CAM # 20-0011 Exhibit 2 Page 8 of 32 FOTOT FORT LAUDERDALE FL 33311-9024 PERSPECTIVE VIEW WEST VILLAGE

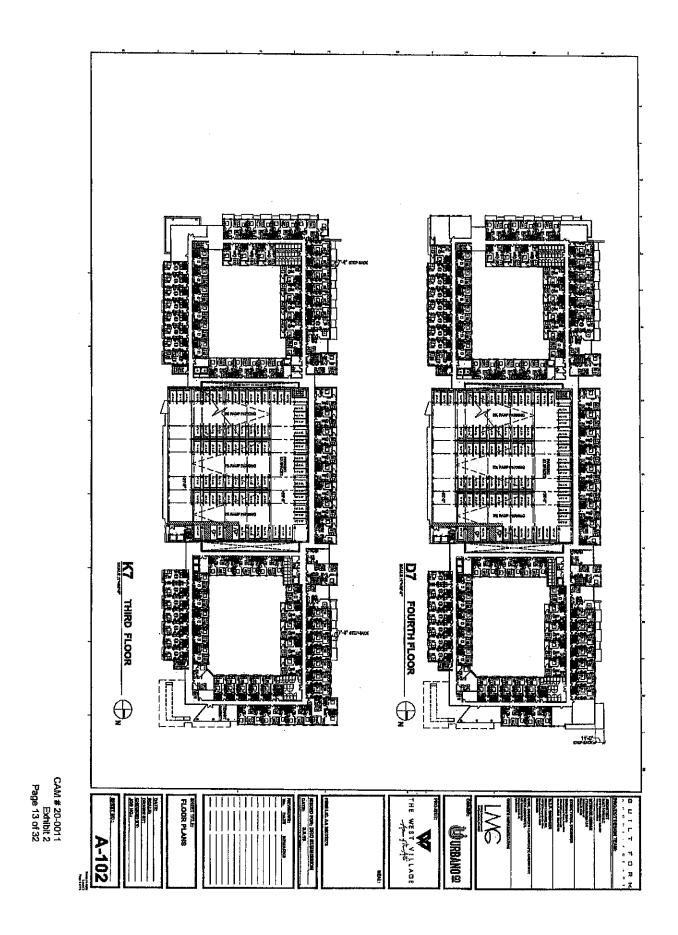
CAM # 20-0011 Exhibit 2 Page 9 of 32

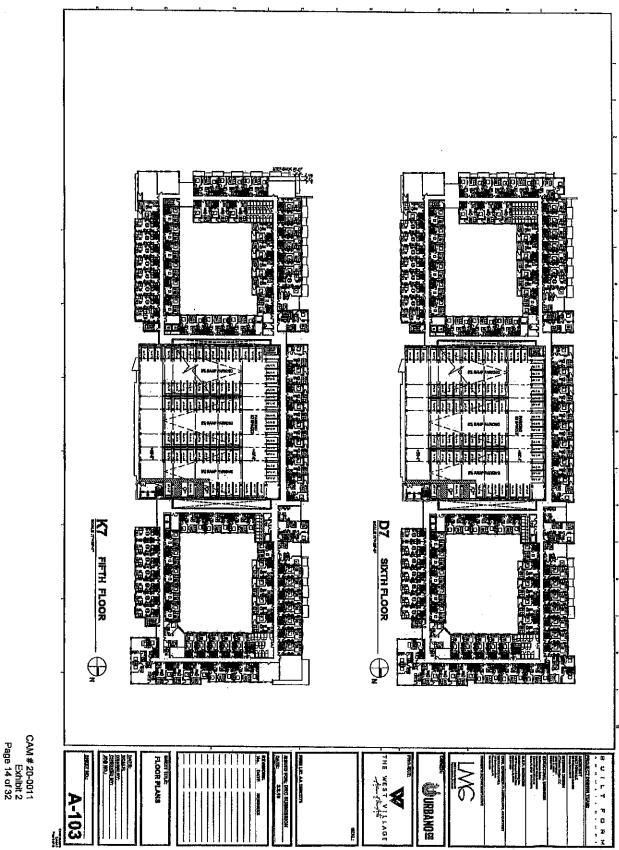
CAM # 20-0011 Exhibit 2 Page 10 of 32





CAM # 20-0011 Exhibit 2 Page 12 of 32





CAM # 20-0011 Exhibit 2 Page 15 of 32

CAM # 20-0011 Exhibit 2 Page 16 of 32


OF SHEET D2 PARKING DECK SCREEN WALL **조** AN HARMAN ◆是第500x STEPGE BAID PRE-FINISHED CEMENT PANELS K6 STUCCO WALL TYPES TOWNHOME FACADE PERSONAL PROPERTY OF THE PERSONAL PROPERTY OF ATURNOTONITA AND BUZNANCES OFFER PROPERTY OF **◆Emga 中北京地区 ◆民語300** ordina 20 OF THE POOR THE WEST VILLAGE ENLARGED FACADE NS S **WURBANO**

CAM # 20-0011 Exhibit 2 Page 17 of 32


(ā) 2 **X3** STREET SECTION
NW STH STREET STREET SECTION (2) P. **(8) (§) 下** E2 BUILDING SECTION

EAST-WEST @ SOUTH COUNTYARD BUILDING SECTION STREET SECTION
SISTRIPHIC RO.W. STREET SECTION 100 miles THE WEST VILLAGE IMO S BUILDING SECTIONS **URBANO** A-300


CAM # 20-0011 Exhibit 2 Page 18 of 32



CAM # 20-0011 Exhibit 2 Page 19 of 32



CAM # 20-0011 Exhibit 2 Page 20 of 32



CAM # 20-0011 Exhibit 2 Page 21 of 32

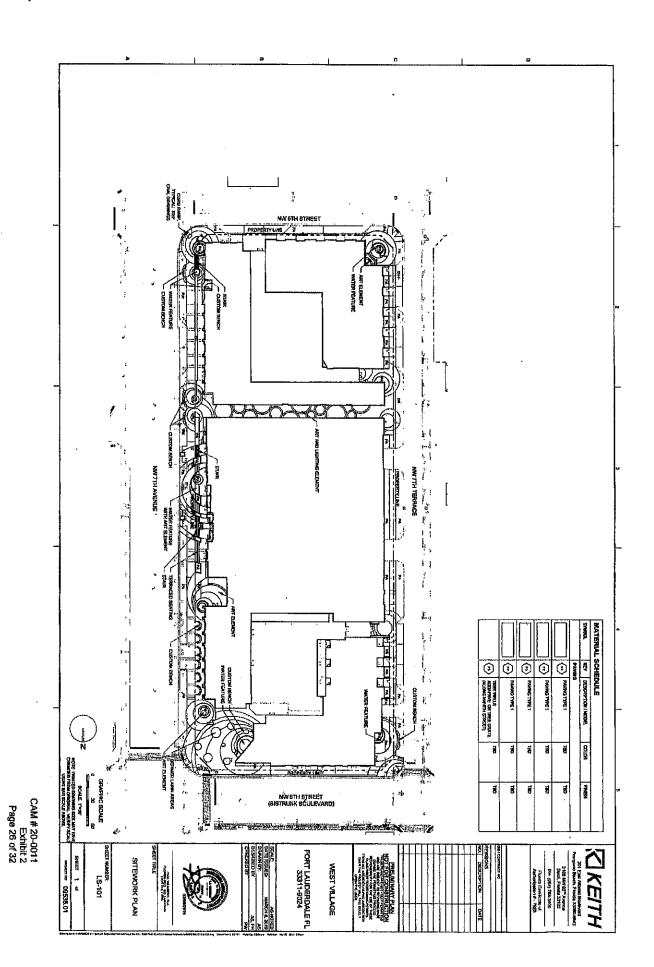
CAM # 20-0011 Exhibit 2 Page 22 of 32

CAM # 20-0011 Exhibit 2 Page 23 of 32

CAM # 20-0011 Exhibit 2 Page 24 of 32

TBBRT3 HT3 WN NW 7TH AVENUE **正在公司** SHEET NUMBER LD-101 FORT LAUDERDALE FL 33311-9024 **KEITH** SHEET 1 of TREE DISPOSITION WEST VILLAGE

CAM # 20-0011 Exhibit 2 Page 25 of 32



CAM 21-0852 Exhibit 5 Page 39 of 45

4. NW STH STREET ST LINTE NW 77H AVENUE CONT. N. SMID. PULL \$ \$*** 1 H SHEET NUMBER FORT LAUDERDALE FL 33311-9024 NEITH SHEET 1 d LANDSCAPE PLAN WEST VILLAGE MANUAL SCHOOL AND STATEMENT AND SCHOOL SCHOO 10.56560

CAM # 20-0011 Exhibit 2 Page 27 of 32

CAM # 20-0011 Exhibit 2 Page 28 of 32

PROPERTY OF THE PARKET OF THE PARKET OF SOUTH WHITE STREET. PROPOSED CALL FOOT TYPE SUBJECT OF THE PROPOSED TYPE NW 5th STREET PROPOSED BUILDING F.F.E.=7.0'(NAVD) 10) LEGEND:
PROPOSED
ASPHALT PAVEMENT MONTH ALL STORE BACK AND THE STORE STORE BACK AND THE STORE BACK AND THE STORE BACK AND THE STORE AN PROPOSED BUILDING F.F.E.*7.0'(NAVD) PACE SOLE ALTON
PACE SOLE ALTON
PACE SOLE ALTON
PACE SOLE ALTON
PACE SOLE
PA MATERIA CHE MAKE PROPOSED BUILDING F.F.E.=7.0'(NAVD) Ğ ALKINGS ALKINGS Demokouses NW BIN STREET (BISTRUNK BLVD.) FORT LAUDERDALE FL 33311-9024 NETH \$45ET 1 at PAVEMENT MARKINGS AND SKGNAGE PLAN CM-101 WEST VILLAGE

CAM # 20-0011 Exhibit 2 Page 29 of 32

PROP, EXPLINATION TREE CLUB - EXPRICE PEROS, PEN TO UF - 15" RCP BOLLD F PROT. DEPARAGE IN -RIM, EURA - THE PROP. CR.A.FDOT TYPE PAMP AGR FOOT PAGE 304 A GUTTER FIRST r acceptable for a dear PROP. ESPLITATION TREACH 31 UT-18" RCS PERS, IPPS W 10 UF-18" RCS SQLES PER PROP. DIAMAGE WE ROM. ELEY. * 190 HACP, ORANGAGINAN HAL ELEV, = TREC Call that THE . ENGT. ENGT OF PAVEMENT (.4.) PROP. CATCH MASH.
SEE SETALL 18 CM
SHEET # CPOS.
FRAC SIEW. * 450°
PROP. LEFE. * TED
PROP. EPANMAGE
PROP. EPANMAGE
PROP. EPANMAGE WITH TERROCE THOSE ENTERIOR TRENCH TO UP - 18T REP BOLD FIFE TO UP - 18T REP BOLD FIFE PROP. ORVANAGE HON RUNLELEY, » TOO LEGEND: PARCE ENVERTAGE TREAT OF THE MARK PARCE OF THE PARCE OF T MELT M MELL MACH DESMAKE BUT ADMESTRE PROP. ROUP DRAW (SEE W.E.P. PUWS) 中中中中 PROPOSED
ASPHALT PAVEMENT PROPOSED BUILDING F.F.E. = 7.0" (NAVD) NW 7TH AVENUE (B.C. ROW) Section (1997-1995) Section (1997-1995) Section (1997-1995) Section (1997-1995) CE PANGLEM Antimortify of the PROP. DRAMMAGE AN -PROP. DRAWASSE V. ij F.F.E. = 7.0 DUALDING ROP, DRAINWAGE UM ROM, ELEW, = THO PROF. EXPLITATION TROPOS SELF - 15" RCP SEEL PIPE A NAME - 16 LF - 16" RCP SOLD FAFE NAME - 16" PROF SOLD FAFE PROP. CATCH BASK SHEET & CP-SM SHEET & CP-SM Maria St. April 1999. Anna Catalogue Anna Catalogue Anna Catalogue Terrena are 7 (1) and 10 to the state of the state o PROPLONA PROT TYPE RAMP PER PROT NOEX 204 PROP. CHANNES Ō NW STH STREET (SISTRUNK BLVD.) PRODUCTION CONTROL OF THE PROPERTY OF THE PROP PHOP, DRAWAGE HIS NEITH PROMOTE NO SALES SHEET NUMBER CP-101 FORT LAUDERDALE FL 33311-8024 PAVING, GRADING & DRAINAGE PLAN Son Seet Automic Benderred tream Banch Penide Scillotte 2160 NAV 62rd America front, Franch 2017 22 PM (SSA) 178-2400 Filerta Cambrair of Authentication 8 + 7426 SHEET 1 to Market N 09535.01 WEST VILLAGE

CAM # 20-0011 Exhibit 2 Page 30 of 32

CAM # 20-0011 Exhibit 2 Page 31 of 32

Exhibit A **Project Program**

LAU Typo	RENTABLE	IST FLOOR	AND FLOOR	BRID	411	бТН	en.	# Unds	% / floor	TOTAL,	Terget	Targe
SWX T	ar di land	DEPT STO	Article A	7, 7777	1 17		Sir	P 3		RSF	[.	1
SI	.487		14	15	15	15	15	74	16.26%	36,038	· · · · · · · · · · · · · · · · · · ·	United
82	496	• .	1		 "		 "	1	0.22%	496		
83	536			ĺ		1	1	5	1,10%	2,680	l	╁
84	549		1	1	1.		1	5	1.10%	2,745		╆┈
85	:570	·	11					1	0,22%	570		_
ubtotal A - 8	TUDIOS - I B.	KTH						- 100 A	18.90%	W SW	0.00%	
- A1	454		13	13	13	13		65	14 700/			
A2	481		8	10	18	18	13	80	14,29%	29,510	·	-
A3	485				1	1 10	1	3	0.66%	38,480		
A4	561	10	11	18	19 .	22	22	102	22,42%	1,455 57,222	· · · · · · · · · · · · · · · · · · ·	├
A5.	626				i i	i	. 0	2	0:44%	1,252		╄——
A5	697		1		i	1	0	- 3	0.66%	2,091		┝
Α7	700		1	1	0 .	0	0	2	0.44%	1,400		
AA .	758			1	1	i	 	4	0.88%	3,032		ļ
A9	814				0	1	i	2	0.44%	1,628	<u> </u>	
A10	819		1		-	· · ·		ī	0.22%	919		
All	837		2	2	2	2	2	10	2,20%	8,370		
A12	84			1	1	1		4	0.88%	3,364		
A13	866			1	<u> </u>	i		4	0.88%	3,464		
									0.0070	3,404		
I- V INCORE	BED - 1 BAT					<u> </u>		282	6(48%		40.00 %	2.402
级安全	4		8 N A 1933	(新聞) (1955)	S. N. 3. 3. 4.	2. 14. 28.	in the second	12.12	建编书	18 28 38 37		
BL	TI4	5.7550c 9740	(i) Ng 24 (i)	3	8	170 	5 6 7 7	22	2 4.4%	17,028	·····	-
B2.	791	1 1	- 6 5 3 (1)	6	1	7 56 N	6	10	6.59%	23,730		
3 B3		2.5.1.3 (四)	5 M - 1	4.5	8	7 41.77	1500 33	5 19	1.10%	4,100	······································	
14	576 # ·	The state of		13.1	章 的激音 第	3. 11. 63	A ALMAN S	3.	0.66%	2,628		
BS?	977			1. 1.	Sec. 16 18 18	0	o Salino	2	0.44%	1,954		
. 56	1011		1.00	4.12	0.9	Total R			0,44%	2.022		
97 (7)	1072		3 19 4		1 1	A		12 12 17	0.22%	1,072	`-	
B0	1123		(1) (1)	337 July 1	0	.0	S. M. 42 80	274	0.66%	3 169	-	
R9.	986	27 To 18			3971 SA	120.2 0 1130	1 7 0	(1 1 T	0.2254	086		
B10 .		1045 000	7-11-7		1500 1 000 1500 1500 1500 1500 1500 1500 1500	1.00	100 %	3 42 3 3	0.44%	986 1,762		
tototel B 2	1 5 0 % %	1 m 12 1 mg						1 :			5.00%	17,1744
		<u> </u>									2:00% 16:48	: 23
THE	1282 1363 (687) 1754	05:343-381	250,000,000	91.3.2 June 92.	13 may 1 mg at 1	P. 47.573.17.13.41	\$ 12 May 192 5 5 12000	ALC: VILLE	1234 2544 34 W	AND TRANSPORTED AND		<u> </u>
1112	110	370 623	Salley High		्रमा २ व्याप्त करिया है। इ.स. १९५५ - १ वर्गीय	Ceronal May	Belle and the later	0.3	1.6144	3		
TIS .	1687	en e	100		12 22 32 11	12 2 2 2 1 1 1 1 1 1 1 1 1 1 1 1 1 1 1	Life Village Lind	Contraction of	0.27%	1,36	,	
1014	754	Z: 10 - 10 - 10 - 10 - 10 - 10 - 10 - 10	72 10 2 10 2 7	4. % / 317 The	2 10 3	1	62,5(A.4.31(45)) A127 2467 224	Spirate A	244.7	2. 44.716,470		
"你看你	(4)' (8) XVIII	PROPERTY WE	10.874	1 1 1 1 1 1 1 1 1 1 1 1 1 1 1 1 1 1 1	7. (1. 1. 1. 1. 1. 1. 1. 1. 1. 1. 1. 1. 1. 1	1 1 1 1 1 1 1 1 1 1 1 1 1 1 1 1 1 1 1	हिन्द्राप्तिक स्टब्स्ट्रिक्ट्रिक्ट्रिक्ट्रिक्ट्रिक्ट्रिक्ट्रिक्ट्रिक्ट्रिक्ट्रिक्ट्रिक्ट्रिक्ट्रिक्ट्रिक्ट्रिक्ट	S. 1		4 . A. (A)		
000	SAT WAR	32 C 4. 6 75	20028 Act	A REPORT OF THE	5 - 1 1 245 - 266	1991 1154 2 144 G	200 100 100 100	3. 3. 1	The state of	. () () () () () () () ()		
	34.2.4		2 1 2 2 2 2 2 2 2 2 2 2 2 2 2 2 2 2 2 2	3.1775	and a vid	7.43.738.386.3	r. (elik yig)	97:13.WM		CONTRACTOR AND	 	-
						<u> </u>						
Motel C 21	OWN HOME	MA FIRE	ŞESTA			V . 24. Find		. 10	3.52%	- ರಾಜ್ಯಲ್ಪಕ್ಷ	55.00%	250
								0	0.90%	0		
						· · · · · · · · · · · · · · · · · · ·						
btotalE 2E	ED + DEN -2	BATHS						1. 0 1.	0.00%	77.37	9.00%	0
								<u> </u>		L		<u> </u>

CAM # 20-0011 Exhibit 2 Page 32 of 32