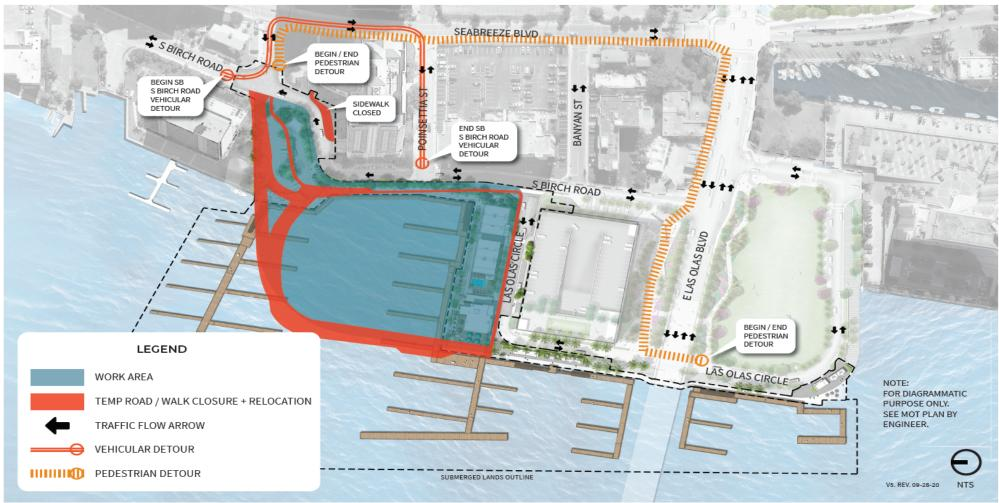
LAS OLAS MARINA | DETOUR PLAN DIAGRAM - PHASE 1A



Las Olas Marina - Conceptual MOT Schedule

3/29/2021

CAM#21-0003

Exhibit 3 Page 1 of 10

-			20	21					2022												2022						
	July	August	September	October	November	December	January	February	March	April	May	June	July	August	September	October	November	December	January	February	March	April	May	June			
Phase 1A																											
Phase 1B																											
Phase 1C																											
Phase 1D																											
Phase 2																											

Legend


= Estimated Minimum MOT Duration = Estimated Maximum MOT Duration

NOTE:

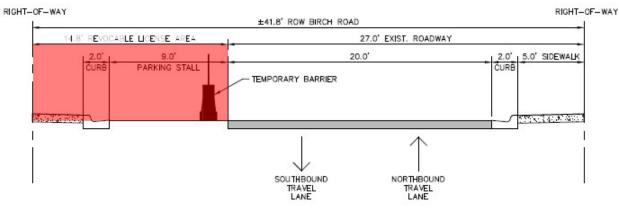
- MOT Phasing is conceptual and subject to field conditions.

- Project commencement and durations assume all enabling permits are issued by all governmental agencies.

DETOUR PLAN - PHASE 1A (6 MONTHS)



South Birch Road - Adjacent to Jackson Towers Condominium (Looking North)



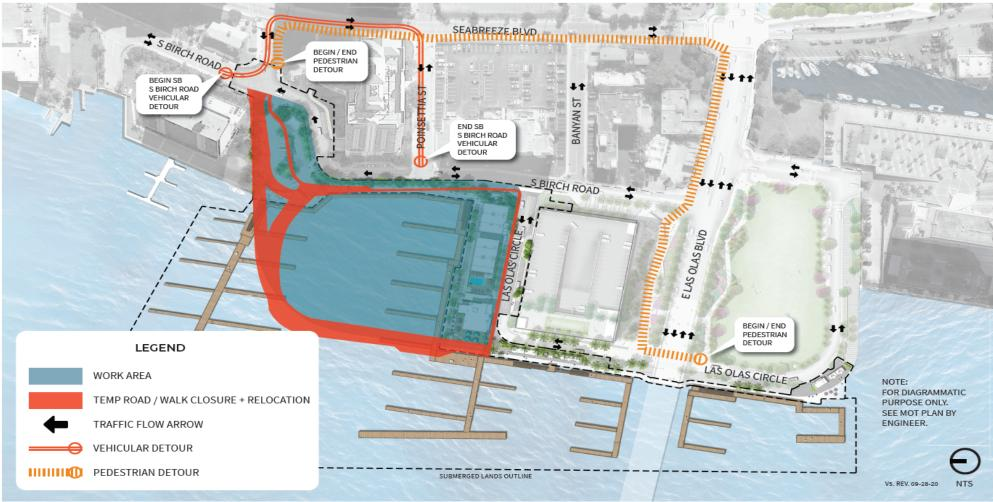
South Birch Road (Looking North)

CAM#21-0003

Exhibit 3 Page 2 of 10

TYPICAL SECTIONS - PHASE 1A (6 MONTHS)

LAS OLAS MARINA | DETOUR PLAN DIAGRAM - PHASE 1B



Las Olas Marina - Conceptual MOT Schedule

3/29/2021

CAM#21-0003

Exhibit 3 Page 3 of 10

-			20	21								20	22					2022							
	July	August	September	October	November	December	January	February	March	April	May	June	July	August	September	October	November	December	January	February	March	April	May	June	
Phase 1A																									
Phase 1B																									
Phase 1C																									
Phase 1D																									
Phase 2																									

Legend


Estimated Minimum MOT Duration Estimated Maximum MOT Duration

NOTE:

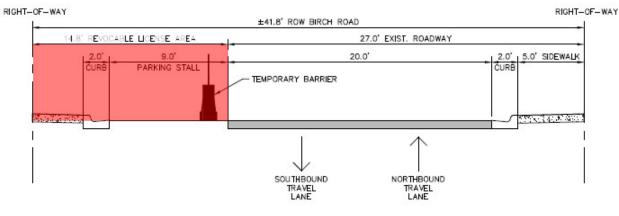
- MOT Phasing is conceptual and subject to field conditions.

- Project commencement and durations assume all enabling permits are issued by all governmental agencies.

DETOUR PLAN - PHASE 1B (6 MONTHS)



South Birch Road - Adjacent to Jackson Towers Condominium (Looking North)

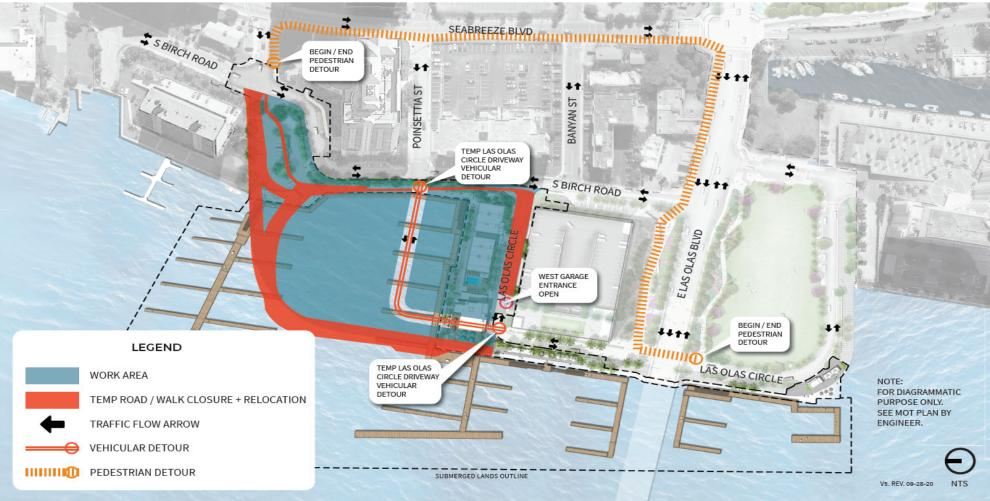


South Birch Road (Looking North)

CAM#21-0003 TYPICAL SECTIONS - PHASE 1B (6 MONTHS)

Exhibit 3 Page 4 of 10

LAS OLAS MARINA | DETOUR PLAN DIAGRAM - PHASE 1C



Las Olas Marina - Conceptual MOT Schedule

3/29/2021

CAM#21-0003

Exhibit 3 Page 5 of 10

-			20	21								20	22		2022									
	July	August	September	October	November	r December	January	February	March	April	May	June	July	August	September	October	November	December	January	February	March	April	May	June
Phase 1A																								
Phase 1B																								
Phase 1C																								
Phase 1D																								
Phase 2																								

Legend

=

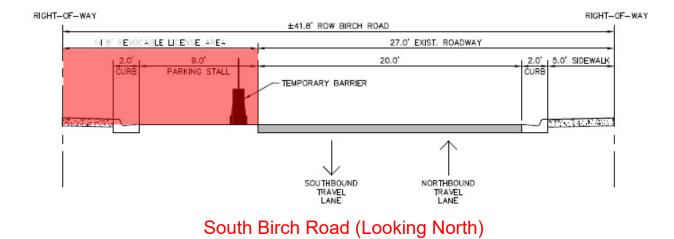
Estimated Minimum MOT Duration Estimated Maximum MOT Duration

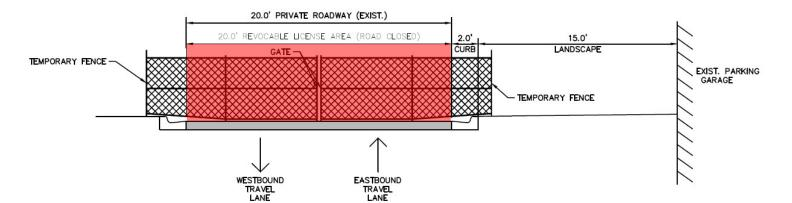
NOTE:

- MOT Phasing is conceptual and subject to field conditions.

- Project commencement and durations assume all enabling permits are issued by all governmental agencies.

DETOUR PLAN - PHASE 1C (6 MONTHS)



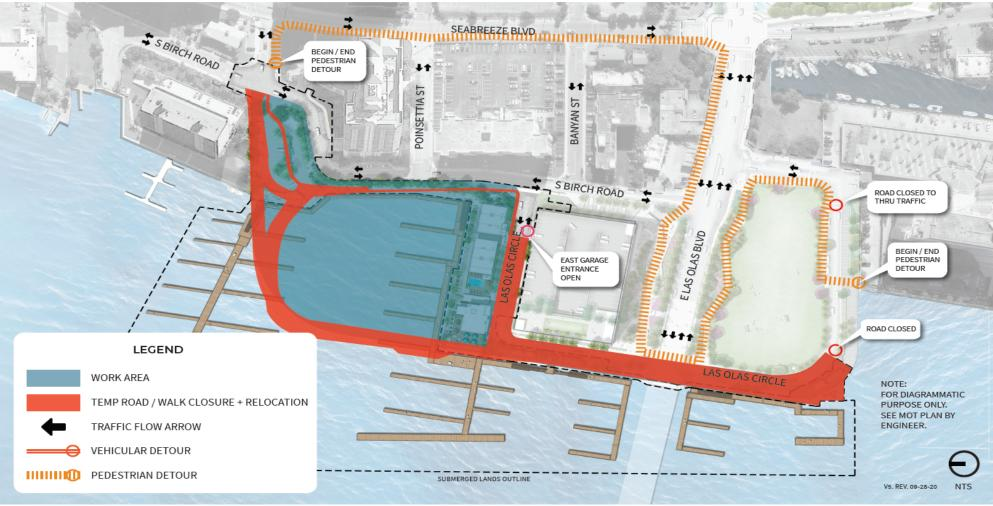


East Las Olas Circle - Private Road (Looking East)

TYPICAL SECTIONS - PHASE 1C (6 MONTHS) °

CAM#21-0003 Exhibit 3 Page 6 of 10

LAS OLAS MARINA | DETOUR PLAN DIAGRAM - PHASE 1D



Las Olas Marina - Conceptual MOT Schedule

3/29/2021

CAM#21-0003

Exhibit 3 Page 7 of 10

-			20									20	22			2022								
	July	August	September	October	November	December	January	February	March	April	May	June	July	August	September	October	November	December	January	February	March	April	May	June
Phase 1A																								
Phase 1B																								
Phase 1C																								
Phase 1D																								
Phase 2																								

Legend:

= Estimated Minimum MOT Duration = Estimated Maximum MOT Duration

NOTE:

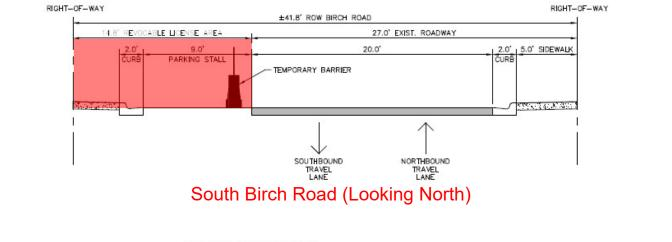
- MOT Phasing is conceptual and subject to field conditions.

- Project commencement and durations assume all enabling permits are issued by all governmental agencies.

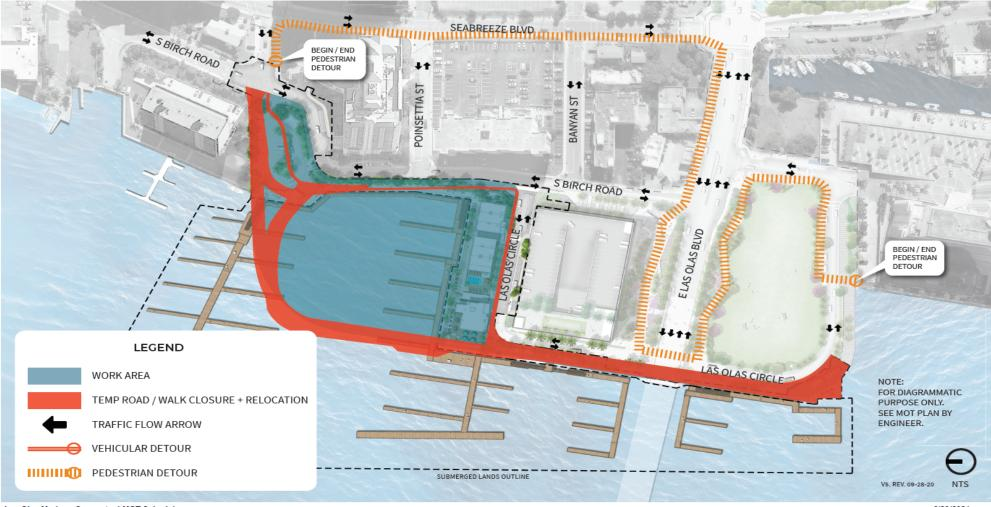
DETOUR PLAN - PHASE 1D (5 MONTHS)

TYPICAL SECTIONS - PHASE 1D (5 MONTHS)

20.0' PRIVATE ROADWAY (EXIST.) 20.0' REVOCABLE LICENSE AREA (ROAD CLOSED 2.0' 15.0' CURB LANDSCAPE GATE -TEMPORARY FENCE EXIST. PARKING GARAGE TEMPORARY FENCE WESTBOUND EASTBOUND TRAVEL TRAVEL East Las Olas Circle - Private Road (Looking East) 20.0' PRIVATE ROADWAY (EXIST.) 20.0" REVOCABLE LICENSE AREA (ROAD CLOSED 14.0' SIDEWALK 10.0' SIDEWALK 4.0' 2.0' 2.0' CURB CURB ANDSCAPE GATE EXIST. PARKING GARAGE TEMPORARY FENCE TEMPORARY BARRIER SOUTHBOUND NORTHBOUND TRAVEL TRAVEL LANE East Las Olas Circle - Private Road (Looking North)



LAS OLAS MARINA | DETOUR PLAN DIAGRAM - PHASE 2



Las Olas Marina - Conceptual MOT Schedule

3/29/2021

CAM#21-0003

Exhibit 3 Page 9 of 10

-			20						2022												2022						
	July	August	September	October	November	December	January	February	March	April	May	June	July	August	September	October	November	December	January	February	March	April	May	June			
Phase 1A																											
Phase 1B																											
Phase 1C																											
Phase 1C Phase 1D Phase 2																											
Phase 2																											

Legend

= E

Estimated Minimum MOT Duration Estimated Maximum MOT Duration

NOTE:

- MOT Phasing is conceptual and subject to field conditions.

- Project commencement and durations assume all enabling permits are issued by all governmental agencies.

DETOUR PLAN - PHASE 2 (18 MONTHS)

