M.D.O.K.

LEGAL DESCRIPTION


A portion of N.E. 8^{th} Street(Platted as Avenue "C") 40' Right-of-Way as dedicated by PROGRESSO according to the plat thereof as recorded in Plat Book 2 at Page 18 of the Public Records of Dade County, Florida, described as follows:

BEGINNING at the Southwest corner of Block 257 of said plat run-South 02°34'17" West, 46.00 feet to an intersection with the southerly Right-of-Way line of said N.E. 8^{th} Street;

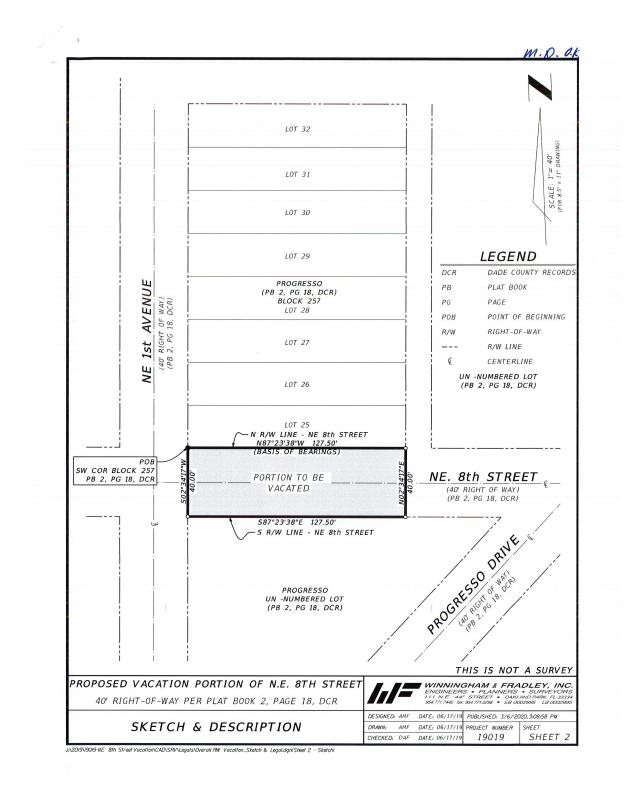
thence run South 87°23'38" East along the southerly Right-of-Way line of said N.E. 8th Street, 127.50 feet; thence run North 02°34'17" East, 40.00 feet to an intersection with the northerly Right-of-Way line of said N.E. 8th Street;

thence run North 87°23'38" West (basis of bearings on an assumed meridian) along the northerly Right-of-Way line of said N.E. 8th Street, 127.50 feet to the POINT OF BEGINNING.

Said lands situate, lying and being in the City of Fort Lauderdale, Broward County, Florida.



J:\2019\9019-NE 8th Street Vacation\CAD\SRV\Legals\Overall RW Vacation_Sketch & Legal.dgn(Sheet I - Legal)



LEGAL DESCRIPTION

A portion of N.E. 8^{in} Street(Platted as Avenue "C") 40^{i} Right-of-Way as dedicated by PROGRESSO according to the plat thereof as recorded in Plat Book 2 at Page 18 of the Public Records of Dade County, Florida, described as follows:

BEGINNING at the Southwest corner of Block 257 of said plat run South $02^{\circ}34'17''$ West, 46.00 feet to an intersection with the southerly Right-of-Way line of said N.E. 8th Street;

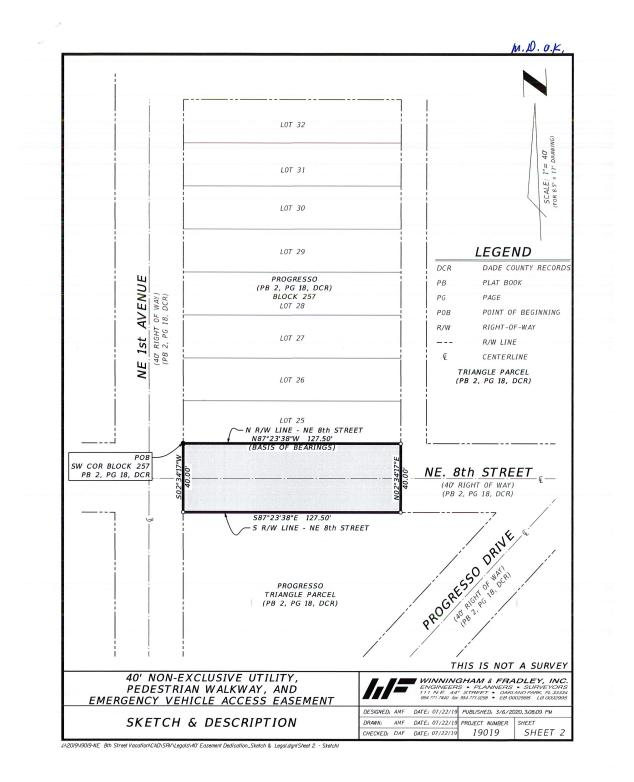
thence run South 87°23'38" East along the southerly Right-of-Way line of said N.E. 8th Street, 127.50 feet; thence run North 02°34'17" East, 40.00 feet to an intersection with the northerly Right-of-Way line of said N.E. 8th Street;

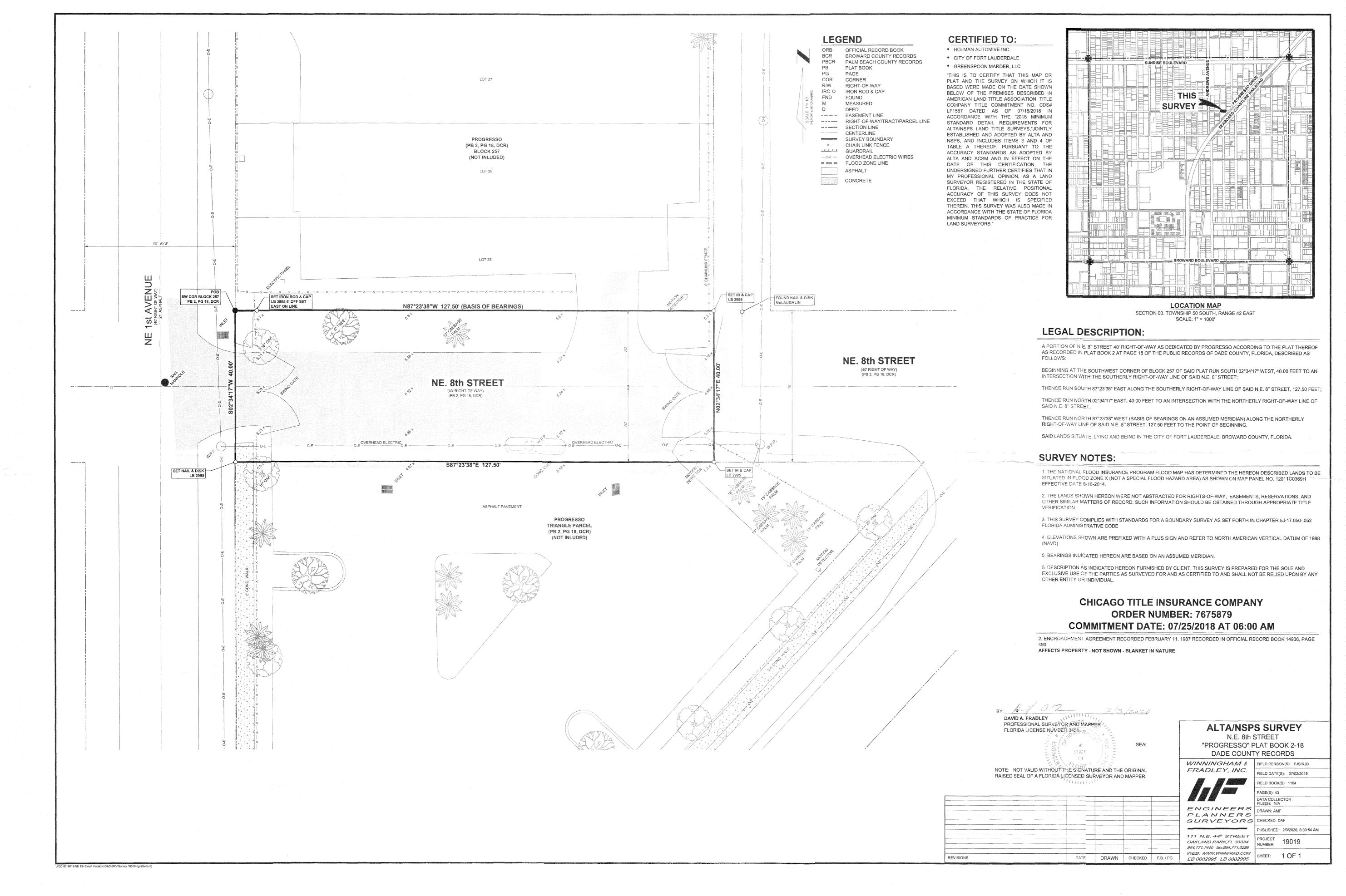
thence run North 87°23'38" West (basis of bearings on an assumed meridian) along the northerly Right-of-Way line of said N.E. 8th Street, 127.50 feet to the POINT OF BEGINNING.

Said lands situate, lying and being in the City of Fort Lauderdale, Broward County, Florida.



J:\2019\/9019-NE 8th Street Vacation\CAD\SRV\Legals\40' Easement Dedication_Sketch & Legal.dgn(Sheet I - Legal)

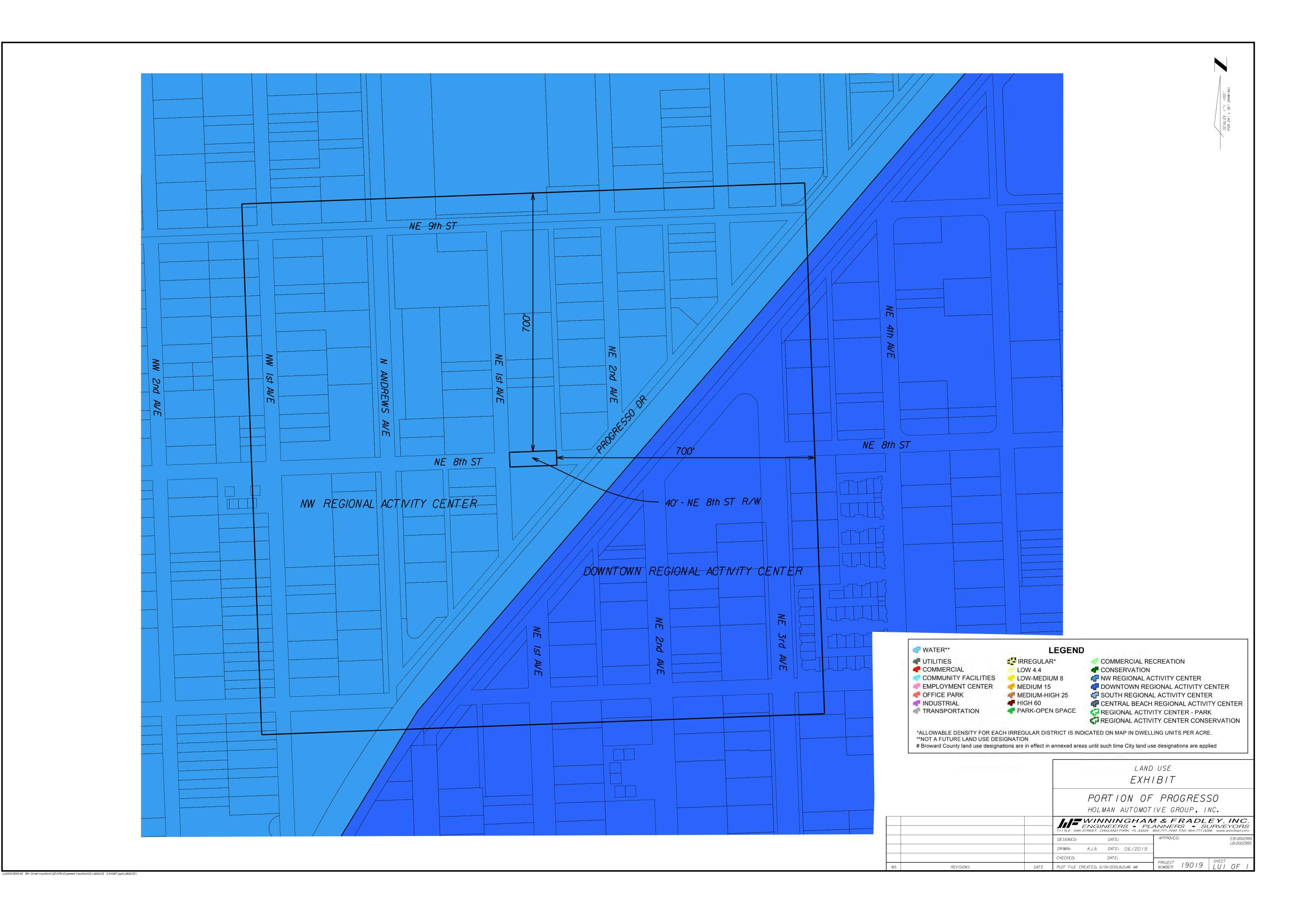




CAM # 21-0373 Exhibit 1 Page 5 of 12

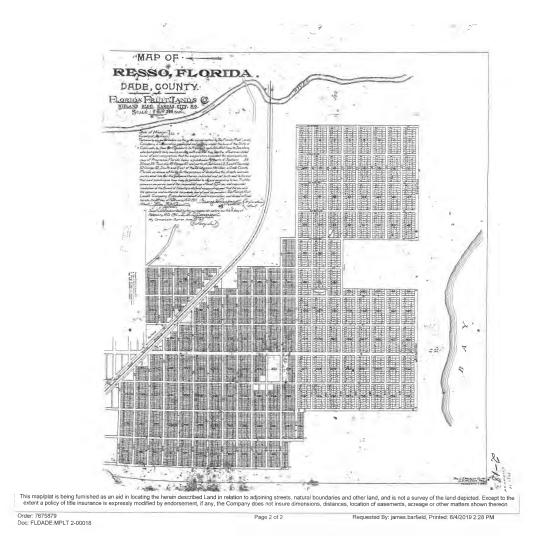


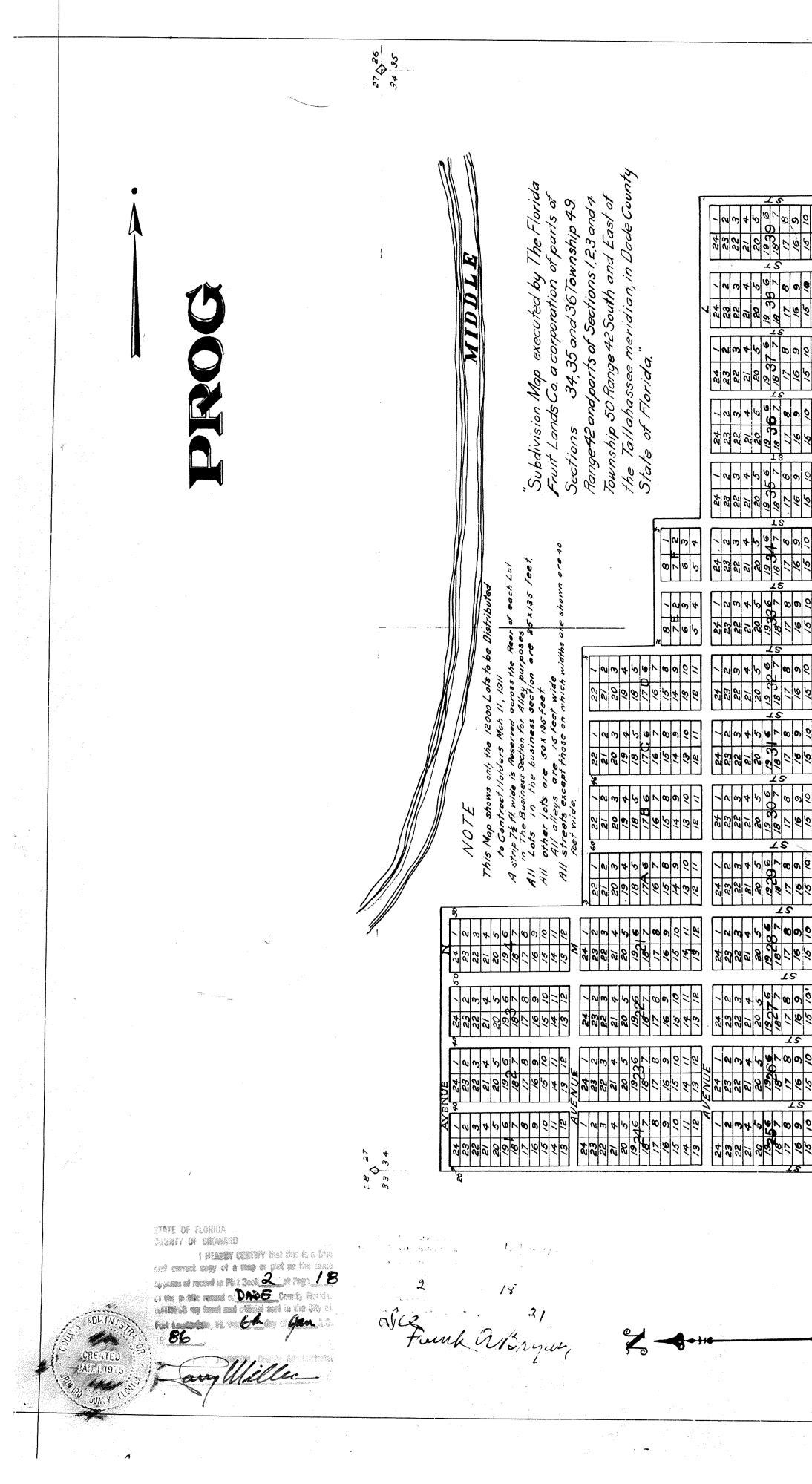
						RIAL IBIT			
							GRES. ROUP, 1		
				NEER: DAKLAND PAI		1 & F ANNER 954-771-7440	RADL 25 • SU FAX: 954-771-02	EY , 1 URVE 198 NUNN.NI	
		DESIGNED: DRAWN: CHECKED:	KJA	DATE: DATE: DATE:	06/2019	APPROVED:			EB-0002995 LB-0002995
REVISIONS	DATE	PLOT FILE	CREATED: 6		3:05 PM	PROJECT NUMBER	19019	sheet A I	OF I





		SCALE: 1"= 100' FOR 24" x 36" DRAWING
ZONING EAST M NORTH PLANNE URBAN RESIDEI	EXH PORTION OF HOLMAN AUTOMOT	MEDIUM HIGH DENSITY MEDIUM HIGH DENSITY ING IBIT PROGRESSO IVE GROUP, INC. MS FRADLEY, INC. APPROVED: PROJECT 19019 SHEET ZI OF 1





		Sie ales 13-2	DADE 2-18	TRANS (25)
				w.
$\frac{2}{2} \frac{1}{2} \frac{1}$				
$\frac{-uw4}{2s}$				
$\frac{1}{\sqrt{2}}$				
$-\frac{1}{\sqrt{2}}$				
$-\frac{\sqrt{\omega}}{12}$				
$\frac{1}{2}$		Contraction and the second of		
10= - nm4 m/ w 0 0 2 2 0 - nm4 m/ w - 2 2 0 0 0 2 2 0 - nm 4 m/ w - 2 2 2 0 0 0 2 2 0 - nm 4 m/ w - 2 2 2 0 0 0 2 2 0 0 - 2 2 0 0 0 0 2 2 0 0 0 0				
$\frac{1}{2} = \frac{1}{2} = \frac{1}$				
$\frac{4}{2}$				
22 22 22 22 22 22 22 22 22 22				
$\frac{2}{2} = \frac{2}{2} = \frac{2}$				
2/20 4 mail 200 00 2 m 2 m 2 m 2 m 2 m 2 m 2 m 2 m				
	state of Florida } ss			× ×
	This instrument was filed for record this 18th day of February 1911 and duly recorded on the 18 day of February 1911 in Book 2 of Plats on page 18. RECORD VERIFIED			
E++ 5-	7.J. Merritt Clerk Circuit Court			
				<u>y</u> r <u></u>



NE 8^{th} Street Right of Way, Looking East



NE 8th Street Right of Way, Looking West



Property located north of NE 8th Street Right of Way



Property located south of NE 8th Street Right of Way