### SUSTAINABLE DEVELOPMENT – URBAN DESIGN & PLANNING

### **CITY COMMISSION (CC) - GENERAL APPLICATION**

**Rev:** 1 | **Revision Date:** 2/24/2017 | **Print Date:** 2/24/2017 **I.D. Number:** PREID - AR

#### CITY COMMISSION (CC) General Application

Cover:	Deadline, Notes, and Fees
Page 1:	Applicant Information Sheet, Required Documentation & Mail Notice Requirements
<b>D</b>	

Page 2: Sign Notification Requirements & Affidavit

**DEADLINE**: City Commission submittal deadlines are set by the City Clerk and vary by type of application. Contact project planner to determine deadline prior to submittal of complete application.

FEES: All applications for development permits are established by the City Commission, as set forth by resolution and amended from time to time. In addition to the application fee, any additional costs incurred by the City including review by a consultant on behalf of the City, or special advertising costs shall be paid by the applicant. Any additional costs, which are unknown at the time of application, but are later incurred by the City, shall be paid by the applicant prior to the issuance of a development permit.

Innovative Development (ID)	\$ 6 2,640.00
Site Plan Level IV	\$ <b>950.00</b>
Site Plan Level II in DRAC/SRAC-SA (Downtown Regional Activity Center / South Regional	5 1,920.00 ctivity Center-South Andrews)
Plat / Plat Note Amendment	\$ 540.00 (includes \$90 Final-DRC Fee)
Easement Vacation	\$ 560.00 (includes \$90 Final-DRC Fee)
ROW Vacation	\$ <b>830.00</b> (includes \$100 Final-DRC Fee)
(In addition to above site plan fee)	\$ 910.00 (includes \$110 Final-DRC Fee)
Appeal and/or DeNovo Hearing	\$ 5 1,180.00
Site Plan Deferral	\$ 6 490.00
City Commission Request for Review	\$ 800.00
City Commission General Review	\$ 

\*The above fee is calculated at a rate of \$89.00 per hour. Generally thes applications take no more than 3 hours total to review (\$267.00), however any additional time required by staff will be charged prior to the City Commission meeting.

Page 1 of 1

Approval by: Ella Parker, Urban Design & Planning Manager Uncontrolled in hard copy unless otherwise marked



Updated: 3/20/2015

CAM# 19-1183 Exhibit 1 Page 1 of 18

### Page 1: City Commission Submittal Requirements

**INSTRUCTIONS:** The following information is requested pursuant to the City's Unified Land Development Regulations (ULDR). The application must be filled out accurately and completely. Please print or type and answer all questions. Indicate N/A if does not apply.

NOTE: To be filled out by Department				
Case Number				
Date of complete submittal				
NOTE: To be filled out by Applicant				
Property Owner's Name	FV Development, LLC			
Applicant / Agent's Name				
Development / Project Name				
Development / Project Address	Existing: New:			
Current Land Use Designation				
Proposed Land Use Designation				
Current Zoning Designation				
Proposed Zoning Designation				
GdYWJZJWFYeiYgh				

#### The following number of Plans:

- □ One (1) original signed-off set, signed and sealed at 24" x 36"
- **T**wo (2) copy sets at 11" x 17"
- □ One (1) electronic version\* of complete application and plans in PDF format to include only the following:
  - Cover page
  - Survey
  - Gite plan with data table
  - Ground floor plan
  - Parking garage plan
  - □ Typical floor plan for multi-level structure
  - Roof plan
  - Building elevations
  - Landscape plan
  - Project renderings i.e. context plan, street-level perspectives, oblique perspectives, shadow study, etc.
  - □ Important details i.e. wall, fence, lighting, etc.

\*All electronic files provided should include the name followed by case number "Cover Page Case no.pdf"

### **MAIL NOTIFICATION**

Mail notice is required for City Commission hearing of a Rezoning of Less than Ten Acres and of an Appeal of ROW Vacation. Notice shall be in the form provided by the Department and mailed on the date the application is accepted by the Department. The names and addresses of homeowner associations shall be those on file with the City Clerk. Rezoning of Less Than Ten Acres hearing notice must be mailed within 30 days of the hearing and Appeal of ROW Vacation hearing notice within 10 days of hearing.

- <u>REQUIREMENT</u>: Mail notice of development proposal shall be provided to real property owners within 300 feet of applicant's property, as listed in the most recent ad valorem tax records of Broward County.
- <u>TAX MAP</u>: Applicant shall provide a tax map of all property within the required notification radius, with each property clearly shown and delineated. Each property within the notice area must be numbered (by Folio ID) on the map to cross-reference with property owners notice list.
- <u>PROPERTY OWNERS NOTICE LIST</u>: Applicant shall provide a property owners notice list with the names, property control
  numbers (Folio ID) and complete addresses for all property owners within the required notification radius. The list shall also
  include all homeowners associations, condominium associations, municipalities and counties noticed, as indicated on the tax
  roll.
- ENVELOPES: The applicant shall provide business size (#10) envelopes with first class postage attached (stamps only, metered mail will not be accepted). Envelopes must be addressed to all property owners within the required notification radius, and mailing addresses must be typed or labeled; no handwritten addresses will be accepted. Indicate the following as the return address on all envelopes: City of Fort Lauderdale, Urban Design & Planning, 700 NW 19<sup>th</sup> Avenue, Fort Lauderdale, FL 33311.
- DISTRIBUTION: The City of Fort Lauderdale, Urban Design & Planning Division will mail all notices prior to the public hearing meeting date, as outlined in Section 47-27.

Updated: 3/20/2015

CC\_GeneralApp

Prepared by: Andrew J. Schein, Esq.

Applicant: FV Development, LLC

Project Name: Village View

Request: Vacation of Access and Utility Easement Pursuant to ORB 30503 Page 0560 and ORB 26690, Page 0282 of the public records of Broward County, and the retained easement pursuant to City Ordinance No. C-97-15

### July 17, 2019

### I. <u>General Description of Request.</u>

FV Development, LLC ("Applicant") is the owner of the property generally located at 640 North Andrews Avenue (the "Property"). A portion of the alley that previously bisected the Property was vacated pursuant to Ordinance No. C-97-15, recorded in Official Records Book 26690, Page 0282 of the public records of Broward County, Florida ("Vacation Ordinance"). Section 6 of the Vacation Ordinance required that an Engineer's Certificate, stating that all conditions of the Vacation Ordinance have been met, be recorded in the public records of Broward County. This Engineer's Certificate was recorded on May 16, 2000 in Official Records Book 30503, Page 0560 in the public records of Broward County and is included with this submission. The Vacation Ordinance retained a utility easement over the alley.

Although the Vacation Ordinance did not require the subsequent granting of utility/access easements over the vacated alley, the previous owner nevertheless granted two (2) easements over the vacated alley. Applicant is proposing to vacate the portion of the easement area that is included on the site of the Project. A sketch and legal description of the area to be vacated is included with this submission ("Easement Vacation Area").

The previous owner granted an easement for utilities/pedestrian and vehicular access over the Easement Vacation Area pursuant to the easement deed recorded in Official Records Book 28950, Page 1612 of the public records of Broward County. The previous owner granted another vehicular and pedestrian access easement over the Easement Vacation Area pursuant to the easement deed recorded in Official Records Book 30180, Page 1135 of the public records of Broward County. Applicant is proposing to vacate a portion of both of these easements, which are located on the same area of land. Applicant is also proposing to vacate the retained utility easement included in the Vacation Ordinance.

### II. <u>ULDR 47-24.7.A.4 – Criteria for vacation of easement.</u>

a. The easement is no longer needed for public purposes.

**RESPONSE:** The Project includes the relocation and/or abandonment of all utilities that are within the Easement Area. The Project also includes a mid-block

### crossing from NE 1<sup>st</sup> Avenue to Andrews Avenue. Once the utilities are relocated and the Project is constructed, the Easement Vacation Area will no longer be needed for public purposes. If required as a condition of approval, the Applicant will grant a governmental/emergency ingress/egress easement to the City, and/or a utility easement to any private utility provider for access to the relocated utilities.

b. All utilities located within the easement have been or will be relocated pursuant to a relocation plan; and the owner of the utility facilities has consented to the vacation; or a portion of the easement area is maintained; or an easement in a different location has been provided by the utility facilities by the owner to the satisfaction of the city; or any combination of same.

**RESPONSE:** There is existing sewer infrastructure and overhead power lines within the Easement Vacation Area. The existing sewer infrastructure on the site of the Project will be abandoned. The sewer line on the property to the north of the Project will be re-routed to NE 1<sup>st</sup> Avenue. A manhole will be installed in the easement area of the property to the south of the Project to provide access to the sewer line. If required as a condition of approval, the Applicant will grant a governmental/emergency ingress/egress easement to the City, and/or a utility easement to any private utility provider for access to the relocated utilities.

Applicant has provided letters of no objection from any utility facilities located within the Easement Vacation Area.

Applicant:FV Development, LLCProject:Village ViewLocation:640 N. Andrews AvenueAuthor:Andrew Schein, Esq.

### ADEQUACY REQUIREMENTS NARRATIVE

### Sec. 47-25.2. Adequacy requirements.

**A.** *Applicability.* The adequacy requirements set forth herein shall be used by the city to evaluate the demand created on public services and facilities created by a proposed development permit.

**B.** *Communications network.* Buildings and structures shall not interfere with the city's communication network. Developments shall be modified to accommodate the needs of the city's communication network, to eliminate any interference a development would create or otherwise accommodate the needs of the city's communication network within the development proposal.

# **Response:** N/A, this application is for an easement vacation. Applicant's design of the site plan (Case No. R18010) is a maximum of seven (7) stories in height and will not interfere with the City's communication network.

**C.** *Drainage facilities.* Adequacy of stormwater management facilities shall be evaluated based upon the adopted level of service requiring the retention of the first inch of runoff from the entire site or two and one-half (2 1/2) inches of runoff from the impervious surface whichever is greater.

# **Response:** Application will be made to Broward County Environmental Protection and Growth Management and the Applicant will satisfy all current criteria for surface water requirements and obtain all local and state licenses.

### **D.** Environmentally sensitive lands.

1. In addition to a finding of adequacy, a development shall be reviewed pursuant to applicable federal, state, regional and local environmental regulations. Specifically, an application for development shall be reviewed in accordance with the following Broward County Ordinances which address environmentally sensitive lands and well field protection which ordinances are incorporated herein by reference:

- a. Broward County Ordinance No. 89-6.
- b. Section 5-198(I), Chapter 5, Article IX of the Broward County Code of Ordinances.
- c. Broward County Ordinance No. 84-60.

2. The Developer must demonstrate that impacts of the proposed development to environmentally sensitive lands will be mitigated.

### Response: There are no environmentally sensitive lands on this site.

**E.** *Fire protection.* Fire protection service shall be adequate to protect people and property in the proposed development. Adequate water supply, fire hydrants, fire apparatus and facilities shall be provided in accordance with the Florida Building Code, South Florida Fire Code and other accepted applicable fire and safety standards.

### Response: Watermains and fire hydrants exist adjacent to the site. See sheet C-07 for details.

**F.** *Parks and open space.* No building permit shall be issued until the park impact fee required by Section 47-38A of the ULDR has been paid in full by the applicant.

## Response: Applicant will pay the required park impact fees for the residential units prior to issuance of building permit.

**G.** *Police protection.* Police protection service shall be adequate to protect people and property in the proposed development. The development shall provide improvements which are consistent with Crime Prevention through Environmental Design (CPTED) to minimize the risk to public safety and assure adequate police protection.

# Response: N/A, this application is for an easement vacation. Applicant's design of the site plan (Case No. R18010) incorporates CPTED principles to minimize risk to public safety and assure adequate police protection.

### H. Potable water.

1. Adequate potable water service shall be provided for the needs of the proposed development. The proposed development shall be designed to provide adequate areas and easements which may be needed for the installation and maintenance of potable water systems in accordance with city engineering standards, the Florida Building Code, and applicable health and environmental regulations. The existing water treatment facilities and systems shall have sufficient capacity to provide for the needs of the proposed development and for other developments in the service area which are occupied, available for occupancy, for which building permits are in effect or for which potable water treatment capacity has been reserved. Capital expansion charges for water and sewer facilities shall be paid by the developer in accordance with Resolution 85-265, as it is amended from time to time. Improvements to the potable water service and system shall be made in accordance with city engineering standards and other accepted applicable engineering standards.

### 2. Potable water facilities.

a. If the system is tied into the city treatment facility, the available capacity shall be determined by subtracting committed capacity and present flow from design capacity. If there is available capacity, the city shall determine the impact of the proposed development utilizing Table 3, Water and Wastewater, on file with the department.

b. If there is adequate capacity available in the city treatment plant to serve the proposed development, the city shall reserve the necessary capacity to serve the development.

c. Where the county is the projected service provider, a similar written assurance will be required.

## **Response:** Watermains exist adjacent to the site. Applicant has provided a letter from Public Works with this submission confirming adequate capacity.

### I. Sanitary sewer.

1. If the system is tied into the city treatment facility, the available capacity shall be determined by subtracting committed capacity and present flow from the design capacity. If there is available capacity, the city shall determine the impact of the proposed development utilizing Table 3, Water and Wastewater, on file with the department.

2. If there is adequate capacity available in the city treatment plant to serve the proposed development, the city shall reserve the necessary capacity to serve the proposed development.

3. Where the county is the projected service provider, a written assurance will be required.

4. Where septic tanks will be utilized, the Developer shall secure and submit to the city a certificate from the Broward County Health Unit that certifies that the site is or can be made suitable for an on-site sewage disposal system for the proposed use.

## Response: Sewer mains exist adjacent to the site. Applicant has provided the capacity letter from Public Works and is working with the Public Works department to determine the required upgrades to service the site.

**J.** *Schools.* For all residential plats, the Developer shall contribute to school facilities in accordance with the Broward County Land Development Code and shall provide documentation to the city that such contribution has been satisfied.

## **Response:** Applicant has included a preliminary School Capacity Availability Determination with this submission. The project is not anticipated to generate any students, as the project is a senior affordable housing development.

### K. Solid waste.

1. Adequate solid waste collection facilities and service shall be obtained by the Developer in connection with the proposed development and evidence shall be provided to the city demonstrating that all solid waste will be disposed of in a manner that complies with all governmental requirements.

2. *Solid waste facilities.* Where the city provides solid waste collection service and adequate service can be provided, an adequacy finding shall be issued. Where there is another service provider, a written assurance will be required. The impacts of the proposed development will be determined based on Table 4, Solid Waste, on file with the department.

## Response: Applicant will be contracting with a private solid waste hauler. Dumpsters and/or compactors will be provided on site in the garage for use by the residents occupying the building.

L. *Stormwater*. Adequate stormwater facilities and systems shall be provided so that the removal of stormwater will not adversely affect adjacent streets and properties or the public stormwater

facilities and systems in accordance with the Florida Building Code, city engineering standards and other accepted applicable engineering standards.

## Response: Stormwater will be retained on site in accordance with the state and local regulations.

### M. Transportation facilities.

1. The capacity for transportation facilities shall be evaluated based on Table 1, Generalized Daily Level of Service Maximum Volumes, on file with the department. If a development is within a compact deferral area, the available traffic capacity shall be determined in accordance with Table 2, Flowchart, on file with the department.

2. Regional transportation network. The regional transportation network shall have the adequate capacity, and safe and efficient traffic circulation to serve the proposed development. Adequate capacity and safe and efficient traffic circulation shall be determined by using existing and site-specific traffic studies, the adopted traffic elements of the city and the county comprehensive plans, and accepted applicable traffic engineering standards. Site-specific traffic studies may be required to be made and paid for by the Developer when the city determines such a study is needed in order to evaluate the impacts of the proposed development on proposed or existing roadways as provided for in subsection M.4. An Developer may submit such a study to the city which will be considered by the DRC in its review. Roadway improvements needed to upgrade the regional transportation network shall be made in accordance with the city, the county, and Florida Department of Transportation traffic engineering standards and plans as applicable.

3. *Local streets.* Local streets shall have adequate capacity, safe and efficient traffic circulation, and appropriate functional classification to serve the proposed development. Adequate capacity and safe and efficient traffic circulation shall be determined by using existing and site-specific traffic studies, the city's comprehensive plan and accepted applicable traffic engineering standards. Site-specific traffic studies may be required to be made and paid for by the Developer when the city determines such a study is required in order to evaluate the impact of the proposed development on proposed or existing roadways as provided for in subsection M.4. An Developer may submit to the city such a study to be considered as part of the DRC review. Street improvements needed to upgrade the capacity or comply with the functional classification of local streets shall be made in accordance with the city engineering standards and acceptable applicable traffic engineering standards. Local streets are those streets that are not classified as federal, state or county roadways on the functional classification map adopted by the State of Florida.

4. Traffic impact studies.

a. When the proposed development may generate over one thousand (1,000) daily trips; or

b. When the daily trip generation is less than one thousand (1,000) trips; and (1) when more than twenty percent (20%) of the total daily trips are anticipated to arrive or depart, or both, within one-half (1/2) hour; or (2) when the proposed use creates varying trip generation each day, but has the potential to place more than twenty percent (20%) of its maximum twenty-four (24) hour trip generation onto the adjacent transportation system within a one-half (1/2) hour period; the Developer shall submit to the city a traffic impact analysis prepared by the county or a registered Florida engineer experienced in traffic ways impact analysis which shall:

i. Provide an estimate of the number of average and peak hour trips per day generated and directions or routes of travel for all trips with an external end.



Dyke Tittle Manager - OSP Planning & Engineering Design ATT Florida 8601 W Sunrise Blvd Plantation, FL 33322 T: 954-577-5602 dt5431@att.com

March 20th 2019

Alyssia Deutsch Thomas Engineering Group 6300 NW 31<sup>st</sup> Ave Fort Lauderdale, Florida 33309

Subject: No Objection Letter for vacation of Utility Easement and Alley Easement, City of Fort Lauderdale, 640 N Andrews Ave

Dear Ms. Deutsch:

<u>ATT does not object</u> to your request for an easement vacation of the easement running through the subject property and further described in sketch on page 2. Applicants property is 640 N Andrews Ave and legally described as PROGRESSO 2-18 D LOT 11 thru 16, 34 thru 39 BLK 319 together with 7.5' of vacated alley per ORD 42548/1752.

It is understood that any relocation of existing ATT facilities associated with the proposed project and encroachments will be at the owner's expense. Additional future easements in another location may be required to provide service to the proposed project.

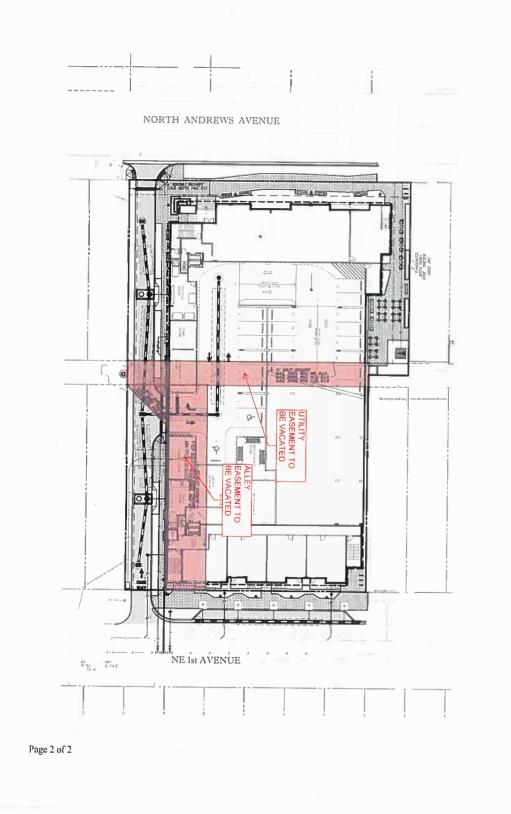
Should you have any questions, please contact me at 954-577-5602.

Sincerely,

Dyke Tittle

Manager - OSP Planning & Engineering Design

Page 1 of 2



CAM# 19-1183 Exhibit 1 Page 10 of 18



Engineering – Design Department 2601 SW 145<sup>th</sup> Ave Miramar, FI 33027

Wednesday, April 17, 2019

Kristin DiPierro, P.E. Project Manager THOMAS ENGINEERING GROUP 6300 NW 31st Avenue Fort Lauderdale, FL 33309

RE: Letter of No Objection / Easement Vacation Village View 640 N Andrews, Fort Lauderdale, Fl Comcast muid\_xxxx\_B

Dear Ms. DiPierro, P.E.

Please Be Advised, ... in reference to requested easement vacation at the above referenced property location.

Comcast has no objection to this requested action

### The existing Comcast facilities have been relocated

Should you have any further question, please feel free to call me at 1-754-221-1254 or email at Leonard\_Maxwell-Newbold@cable.comcast.com

Sincerely,

Leonard Maxwell-Newbold Regional Permit Manager Comcast / Southern Division ( RDC ) 4/17/2019 8:38:52 AM

cc: Thomas Engineering Group. Draw Don Batura / Comcast File



December 4, 2018

Alyssia Deutsch 6300 NW 31<sup>st</sup> Ave Fort Lauderdale, FL 33309

RE: Easement Vacation at 640 N Andrews Ave

Dear Alyssia,

The following information is provided in response to your inquiry concerning existing electric facilities on the above referenced property

FPL will remove our existing facilities and vacate the existing easement at this location at the customer's expense. Prior to this being done, provisions must be made, new easements secured, and facilities constructed to service any existing FPL customers that may be affected by your request.

At the time you wish to proceed, an engineering deposit will be required in the amount of \$1,800.00; this amount will be applied to the cost of this job when it moves forward. Should you choose not to complete the work; the deposit will be forfeited to cover costs incurred by FPL in preparing the job.

Please contact me at (954) 717-2057 should you have any questions or concerns.

Regards,

Troy Lewis

Troy Lewis Associate Engineer

July 3, 2019

Kristin DiPierro Thomas Engineering 6300 NW 31<sup>st</sup> Avenue, Fort Lauderdale, Florida 33309

#### Subject: Vacation of Utility Easement 640 North Andrews – DRC Case No. E18021

Dear Ms. DiPierro,

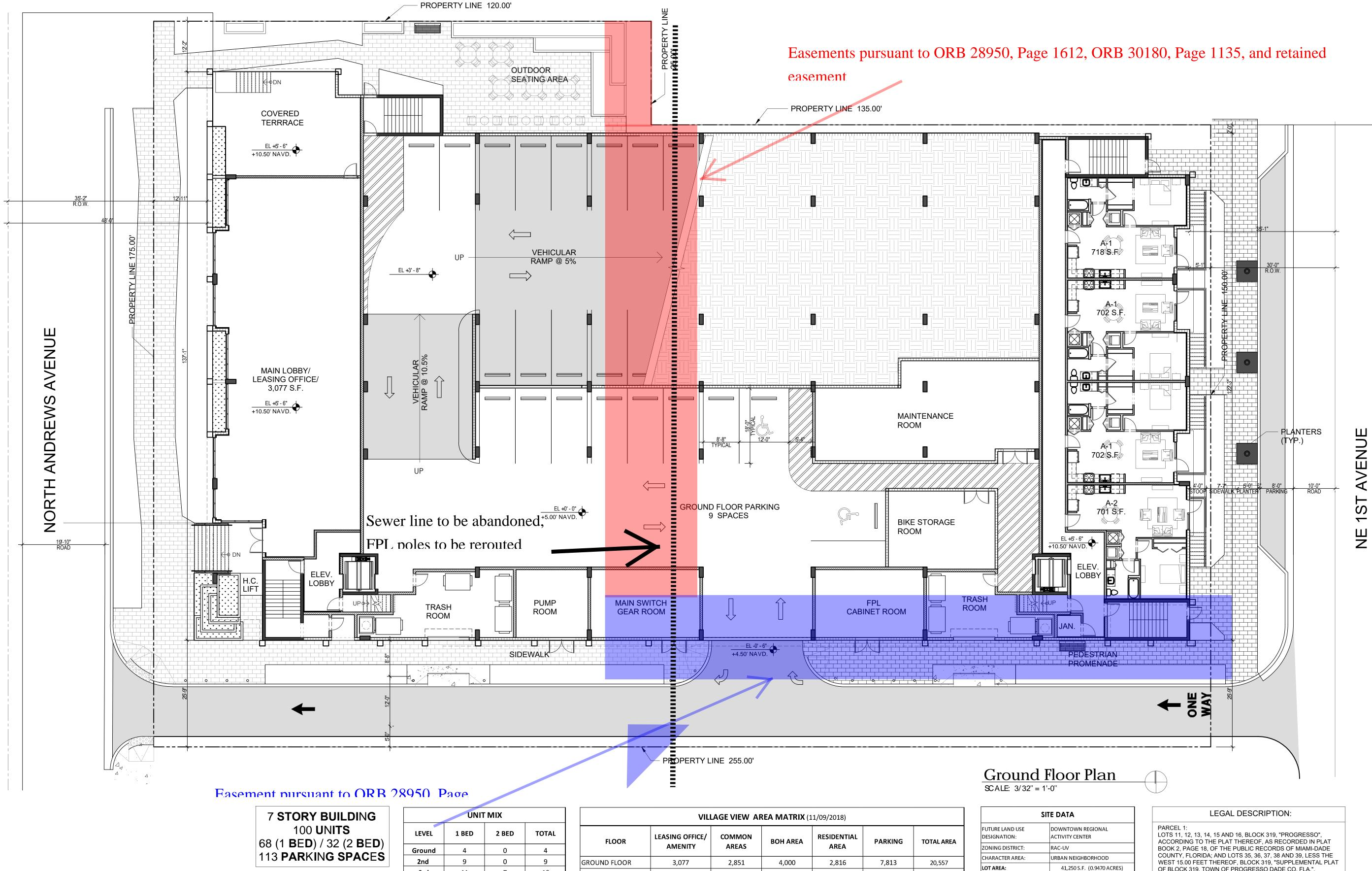
This letter is in response to your request of a letter of No Objection regarding the proposed vacation of the 15-ft utility easement pursuant with City of Fort Lauderdale Ordinance No. C-97-15 recorded in Official Records Book 26690, Page 282 and City of Fort Lauderdale Ordinance No. C-06-17 recorded in Official Records Book 42548, Page 1752 of the public records of Broward County, Florida. The portion of the aforementioned utility easement to be vacated lies with the east 7.5 feet of the utility easement lying west of and abutting Lots 11, 12, 13, 14, 15, and 16, Block 319, Progresso, according to the plat thereof, as recorded in Plat Book 2, Page 18, of the public records of Miami-Dade County, Florida and the west 7.5 feet of that utility easement lying east of and abutting Lots 33, 34, 35, 36, 37 38, and 39, Block 319, Supplemental Plat of Blk-319, Town of Progresso Dade Co. Fla., according to the plat thereof, as recorded in Plat Book 1, Page 125, of the public records of Miami-Dade County, Florida.

Based on review of the documents provided and our assessment of City of Fort Lauderdale (City) records, it appears there is an existing 8-inch gravity sewer main located within the easement. The Public Works Department has determined that we would not object to the vacation of the utility easement provided that the vacation is conditioned such that any relocation, removal, and/or abandonment of the existing sewer must be conducted with consultation with City Utilities staff, with approved engineering plans, at the developer's expense, and the relocated, removed and/or abandoned sewer would be required to be inspected and accepted by the Department of Sustainable Development. This would include the sewer service for the property to the north, owned by Lighthouse of Broward County, Inc. and identified by folio number 494234150060, to be re-routed to NE 1<sup>st</sup> Avenue. Should you have any questions or require any additional information, please contact me at (954) 828-6126.

Sincerely,

Thomas Lawrence, P.E. Project Manager II

Enclosures: Water and Wastewater Capacity Analysis cc: Joe Kenney, P.E., Assistant Public Works Director Talal Abi-Karam, P.E., Assistant Public Works Director Omar Castellon, P.E., Chief Engineer Dennis Girisgen, P.E., City Engineer File: Water and Sewer Capacity Letters



I	TOTAL	
	4	
	9	
	18	
	20	
	20	
	21	
	8	

100

3rd

4th

5th

6th

7th

TOTAL

11

11

11

14

8

Q

7

0

68 32

FLOOR	LEASING OFFICE/ AMENITY	COMMON AREAS	BOH AREA	RESIDENTIAL AREA	PARKING	TOTAL AREA
GROUND FLOOR	3,077	2,851	4,000	2,816	7,813	20,557
2ND LEVEL PARKING					20,004	20,004
SECOND FLOOR		2,811		6,340	18,019	27,170
THIRD FLOOR	2,015	3,694		15,315		21,024
FOURTH FLOOR		3,674		17,335		21,009
FIFTH FLOOR		3,674		17,335		21,009
SIXTH FLOOR		3,674		17,335		21,009
SEVENTH FLOOR		1,418		5,770		7,188
TOTAL	5,092	21,796	4,000	82,246	45,836	158,970

NO OPEN POOL DECK OR BALCONIES INCLUDED

SITE DATA				
FUTURE LAND USE DESIGNATION:	DOWNTOWN REGIONAL ACTIVITY CENTER			
ZONING DISTRICT:	RAC-UV			
CHARACTER AREA:	URBAN NEIGHBO	RHOOD		
LOT AREA:	41,250 S.F. (0	).9470 ACRES)		
RESIDENTIAL UNITS	100			
HEIGHT:	ALLOWED	PROPOSED		
DOWNTOWN MASTER PLAN	12 STORIES	7 STORIES		
SETBACKS:				
	REQUIRED	PROPOSED		
FRONT:	44'-0''	48'-0''		
(North Andrews Ave)	From CL.	From CL.		
FRONT:	35'-0''	35'-1"		
(N.E. 1ST Ave)	From CL.	From CL.		
SIDE:	0'-0''	SEE PLANS		
MAX. LOT COVERAGE:	90%	71%		
OPEN SPACE:				
150 S.F/ d.u	15,000 S.F.	19,058 s.f.		
At least 40% of required at Grounf Floor	6,000 s.f.	11,837 s.f.		

OF BLOCK 319, TOWN OF PROGRESSO DADE CO. FLA.", ACCORDING TO THE PLAT THEREOF, AS RECORDED IN PLAT BOOK 1. PAGE 125, OF THE PUBLIC RECORDS OF MIAMI-DADE COUNTY, FLORIDA. ALL LANDS LYING AND SITUATE IN BROWARD COUNTY, FLORIDA

PARCEL 2: TOGETHER WITH THE EAST 7.5 FEET AT THAT VACATED ALLEY LYING WEST OF AND ABUTTING LOTS 11, 12, 13, AND 14 AND THE WEST 7.5 FEET OF THAT VACATED ALLEY LYING EAST OF AND ABUTTING LOTS 35. 36, 37, 38 AND 39, PURSUANT TO CITY OF FORT LAUDERDALE ORDINANCE No. C-97-15 RECORDED IN OFFICIAL BOOK 76690, PAGE 78?, AS AFFECTED BY CERTIFICATE RECORDED IN OFFICIAL RECORDS BOOK 30503, PAGE 560, OF THE PUBLIC RECORDS OF BROWARD COUNTY, FLORIDA. PARCEL 3:

AI SO TOGETHER WITH THE FAST 7.5 FEET OF THAT VACATED ALLEY LYING WEST OF AND BUTTING LOTS 15 AND 16, PURSUANT TO CITY OF FORT LAUDERDALE ORDINANCE No. C-06-17 RECORDED IN OFFICIAL RECORD BOOK 42548, PAGE 1752, OF THE PUBLIC RECORDS OF BROWARD COUNTY FLORIDA.



**CORWIL**ARCHITECTS 4210 LAGUNA ST. CORAL GABLES FL. 33146 LIC.NO. AA-C002151 T.305.448.7383

### PROJECT:

### VILLAGE VIEW

North Andrew Avenue, North of NE 6th Street Fort Lauderdale Florida 33304 OWNER:

## HTG Housing Trust Group

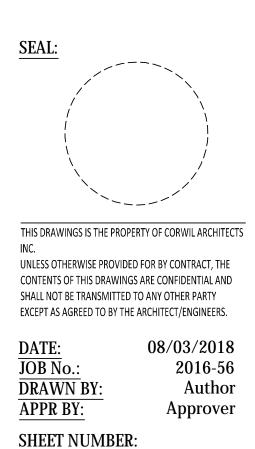
3225 Aviation Ave. Ste 602 Miami, FL 33133

PHASE: Preliminary Design

PERMIT No.:



REVISIONS					
Revision #	Revision Description	Date			



A-1.01



### 7/2/2019

To: Kristin DiPierro, P.E. Thomas Engineering Group 6300 NW 31<sup>st</sup> Ave. Ft. Lauderdale, Fl 33309

RE: Vacation of Easement: 640 N. Andrews Ave. Ft. Lauderdale, FL 33311

From: TECO Peoples Gas

To whom it may concern:

Thank you for contacting TECO Peoples Gas Company regarding the vacation of easement at the above referenced location. After reviewing the documents provided, TECO-PGS has <u>NO</u> objection to this vacate.

If you have further questions, please do not hesitate to call.

Sincerely, Mim 1

Joan Domning Administrative Specialist, Senior Peoples Gas-Distribution Engineering 8416 Palm River Road Tampa, FL 33619 Office: 813-275-3783 ii. Estimate how traffic from the proposed development will change traffic volumes, levels of service, and circulation on the existing and programmed traffic ways.

iii. If traffic generated by the proposed development requires any modification of existing or programmed components of the regional or local traffic ways, define what city, county or state agencies have programmed the necessary construction and how this programming relates to the proposed development.

iv. A further detailed analysis and any other information that the review committee considers relevant.

v. The traffic impact study may be reviewed by an independent licensed professional engineer contracted by the city to determine whether it adequately addresses the impact and the study supports its conclusions. The cost of review by city's consultant shall be reimbursed to the city by the Developer.

vi. When this subsection M.4.b. applies, the traffic study shall include an analysis of how the peak loading will affect the transportation system including, if necessary, an operational plan showing how the peak trips will be controlled and managed.

### Response: Applicant has included a traffic impact statement with this submission.

**5.** *Dedication of rights-of-way.* Property shall be conveyed to the public by plat, deed or grant of easement as needed in accordance with the Broward County Trafficways Plan, the city's comprehensive plan, subdivision regulations and accepted applicable traffic engineering standards.

### Response: To the extent any additional right-of-way is needed, Applicant will dedicate same by deed or easement.

**6.** *Pedestrian facilities.* Sidewalks, pedestrian crossing and other pedestrian facilities shall be provided to encourage safe and adequate pedestrian movement on-site and along roadways to adjacent properties. Transit service facilities shall be provided for as required by the city and Broward County Transit. Pedestrian facilities shall be designed and installed in accordance with city engineering standards and accepted applicable engineering standards.

## **Response:** N/A, this application is for an easement vacation. Applicant's design of the site plan (Case No. R18010) provides sidewalks along all street frontages.

7. *Primary arterial street frontage.* Where a proposed development abuts a primary arterial street either existing or proposed in the traffic ways plan, the development review committee (DRC) may require marginal access street, reverse frontage with screen planting contained in a nonaccess reservation along the rear property line, deep lots with or without rear service alleys, or such other treatment as may be necessary for adequate protection of residential properties and to assure separation of through and level traffic.

### Response: Acknowledged.

**8.** *Other roadway improvements.* Roadways adjustments, traffic control devices, mechanisms, and access restrictions may be required to control traffic flow or divert traffic, as needed to reduce or eliminate development generated traffic.

### **Response:** Acknowledged.

**9.** *Street trees.* In order to provide for adequate landscaping along streets within the city, street trees shall be required along the length of the property abutting a street. A minimum of fifty percent (50%) of the required street trees shall be shade trees, and the remaining street trees may be provided as flowering or palm trees. These percentages may be varied based on existing or proposed physical conditions which may prevent the ability to comply with the street tree requirements of this subsection. The street trees shall be planted at a minimum height and size in accordance with the requirements of Section 47-21, Landscape and Tree Preservation Requirements, except in the downtown RAC districts the requirements of Sec. 47-13.20.H.8 shall apply. The location and number of street trees shall be determined by the department based on the height, bulk, mass and design of the structures on the site and the proposed development's compatibility to surrounding properties. The requirements for street trees, as provided herein, may be located within the public right-of-way as approved by the entity with jurisdiction over the abutting right-of-way.

Response: N/A, this application is for an easement vacation. Applicant's design of the site plan (Case No. R18010) provides street trees along all street frontages in accordance with the City's requirements.

### N. Wastewater.

1. *Wastewater*. Adequate wastewater services shall be provided for the needs of the proposed development. The proposed development shall be designed to provide adequate areas and easements which may be needed for the installation and maintenance of a wastewater and disposal system in accordance with applicable health, environmental and engineering regulations and standards. The existing wastewater treatment facilities and systems shall have adequate capacity to provide for the needs of the proposed development and for other developments in the service area which are occupied, available for occupancy, for which building permits are in effect or for which wastewater treatment or disposal capacity has been reserved. Capital expansion charges for water and sewer facilities shall be paid by the developer in accordance with Resolution 85-265, as it is amended for time to time. Improvements to the wastewater facilities and system shall be made in accordance with the city engineering and accepted applicable engineering standards.

## **Response:** Applicant has provided the capacity letter from Public Works and is working with the Public Works department to determine the required upgrades to service the site.

**O.** *Trash management requirements.* A trash management plan shall be required in connection with non-residential uses that provide prepackaged food or beverages for off-site consumption. Existing non-residential uses of this type shall adopt a trash management plan within six (6) months of the effective date of this provision.

## **Response:** N/A, this application is for easement vacations. The site plan application (Case No. R18010) does not include non-residential uses.

### P. Historic and archaeological resources.

1. If a structure or site has been identified as having archaeological or historical significance by any entity within the State of Florida authorized by law to do same, the Developer shall be responsible for requesting this information from the state, county, local governmental or other entity with jurisdiction over historic or archaeological matters and submitting this information to the city at the time of, and together with, a development permit application. The reviewing entity shall include this information in its comments.

## Response: The property has not been identified on any archaeological or historical designation maps.

**Q.** *Hurricane evacuation.* If a structure or site is located east of the Intracoastal Waterway, the Developer shall submit documentation from Broward County or such agency with jurisdiction over hurricane evacuation analysis either indicating that acceptable level of service of hurricane evacuation routes and hurricane emergency shelter capacity shall be maintained without impairment resulting from a proposed development or describing actions or development modifications necessary to be implemented in order to maintain level of service and capacity.

### Response: N/A. Project is not located east of the Intracoastal Waterway.