

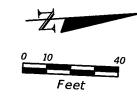
OWNER: CITY OF FORT LAUDERDALE, A MUNICIPAL CORPORATION.

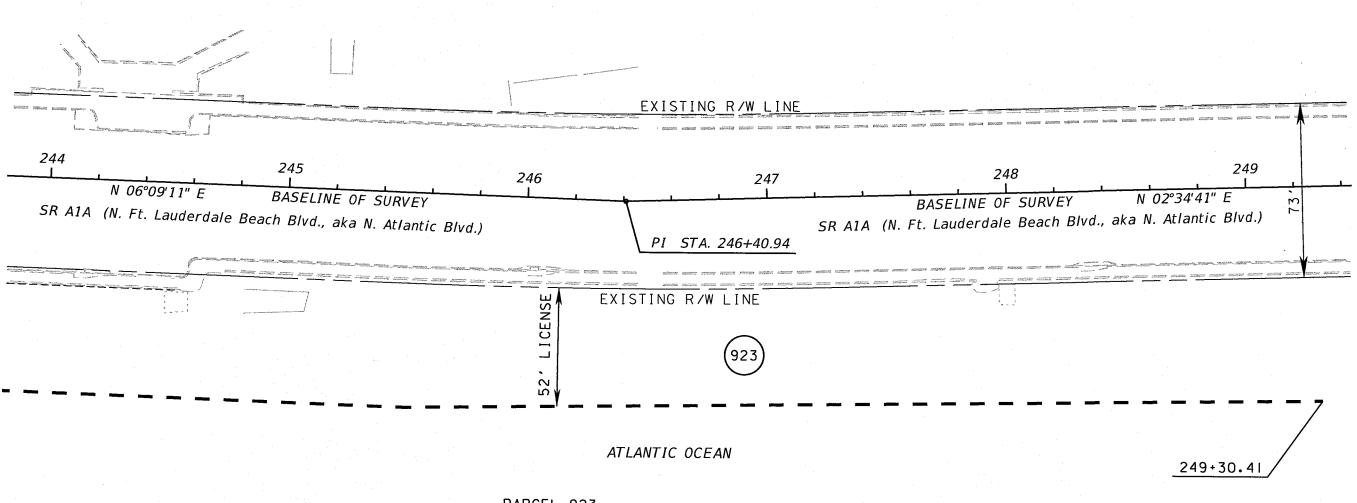
TIMSPROJ\RWMAPPING\R4336884\SRA1A\PLANRD18.DGN

REVISIONS				ENGINEER OF RECORD: SCOTT PETERSON, P.E.	STATE OF FLORIDA		
DATE	DESCRIPTION	DATE DESCRIPTION	P.E. LICENSE NUMBER 52740 FDOT DISTRICT IV	DEPARTMENT OF TRANSPORTATION			
				3400 WEST COMMERCIAL BLVD.	ROAD NO.	COUNTY	FINANCIAL PROJECT ID
				FORT LAUDERDALE, FL 33309 (954) 777-4416 scott.peterson@dot.state.fl.us	A1A	BROWARD	433688-4-52-01

ROADWAY PLAN

SHEET NO.



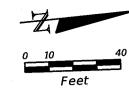


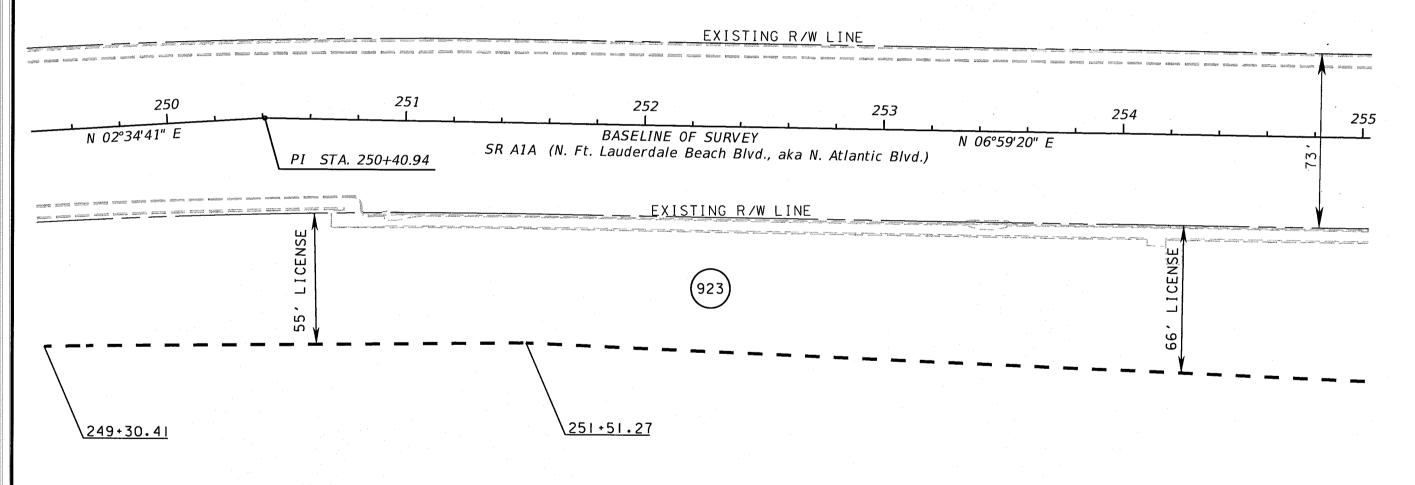
PARCEL 923

OWNER: CITY OF FORT LAUDERDALE, A MUNICIPAL CORPORATION.

TIMSPROJ\RWMAPPING\R4336884\SRA1A\PLANRD19.DGN ENGINEER OF RECORD: SCOTT PETERSON, P.E. STATE OF FLORIDA P.E. LICENSE NUMBER 52740
F.DOT DISTRICT IV
3400 WEST COMMERCIAL BLVD.
FORT LAUDERDALE, FL 33309
(954) 777-4416
scott.peterson@dot.state.fl.us SHEET DEPARTMENT OF TRANSPORTATION NO. ROAD NO. COUNTY FINANCIAL PROJECT ID ROADWAY PLAN 19 CAM #15-1417 BROWARD 433688-4-52-01

Exhibit 2 3 of 5





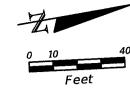
ATLANTIC OCEAN

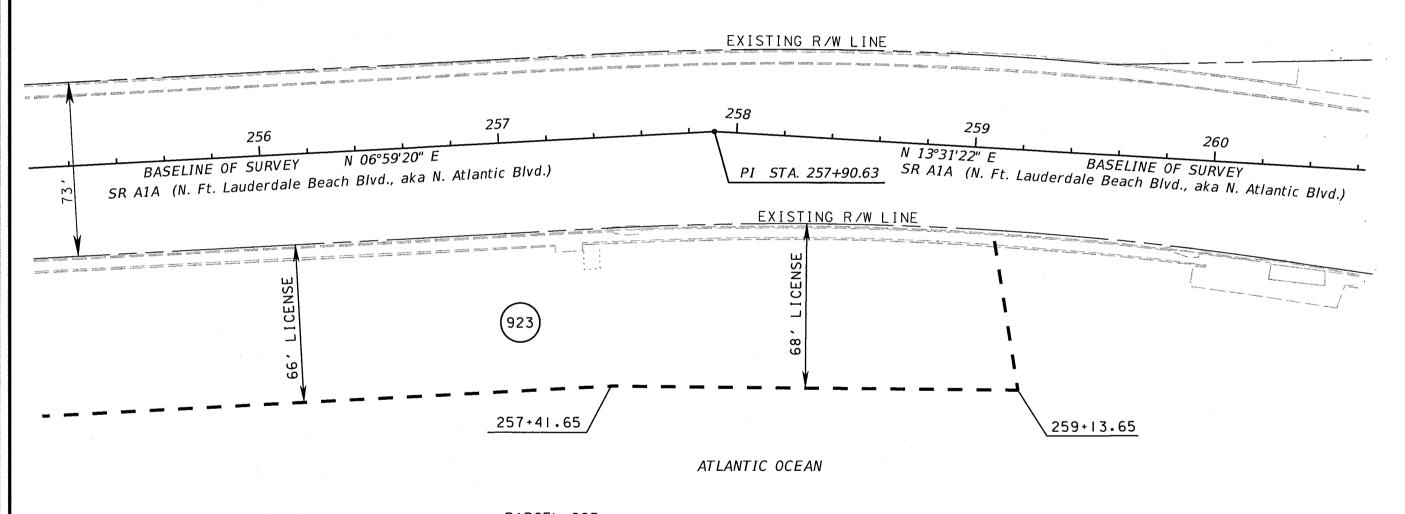
PARCEL 923

OWNER: CITY OF FORT LAUDERDALE, A MUNICIPAL CORPORATION.

TIMSPROJ\RWMAPPING\R4336884\SRA1A\PLANRD20.DGN

REVISIONS				ENGINEER OF RECORD: SCOTT PETERSON, P.E.		STATE OF FLORIDA			
DATE	DESCRIPTION	DATE	DESCRIPTION	P.E. LICENSE NUMBER 52740 FDOT DISTRICT IV		ARTMENT OF TRAI			SHEET NO.
		1 1		3400 WEST COMMERCIAL BLVD.	ROAD NO.	COUNTY	FINANCIAL PROJECT ID	ROADWAY PLAN	
				FORT LAUDERDALE, FL 33309 (954) 777-4416 scott.peterson@dot.state.fl.us	AIA	BROWARD	433688-4-52-01		20 _{CAN}





PARCEL 923

OWNER: CITY OF FORT LAUDERDALE, A MUNICIPAL CORPORATION.

REVISIONS				ENGINEER OF RECORD: SCOTT PETERSON, P.E.	STATE OF FLORIDA		
DATE	DESCRIPTION	DATE	DESCRIPTION	P.E. LICENSE NUMBER 52740 FDOT DISTRICT IV	DEPARTMENT OF TRANSPORTATION		
				3400 WEST COMMERCIAL BLVD. FORT LAUDERDALE, FL 33309	ROAD NO.	COUNTY	FINANCIAL PROJECT ID
				(954) 777-4416 scott.peterson@dot.state.fl.us	AIA	BROWARD	433688-4-52-01

ROADWAY PLAN

SHEET NO.