SECTION NO: 86010, 86050,

81180, 86180

S.R. NO(S):

A1A

COUNTY:

BROWARD

FM NO.(S):

22811.6, 41687.2

WPI NO.(S):

4110739, 4110882

DISTRICT FOUR (4) MAINTENANCE MEMORANDUM OF AGREEMENT INCLUSIVE AGREEMENT FOR SR A1A

THIS AGREEMENT, made and entered into this 31 of day of 2008 by and between the STATE OF FLORIDA DEPARTMENT OF TRANSPORTATION, a component agency of the State of Florida, hereinafter called the DEPARTMENT and the CITY OF FORT LAUDERDALE, a political subdivision of the State of Florida, existing under the Laws of Florida, hereinafter called the AGENCY.

WITNESSETH:

WHEREAS, the DEPARTMENT has jurisdiction over State Roads A1A as part of the State Highway System as described in Exhibit A; and

WHEREAS, the DEPARTMENT seeks to install and have maintained by the AGENCY certain landscape improvements within the right-of-way of State Road A1A as described within Exhibit B; and

WHEREAS, the AGENCY seeks to install and maintain certain landscape improvements within the right-of-way of State Road A1A as described within Exhibit B; and

WHEREAS, the AGENCY and the DEPARTMENT have entered into previous agreements for the AGENCY to maintain landscape and hardscape on DEPARTMENT right-of-way; and

WHEREAS, as part of the continual updating of the State of Florida Highway System, the **DEPARTMENT**, for the purpose of safety, protection of the investment and other reasons, has constructed and does maintain the highway facilities as SR A1A described further in Exhibit A attached hereto and incorporated by reference herein, within the corporate limits (or unincorporated if County) of the **AGENCY**; and

WHEREAS, the DEPARTMENT, for the purpose of safety, protection of the investment and other reasons, has constructed and does maintain the highway facilities as described in Exhibit A attached hereto and incorporated by reference herein, within the corporate limits of the AGENCY; and

Page 1 of 23

S:\OPFM\Laud.cape\MOA Inclusiven\SR A1A Incl MOA\Rev.(10-17-07)Final Draft inclusive Ft, Laud.(SR A1A).doc

WHEREAS, the AGENCY is of the opinion that highway facilities within the AGENCY'S limits that contain landscaped medians and areas outside the travel way to the right of way line, including any hardscape, shall be maintained by periodic pruning, mowing, fertilizing, weeding, litter pick-up, necessary replanting and repair, and inside travel way as described in Exhibit C; and

WHEREAS, it is the intent of the AGENCY and the DEPARTMENT that the AGENCY shall maintain all right of way outside the travel way and improvements made to the travel way at the request of the AGENCY as described in Exhibit D; and

WHEREAS, the AGENCY and DEPARTMENT intend for this agreement to replace and supersede the agreements described in Exhibit E only to the extent where the agreement addresses State Road A1A, and except as otherwise provided in this Agreement; and

WHEREAS, the parties hereto mutually recognize the need for entering into an Agreement designating and setting forth the responsibilities of each party; and

WHEREAS, the AGENCY by Resolution No. <u>07-252</u> dated <u>lec. 4</u>, 20<u>07</u> attached hereto and by this reference made a part hereof, desires to enter into this Agreement and authorizes its officers to do so;

NOW THEREFORE, for and in consideration of the mutual benefits to flow each to the other, the parties covenant and agree as follows:

- 1. The **DEPARTMENT** has installed, or will install, landscape, irrigation and/or hardscape on the highway facilities as specified in plans and specifications hereinafter referred to as the Projects and incorporated herein as referenced as SR A1A in Exhibit B, E & F. Hardscape shall mean tree grates; any non-standard lighting; any non-standard roadway, sidewalk, median or crosswalk surfacing (such as, but not limited to, interlocking pavers, stamped asphalt or stamped concrete).
- 2. The AGENCY has installed, or will install, landscape, irrigation and/or hardscape on the highway facilities as specified in plans and specifications hereinafter referred to as the Projects and incorporated herein as Exhibit B and Exhibit G. Hardscape shall mean tree grates; any non-standard lighting; any non-standard roadway, sidewalk, median or crosswalk surfacing (such as, but not limited to, interlocking pavers, stamped asphalt or stamped concrete).

When the AGENCY is installing or will install the project, they shall comply with the following criteria:

(a) All plant materials shall be installed and maintained in strict accordance with sound nursery practice prescribed by the International Society of Arboriculture (ISA); all plant materials

Page 2 of 23

S:\OPEM\Landscape\MOA [nolusives\SR A1A incl MOA\Rev.(10-17-07)Final Draft Inclusive Ft. Laud.(SR A1A).doc

- installed shall be Florida #1 or better according to the most current edition of Florida Department of Agriculture, Florida Grades and Standards for Nursery Stock; and all trees shall meet Florida Power & Light, Right Tree, Right Place, South Florida.
- (b) Trees and palms within the right-of-way shall be pruned to discourage encroachment to roadways, clear zones and sidewalks. Definition of these criteria is included in the most current editions of FDOT standards for design, construction, maintenance, and utility operations on the state highway system.
- (c) Tree and palm pruning shall be supervised by properly trained personnel trained in tree pruning techniques and shall meet the most current standards set forth by the International Society of Arboriculture (ISA) and the American National Standard Institute (ANSI) Part A-300 and be licensed by Broward County Environment Protection Department to perform this work.
- (d) Irrigation installation and maintenance activities shall conform to the standards set forth by the Florida Irrigation Society (FIS) latest edition of FIS, Standards and Specifications for Turf and Landscape Irrigation Systems.
- (e) When the AGENCY is installing the Project and irrigation is to be installed, the **DEPARTMENT** shall be provided accurate as-built plans of the system so if in the future there is a need for the **DEPARTMENT** to perform work in the area, the system can be accommodated as much as possible.
- (f) If it becomes necessary to provide utilities (water/electricity) to the median or side areas, it shall be the AGENCY'S responsibility to obtain a permit for such work through the local maintenance office and the AGENCY shall be responsible for all associated fees for the installation and maintenance of these utilities.
- (g) All hardscape shall be installed and maintained in strict accordance with the most current edition of the Florida Accessibility Code for Building Construction and the Interlocking Concrete Pavement institute (ICPI).
- (h) All activities, including project installation and future maintenance operations performed on State highway right-of-way, must be in conformity with the most current edition of the Manual on Uniform Traffic Control (MUTCD) and FDOT Design Standards, Index 600 Series, Traffic Control through Work Zones.
- (i) The most current edition of FDOT Design Standards, Index 546 must be adhered to.
- (j) Horizontal Clearance and Clear Zone as specified in the FDOT Plans Preparation Manual, Volume 1, Chapters 2 and 4 and FDOT Design Standards, Index 700 must be adhered to.

Page 3 of 23

- (k) Landscape shall not obstruct roadside signs or permitted outdoor advertising signs, (see Rule Chapter 14-40, Part 1 and Part III, Florida Administrative Code [F.A.C.]).
- (1) The **AGENCY** shall provide the local FDOT Operation Center, located at 5548 N.W. 9th Avenue, Fort Lauderdale, FL 33309 (954) 776-4300, a twenty-four (24) hour telephone number and the name of a responsible person that the **DEPARTMENT** may contact. The **AGENCY** shall notify the local maintenance office forty-eight (48) hours prior to the start of the project.
- (m) If there is a need to restrict the normal flow of traffic, it shall be done on off-peak hours (9 AM to 3 PM), and the party performing such work shall give notice to the local law enforcement agency within whose jurisdiction such road is located prior to commencing work on the project. The **DEPARTMENT'S** Public Information Office shall also be notified.
- (n) The AGENCY shall be responsible to clear all utilities within the project limits.
- (o) The **AGENCY** shall follow the minimum level of maintenance guidelines as set forth in FDOT'S Rule Chapter 14-40 Highway Beautification and Landscape Management, in the FDOT *Guide to Roadside Mowing and Maintenance Management System*, and Exhibit C Maintenance Plan for maintenance activities for landscape projects.
- 3. The AGENCY agrees to maintain the landscape improvements, as existing and the ones to be installed, within the description of Exhibit A as defined as: plantings, irrigation, and / or hardscape within the medians and areas outside the travel way to the right of way line and within the travelway as described in Exhibit C. The non-standard improvements to the travelway shall be maintained by the AGENCY regardless if the said improvement was made by the DEPARTMENT, the AGENCY, or others by periodic pruning, mowing, fertilizing, weeding, curb and sidewalk edging, litter pickup, necessary replanting, and / or repair following the DEPARTMENT'S landscape safety and plant care guidelines and Exhibit C, the Maintenance Plan. The AGENCY'S responsibility for maintenance shall include all landscaped / turfed and hardscape areas within the median and areas within the travel way to the right of way line. Coconut Palms must be kept fruit free year round. Hardscape shall mean tree grates; any non-standard lighting; any non-standard roadway. sidewalk, median or crosswalk surfacing (such as, but not limited to, interlocking pavers, stamped asphalt or stamped concrete). It shall be the responsibility of the AGENCY to restore an unacceptable ride condition of the roadway caused by the differential characteristics of non-standard surfacing and/or the header curb on Department of Transportation right-of-way within the limits of this Agreement. Additionally the AGENCY shall continue to put plywood across the openings of the decorative free standing wall whenever a storm approaches (Exhibit C).

Page 4 of 23

Such maintenance to be provided by the AGENCY is specifically set out as follows: to maintain, which means the proper watering and fertilization of all plants and keeping them as free as practicable from disease and harmful insects; to properly mulching the plant beds; to keeping the premises free of weeds; to moving the grass to the proper height; to properly pruning all plants which at a minimum includes: (1) removing dead or diseased parts of plants, (2) pruning such parts thereof to provide clear visibility to signage or for those using the roadway and or sidewalk; (3) preventing any other potential roadway hazards. Plants shall be those items which would be scientifically classified as plants and include but are not limited to trees, shrubs, groundcover and sod. To maintain also means removing or replacing dead or diseased plants in their entirety, or removing or replacing those that fall below original project standards. All plants removed for whatever reason shall be replaced by plants of the same size and grade as specified in the original plans and specifications. To maintain also means keeping the header curbs that contain the surfacing treatment in optimum condition. To maintain also means keeping the hardscape areas free from weeds and repairing said hardscape as is necessary to prevent a safety hazard. To maintain also means keeping litter removed from the median and areas outside the travel way to the right of way line.

If it becomes necessary to provide utilities (water/electricity) to the median or side areas for these improvements, all costs associated with accent lighting and irrigation installation, maintenance, fees and connections as well as on-going cost of the utility are the maintaining AGENCY'S responsibility. The AGENCY shall become responsible for the utilities upon final acceptance of the construction project by the DEPARTMENT (including any establishment or warranty period). The AGENCY shall be responsible for all fees and ongoing costs during the establishment and warranty period and thereafter.

The above named functions to be performed by the **AGENCY** may be subject to periodic inspections by the **DEPARTMENT** at the discretion of the **DEPARTMENT**. Such inspection findings will be shared with the **AGENCY** and shall be the basis of all decisions regarding, repayment, reworking or agreement termination. The **AGENCY** shall not change or deviate from said plans without written approval of the **DEPARTMENT**.

4. This Agreement shall replace and supersede any and all preceding agreements only to the extent where the Agreement addresses State Road A1A, as listed in Exhibit E and except lease agreements dated April 25, 2005 and April 12, 2002 between the **DEPARTMENT** and the City of Fort Lauderdale. The landscape improvement plans attached to the referenced agreements shall by reference become a part of this agreement as if they were attached hereto. The **AGENCY** shall have the same duty to maintain those landscape improvements under this Agreement as the Agency did under the previous agreements, and as more specifically detailed in this Agreement.

Although the lease agreements dated April 25, 2005 and April 12, 2002 are still in effect, the **AGENCY** shall have the further responsibility to maintain that area described in the lease in accordance with this agreement in addition to the lease requirements.

If either lease expires or is not renewed the area of the lease shall be maintained in accordance with this Agreement.

The AGENCY agrees to reimburse the **DEPARTMENT** all monies expended for the Project, should the landscape improvement areas fail to be maintained in accordance with the terms and conditions of the Agreement.

- If at any time after the AGENCY has assumed the landscape improvement areas and/or maintenance responsibility for the above-mentioned, it shall come to the attention of the DEPARTMENT'S District Secretary that the limits or a part thereof is not properly maintained pursuant to the terms of this Agreement, said District Secretary may at his/her option issue a written notice that a deficiency or deficiencies exist(s), by sending a certified letter to the AGENCY, to place said AGENCY on notice thereof. Thereafter the AGENCY shall have a period of thirty (30) calendar days within which to correct the cited deficiencies. If said deficiencies are not corrected within this time period, the DEPARTMENT may at its option, proceed as follows:
 - (a) Maintain the landscape improvements, or a part thereof, with **DEPARTMENT** or contractor's personnel and invoice the **AGENCY** for expenses incurred, or
 - (b) Terminate the Agreement in accordance with Paragraph 9 of this Agreement and remove, by **DEPARTMENT** or contractor's personnel, all of the landscape improvements installed under this Agreement or any preceding agreements except as to trees and palms and charge the **AGENCY** the reasonable cost of such removal.
- 6. It is understood between the parties hereto that the landscape improvements covered by this Agreement may be removed, relocated or adjusted at any time in the future as determined to be necessary by the **DEPARTMENT** in order that the adjacent state road be widened, altered or otherwise changed to meet with future criteria or planning of the **DEPARTMENT**. The **AGENCY** shall be given sixty (60) calendar days notice to remove said landscape improvements and existing landscape improvements after which time the **DEPARTMENT** may remove same. All permits (including tree permits), fees, and any mitigation associated with the removal, relocation or adjustments of these improvements are the maintaining **AGENCY'S** responsibility.
- The AGENCY at its own expense and by FDOT permit shall install the landscape improvements described in Exhibit F. The **DEPARTMENT** shall be invited to assist the **AGENCY** in final inspection before acceptance of the job by the **AGENCY**. The Page 6 of 23

S:\OPEW\Landscape\MOA inclusives\SR A1A Inci MOA\Rev.(10-17-07)Final Draft Inclusive Ft. Laud.(SR A1A).doc

DEPARTMENT shall approve the job provided it complies with the permit.

8. The **DEPARTMENT** agrees to enter into a contract for the installation of landscape Project for an amount not to exceed \$ 34,266.48 as defined in Exhibit H.

The **DEPARTMENT'S** participation in the Project cost, as described in Exhibit H is limited to only those items which are directly related to this Project. The **AGENCY** shall be invited to assist the **DEPARTMENT** in final inspection at the end of the contractor's 90 day warranty and establishment period.

- 9. The AGENCY agrees to reimburse the DEPARTMENT all monies expended by the DEPARTMENT for the projects listed in Exhibit B and Exhibit F in the amounts listed in those agreements should the landscape improvement areas fail to be maintained in accordance with the terms and conditions of this Agreement in the amounts listed in those agreements.
- 10. This Agreement may be terminated under any one (1) of the following conditions:
 - (a) By the **DEPARTMENT**, if the **AGENCY** fails to perform its duties under Paragraph 3, following ten (10) days written notice.
 - (b) By the **DEPARTMENT**, for refusal by the **AGENCY** to allow public access to all documents, papers, letters, or other material subject to the provisions of Chapter 119, Florida Statutes, and made or received by the **AGENCY** in conjunction with this Agreement.
- 11. The term of this Agreement commences upon execution.
- 12. With respect to any of the AGENCY'S agents, consultants, subconsultants, contractors, subcontractors, such party in any contract for this project shall agree to indemnify, defend, save and hold harmless the DEPARTMENT from all claims, demands, liabilities, and suits of any nature arising out of, because of or due to any intentional and/or negligent act or occurrence, omission of commission of such agents, consultants, subconsultants, contractors and/or subcontractors. The AGENCY shall provide to the DEPARTMENT written evidence of the foregoing upon the request of the DEPARTMENT. It is specifically understood and agreed that the indemnification clause does not cover or indemnify the DEPARTMENT for its own negligence.

In the event that **AGENCY** contracts with a third party to provide the services set forth herein, any contract with such third party shall include the following provisions:

(a) AGENCY'S contractor shall at all times during the term of this Agreement keep and Page 7 of 23

S:\OPEM\Landscape\MOA\Inclusives\SR A1A Incl MOA\Rev.(10-17-07)\Final Draft Inclusive Ft. Laud.(SR A1A).doc

maintain in full force and effect, at contractor's sole cost and expense, Comprehensive General Liability with minimum limits of \$1,000,000.00 per occurrence combined single limit for Bodily Injury Liability and Property Damage Liability and Worker's Compensation insurance with minimum limits of \$500,000.00 per Liability. Coverage must be afforded on a form no more restrictive that the latest edition of the Comprehensive General Liability and Worker's Compensation policy without restrictive endorsements, as filed by the Insurance Services Office and shall name **DEPARTMENT** as an additional insured.

- (b) AGENCY'S contractor shall furnish AGENCY with Certificates of Insurance of Endorsements evidencing the insurance coverage specified herein prior to the beginning performance of work under this Agreement.
- (c) Coverage is not to cease and is to remain in full force and effect (subject to cancellation notice) until all performance required of AGENCY'S contractor is completed. All policies must be endorsed to provide DEPARTMENT with at least thirty (30) days notice of cancellation and or/or restriction. If any of the insurance coverage will expire prior to the completion of work, copies of renewal policies shall be furnished at least (30) days prior to the date of expiration.
- 13. The **AGENCY** may construct additional landscape improvements within the limits of the rights-of-ways identified as a result of this document, subject to the following conditions:
 - (a) Plans for any new landscape improvements shall be subject to approval by the **DEPARTMENT'S** District Landscape Architect. The **AGENCY** shall not change or deviate from said plans without written approval by the **DEPARTMENT**.
 - (b) The **AGENCY** shall procure a permit from the **DEPARTMENT**.
 - (c) All landscape improvements shall be developed and implemented in accordance with appropriate state safety and road design standards;
 - (d) The AGENCY agrees to comply with the requirements of this Agreement with regard to any additional landscape improvements installed at no cost to the **DEPARTMENT**;
- 14. In the event the **DEPARTMENT** decides to construct additional landscape improvements or modify these improvements within the limits of the rights of way herein previously identified, the **DEPARTMENT** and the **AGENCY** shall agree in writing and require signature from the responsible **AGENCY** (Chairperson/Mayor/City Manager/City Engineer/Director of Public Works/Director of Parks and Recreation approval signature) to the new landscape improvements and maintenance plan thereof. If the **AGENCY** and the **DEPARTMENT** are unable to come to an agreement, the **DEPARTMENT**, in its sole

Page 8 of 23

S:\OPEM\Landscape\MGA Inclusives\SR A1A Incl MOA\Rev.(10-17-07)Final Draft Inclusive Ft. Laud.(SR A1A).doc

- discretion, may install sod and the agency shall be required, pursuant to this Agreement, to continue maintaining said landscape improvements including existing vegetation.
- 15. This writing embodies the entire Agreement and understanding between the parties hereto and there are no other agreements and understanding, oral or written, with reference to the subject matter hereof that are not merged herein and superseded either wholly or partially hereby except as specifically stated herein, except lease agreements dated April 25, 2005 and April 12, 2002 between the **DEPARTMENT** and the City of Fort Lauderdale.
- 16. The **DEPARTMENT**, during any fiscal year, shall not expend money, incur any liability, or enter into any contract which, by its terms, involves the expenditure of money in excess of the amounts budgeted as available for expenditure during such fiscal year. Any contract, verbal or written, made in violation of this subsection is null and void, and no money may be paid on such contract. The **DEPARTMENT** shall require a statement from the Comptroller of the **DEPARTMENT** that funds are available prior to entering into any such contract or other binding commitment of funds. Nothing herein contained shall prevent the making of contracts for periods exceeding 1 year, but any contract so made shall be executory only for the value of the services to be rendered or agreed to be paid for in succeeding fiscal years; and this paragraph shall be incorporated verbatim in all contracts of the Department which are for an amount in excess of TWENTY FIVE THOUSAND DOLLARS (\$25,000.00) and which have a term for a period of more than 1 year.
- 17. The **DEPARTMENT'S** District Secretary shall decide all questions, difficulties and disputes of any nature whatsoever that may arise under or by reason of this Agreement, the prosecution or fulfillment of the service hereunder and the character, quality, amount and value thereof; and his/her decision upon all claims, questions and disputes shall be final and conclusive upon the parties hereto.
- 18. This Agreement may not be assigned or transferred by the **AGENCY** in whole or part without the consent of the **DEPARTMENT**.
- 19. This Agreement shall be governed by and construed in accordance with the laws of the State of Florida. In the event of a conflict between any portion of the contract and Florida law, the laws of Florida shall prevail.
- 20. This Agreement constitutes the complete and final expression of parties with respect to the subject matter hereof and supersedes all prior agreements, understandings, or negotiations with respect thereto, with the exception of the landscape improvements plans incorporated by reference in Exhibit B.

21. Any and all notices given or required under this Agreement shall be in writing and either personally delivered with receipt acknowledgement or sent by certified mail, return receipt requested. All notices shall be sent to the following addresses:

If to the Department

If to the Agency:

State of Florida Department of Transportation

City of Fort Lauderdale

3400 West Commercial Blvd.

1350 W. Broward Blvd.

Fort Lauderdale, Florida 33309-3421

Fort Lauderdale, Florida 33312

Attention: Elisabeth A. Hassett, R.L.A.

Attention: Philip Thornburg

FDOT District IV Landscape Architect

Director of Parks & Recreation

Exhibit A: City of Fort Lauderdale SR A1A City Limits & Agreement Status Graphic

Exhibit B: Projects Pending Agreements

Exhibit C: Maintenance Plan

Exhibit D Non Standard Surfaces on DOT Travelway

Exhibit E: Existing Project Agreements and Lease Agreement Descriptions

Exhibit F: Pending Department Project's Landscape Improvement Plans

Exhibit G: Pending Agency Project's Landscape Improvement Plans

Exhibit H: Pending Department Project's Cost Estimate

IN WITNESS WHEREOF, the parties hereto have executed this Agreement effective the day and year first above written.

WITNESSES: Salela Balli Print Name Materia Standadai Print Name (SEAL)	CITY OF FORT LAUDERDALE, a municipal corporation. By JAM-NAUGLE, Mayor By GEORGE GRETSAS, City Manager
(SEAL)	JONDA K. JOSEPH, City Clerk
STATE OF FLORIDA OF TRANSPORTAT	
Attest: Maya May Executive Secretary	Date (SEAL)

Page 11 of 23

S:\OP: M\Landscape\MOA Inclusives\SR A1A Incl MOA\Rev.(10-17-07)Final Draft Inclusive Ft. Laud.(SR A1A).doc

luar 1/31/2005

Approval as to Form

SECTION NO: 86010, 81180

86050, 86180

S.R. NO(S):

A1A

COUNTY:

BROWARD

FM NO.(S):

22811.6, 41687.2

WPI NO.(S): 4110739, 4110882

EXHIBIT A

CITY OF FORT LAUDERDALE SR A1A WITHIN CITY LIMITS

All state right of way on SR A1A within the limits of the City of Fort Lauderdale which current city limits are from:

SR A-1-A: From State Road 5 (US 1) (M.P. 0.000) (Section 86180000) (US 1) to Flamingo Avenue (M.P. 6.410) (Section 86050000)

By Individual Sections:

Southbound One Way (Section 86050100):

M.P. 0.000 (Seville Street) to M.P. 0.926 (Bahia Mar Hotel Entrance)

Northbound One Way / Seabreeze Boulevard / 17th Street Causeway (Section 8618000): M.P. 0.000 (SR 5) (US 1) to M.P. 2.964 (SR 842) (Las Olas Blvd.)

North Fort Lauderdale Beach Area (Section 86050000):

M.P. 2.039 (south of Poinsettia Street) to M.P. 6.410 (Flamingo Drive)

Page 12 of 23

S:\OP EM\Landscape\MOA Inclusives\SR A1A Incl MOA\Rev.(10-17-07)Final Draft Inclusive Ft. Laud.(SR A1A).dos

EXHIBIT A

CITY OF FORT LAUDERDALE CURRENT AGREEMENT STATUS FOR STATE ROAD A1A:

Graphic of areas currently maintained by the Agency pursuant to this Maintenance Memorandum of Agreement (MOA) (areas in green and orange), areas pending to be landscaped (in blue), areas not currently being maintained by the Agency (in yellow) and the Agency's existing lease agreements (in purple) shall be maintained by the Agency as provided for in this agreement.

See Attached



EXHIBIT A

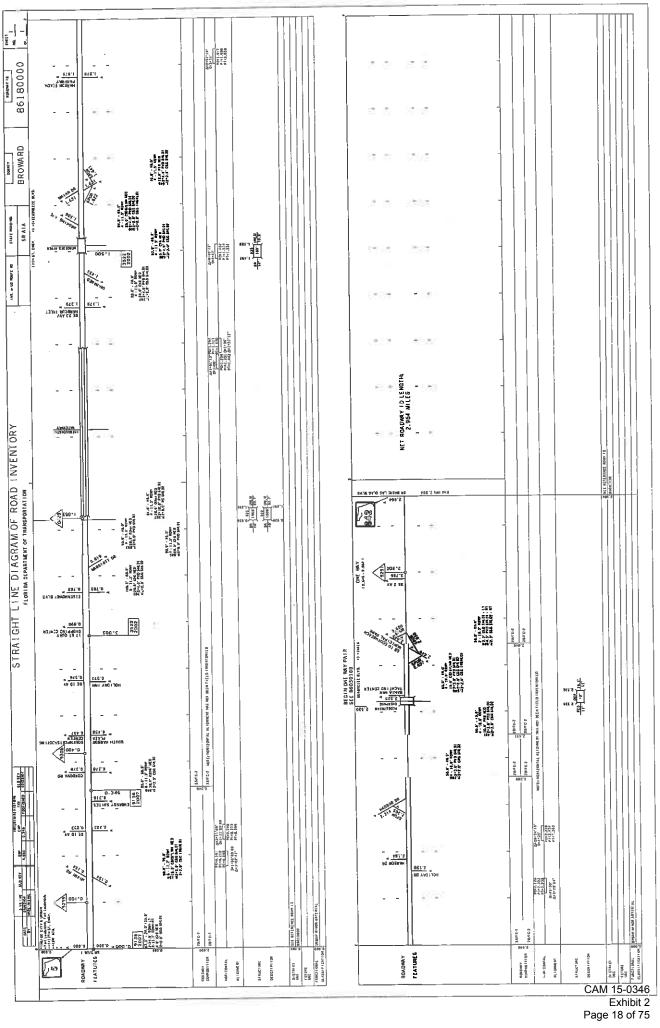
CITY OF FORT LAUDERDALE STRAIGHTLINE DIAGRAM FOR STATE ROAD A1A

See Attached

Page 14 of 23

200 - 200 -	A88-1 812 24.10 2 602-1 14-82 10432 228-1 828-1	STATE OF THE STATE	-	A-1104 '28" P1-1, 127		HO 11.025 200 HOUSE 335 VS	00105000			2-852 2-852 ME 17 CL	24) 26)		-						
BHOWARD BHOWARD	OSS TO STATE OF THE STATE OF TH	91.0° - 44.0° 93.0° - 64.8° 93.0° - 64.8° 44.7° 0° - 68.8° SHD I 44.7° 0° - 68.8° SHD I 44.7° 0° - 68.8° SHD I	28 AFC-2	:	EN 1 1 1 1 1 1 1 1 1 1 1 1 1 1 1 1 1 1 1				FORT LAUDEROALE		5(5) 5(5)		A4 - 10.5' RUIT A2-13.0' PVD BALDI A2-2.0' CBD SALDI						
#80 97%18	0 k2,1 HOYAL FALMS DR - 755,1	437.4.19 407.4.0.2.1.0.2.2.2.2.2.2.2.2.2.2.2.2.2.2.2.2	0 -3 % EE -0 -3 % FE -0 -0 % FE -	-0d.0504-0		NE (N THE FIELD. TTED INCOMBECILY IN			© © © 0 0 0 0 0 0 0 0 0 0 0 0 0 0 0 0 0	£ 4 8 0 . 50	70° - 70° 81	9099	4 - 11.0 ' 41.0	2.36.26.2	A-5015.00 A-6033'00"	PI-3:274 P1-3:338		S SEE PERFORME RECTOR	
	- MARCO DRAM - TD1.1 TD1.1 TD1.1 TD1.1 TD1.1 TD1.1 TD1.1	NYS		A-9041'00" PI-1-504		BEEN POSTED ON THE SLD AS THEY ARE IN THE FIELD. FOR THESE DRIDGES HAW, BEEN INPUTTED INCORRECTLY TO COME OUT IN THE EDITS.		7.00.00	P 4	800-Z	8 2				-00-1200·/	911.8.118			
3421 280	900.0 2 88448N 268.0 344 ANGTE	76.0° - 48.0° 4 - 0° 48.0° 4 - 0° 48.0° 4 - 0° 48.0° 4 - 0° 48.0° 6 -	28.7C-0	.00		NDTE: THE THREE BRIDGES HAVE THE CORRESPONDING MILEPOINTS HCI DATABASE TO AVOID ERRORS			-	2 18.5 2 18.5 2 18.5 2 18.5 5.91.5 118.2 118.2 118.2 4 18.4 118.5 118.5	8 X					PL-2-308 PL-2-304			
OF TRANSPORTATION NATIONAL TO USE A USE OF TELES NATIONAL TO USE OF	111,0 11,0 12,0 × 11,135	2000 2000 2000 - 2000 2000 - 2000 - 2000 2000 - 2000 2	28 FC-0 28 FC-0	094	BR 613 0 11 0 11 11 15 1 10 10 10 10 11 15 1 10 10 10 10 10 10 10 10 10 10 10 10 1	100 Hg	97.0	ивъм си сестоя		12 3RONZYAG ++2.5 TZ RAMDIN	36 E				A-0043*44*	P1 - 2 - 8114			
FLORIDA DEPARTMENT OF TR	91 39	327 0	929*0					529 '0		TE AGAMARO TE AGAMARO TE AGAMARO ANE.5		57 89.01 - 44.01 89.01 - 44.01	13.0' CB16ALN MED P2.4'0' PW SHLD! *2.8.0' CB1 BALD! *2.2.0' CB5 IMSHLD!	23 AC.2	A-TBI6'@HUZG'33"	P1-2.52#1-2-569	595 2 00 (a) 0344		
FL081		7/		VERIFLED						Trus don a	4.9	W 2.039 TO 2.497 ANTIC BLVD TO SEVILLE TH BOUND INFORWATION			VENIF (ED A-1042*95*	PI -2,424			
	- 8:	·	9	MONIZONTAL ALIGNAENT HAS NOT BEEN FIELD VERIFIED					E LAS OLAS BLVDATLANTIC BLVD SR-8422-58R-AIA		5.0.5	NORTH GRUND CALLY FROM A TLANTIC BLYON OS SEVILLE SEE BEGSGLOO FOR SOUTH BOUND INFORMATION ATLANTIC BLYON OS SEVILLE	23-07 - 21.07 - 10-27 - 10-08 - 24-02-07 - 10-08 - 24-05-07 - 10-08	000.	C-2 N 28 FC-3 HSR 120MTAL ALICHMENT HAS NOT BEEN FIELD WENIFIED	1			
	ROADWAY		ROADWAY 6 DAFC-6 COMPOSITION 0 DAFC-0	HORI ZONTAL	ZWTJURIT5	DESCRIPTION	DISTRICT USE	FUNCTIONAL BEEL ASSIFICATION	, L		EN AIA-RE SACRESCEN	TH	1	Postoway of 26 /F:	C C C C C C C C C C C C C C C C C C C	MONIZONTAL TURK ALIGNAENT LEFT	STRUCTURE CAN	A 15	-O3

	0A7E HISTORY S 78 T	H151GRY 5 75 BRENTORY 6 05 05 05 05 05 05 05 05 05 05 05 05 05				STRAIGHT LINE	E DIAGRAM	SAM OF R	OAD	INVENTORY	:	INT. DR US MOUTÉ NO	STATE ROAD NO.	ROOMARD	Section DOCOCO		SHEET ND.
				FLORIDA DEPARTMENT	ENT OF TRANSPORTATION	RTATION							OR ALR	מושאסטם	2000	9000	.1
	4 ∰	12		ATLANTIC BLVD->**-OCEAN BLVD	-	≪ ₩ 25 -	-	- 1S	-	<	16 16 16 16 16 16 16 16 16 16 16 16 16 1	- < T2 < T2	< III	- 15	-	-	< <u>15 H</u> ↓
ROADWAY	NE 161H A.032 NE 16 CT 4-095	902-1- H121 3.5 H121 3.5	NE 7814	S 12 3M		4-155 NE 52 2		2 fS 3M	-	2:339 -	- als-as	2:450 2:430 2:430 ME 35 ME 35 2:381	hE 3N Tha.a	2°52°5	-	-	#2"531 NE 10.
FEATURES		1212	H _{de} in	BSS-P and TRANSCO	G 3	**************************************	78 85 3N ≺	<u>696*</u> > ∢	8 8	655.2	GENT VAND	OVIE 2MAN OVIE 2MAN OVIE 2MAN OVIE 2MAN	El	209°5	ÇELYE	* E	GALT DCEAN
		16.20 - 47.00 10.20	43.0' - 43.0' 9.4 - 19.0' Million 74.1 - 19.0' Million 72.7.0' Call HEDI	81.0° - 40.0° 81.0° - 50.0° 81.1° - 10.0° 82.2° - 10.0° 82.2° - 10.0° 82.2° - 10.0° 83.2° - 10.0° 83		To.0" - 44.0" 4 - 12.0" EMP 7 11.0" C546.74 (ED 42.4.0" EMP (ED) 72.4.0" EMP (ED)	5 ^					90.D' - 48.0' 6 - 11.7' EDW 72.2.0' CBG SHLD! 62.2.0' CBG INSHLD!	_	-	-	-	<
Roadeur COMPOSITION	Rodowy Conference Conf		20 /60-4	-	-	-	-										
HOBIZDNIAL	HURIZONTAL ALIGNACHT HAS NOT BEEN FIELD VERIFIED	S NOT BEEM FIELD VERIFTED	A-130,7 mp 1051 %	051-05-				A-6D31'40"			A-4	A-2030*40* FI-5-378					
STRUCTURE																	
TOTAL												MEE REFERENCE SECTION IN HEADOUGH					
FULUE SEE	ON THE NATIONAL ANTENNAL								A description of the second of								
			1014	NSIDE CITY & URBA AUDERDALE-BY-SEA.	HŢ LAUDERDAL	II.		-			344 4	PIXINSIDE CITY & URBAN PIXINSIDE CITY & URBAN PIXEA RANCH LAXES. FORT LAUDERDALE	CITY & URBAN	Ì		OX INSIDE URBAN, 90X0UTSIDE CITY 1.XFORT LAUBERDALE	N. OALE
ROADWAY	~ ~	6,110	E TOP 19	MAL MALE MALE MALE MALE MALE MALE MALE M	2021814 3021814 3021814 3021814	BYA_ARUTAO	028-9 028-9 039-9 039-9 039-9	A SA-PZ COMERCIAL B NO WASE A SAE			ATS-1		- ,=		ecs-1	 -	
FEATURES		See 18 See 1 WO		712.3 BVA M.M.4 TS2.3		1 - 20.0' 3077 - 10.0' 3077 - 0 PTP PED	271.3 	200 A MANO W 4 6 6 9 9 6 6 9 9 9 6 6 9 9 9 9 9 9 9 9	EF BEVDD VAE	9 35	₽15.1 ≪	4-100 857.7 4-100 857.7 800 800 800 800	8 8	93% HYMCH F35	B£1.7	巨生	
_	78.0° - 38.40°-25.0° 78.0° - 38.40°-25.0° 58.80° - 580°-580° 68.90° - 580°-580° 68.90° - 580°-580° 68.90° - 580°-580° 68.90° - 580°-580° 68.90° - 580°-580° 68.90° - 580°-580° 68.90° - 580°-580° 68.90° - 580°-580° 68.90° - 580°-580° 68.90° - 580°-580° 68.90° - 580°-580° 68.90° - 580°-580° 68.90° - 580°-580° 68.90° - 580° 68	; ; ; ; ; ; ; ; ;	E-410	38.7 - 24.0 - 12.0 - 20	11.0 - 70	1-2-0 CMG SH4.D2	40.0' - 20.0'	5 .		-20, SHL02 - LT		42.0° - 22.0°		•	i «		
ROADMAT	Rougust D 28 /FC-2	-		110,0	-	N . B1	-	126-3	- 112 mg - 20 L		-	28 /FC -6		-			
	A-13017'16"		A+14001'21"	YORIZONTAL ALIGNAENT HAS NOT BEEN FIELD WERFFIED	S NOT BEEN FIELD YERIF	110		0.00									
MORIZONIAL ALIGNACHT	P1-6-031		F1×6.361														
CAM 19	Page 1																
5 034 xhibit 7 of 7																	
1601 2015 275	MINGH ARYERTAL ONLE																



86180000.dgn 2/22/2007 5:47:31 PM

ENTRANCE OO	SS AND				
BROWARD 86050100 SEABREST BLVV				\$0.900 ¥0.€	
SR-AIA	05 TO	8. (C. 1000) 10.		₹ 7 • **	
	# F	EST NOW HO		8.80 F/S	
ROAD INVENTORY	超高	T.W. Halles	SCITOR	చ్చి గిని	
AM OF		1886 G-14 1886 G	N 11 20 12 18 12 19 19 19 19 19 19 19 19 19 19 19 19 19	3 5 3 5	
	195.0	HOTE: HENZERFAL ALEMMENT MAS NOT MEN FIELD INVESTORIED		11 11	
STRAIGHT LINE STRAIGHTION HE HE STRAIGHTION HE STRA	ONE WAY SD, SEE BEDSOOD AND BEI BOOD FOR NB SECTIONS.	HOTE: HINIZONTAL ALIPA		# E # E	
FORT LAUDERDALE	ONE WAY SD, SEE BEO!	0 0 0 0 0 0 0 0 0 0 0 0 0 0 0 0 0 0 0		12 B 12 B	
OCCUPANT OF THE PROPERTY OF TH	7 1088 1	A 1 1 1 1 1 1 1 1 1 1 1 1 1 1 1 1 1 1 1	Tristiv walk n	G(8 8 8	2-6 2-6 3-7 3-7 3-7 3-7 3-7 3-7 3-7 3-7 3-7 3-7
ROADWAY	000.0 4 8 4 4 4 4 4 4 4 4 4 4 4 4 4 4 4 4 4	Reverse Community of the Community of th	HERICI CARLICALING ALIGNMENT ALIGNMENT ALIGNMENT OF ALIGNMENT OF ALIGNMENT A	ROADWAY FEATURES	Support of Difference of Diffe

SECTION NO: 86010, 81180,

86050, 86180

S.R. NO(S): A1A

COUNTY: BROWARD FM NO.(S): 22811.6, 41687.2 WPI NO.(S): 4110739, 4110882

EXHIBIT B

PROJECTS PENDING AGREEMENTS

Agency Installed Project:

State Road A1A from just south of the southbound A1A spur (M.P.2.964) (Section 86180000) to Sunrise Boulevard (M.P.3.342) (Section 8650000). Plan dated 6/1/07.

Department Installed Project:

State Road A1A from just south of N.E. 18th Street (M.P.4.270) to SR 816 (Oakland Park Blvd.) (M.P.5.381), (Section 86050) Plan dated 5/18/07, FM# 416872-1-58-01.

SECTION NO: 86010, 86050,

81180, 86180

S.R. NO(S): A1A

COUNTY: BROWARD FM NO.(S): 22811.6, 41687.2 WPI NO.(S): 4110739, 4110882

EXHIBIT C

MAINTENANCE PLAN

See Attached

Page 16 of 23

S:\OFEM\Landscape\MOA incinsives\SR A! A Incl MOA\Rev.(10-17-07)Final Draft Inclusive Ft. Laud.(SR A1A).doc

MAINTENANCE PLAN

Landscape Improvements

Project State Road No(s):

SR A1A

Project Limits:

From SR 5 (M.P.0.000) to Flamingo Dr. (M.P.6.410)

Maintaining Agency:

City of Fort Lauderdale

Date:

September 10, 2007

I. General Maintenance Requirements and Recommendations:

The purpose of a plan for landscape and irrigation maintenance practices is to allow the plant material on your project to thrive in a safe and vigorous manner while fulfilling their intended purpose and conserving our natural resources. Plantings shall be maintained to avoid potential roadway hazards and to provide required clear visibility, accessibility, clearance, and setbacks as set forth by Florida Department of Transportation (FDOT) governing standards and specifications: FDOT Design Standards, FDOT Plans Preparation Manual Vol. I, Chapter 2.11 and FDOT Standard Specifications for Road and Bridge Construction as amended by contract documents; and all other requirements set forth by the District 4 Operations Maintenance Engineer. The initial portion of the Maintenance Plan describes general maintenance requirements and recommendations. The concluding section is recommendations prepared by the Landscape Architect of Record specific to the attached approved plans.

Watering Requirements:

Watering is a critical concern regarding the maintenance of healthy plant material and for observing water conservation practices. The amount of water to apply at any one time varies with the weather, drainage conditions and water holding capacity of the soil. For plant materials that have been established, it is imperative that any mandated water restrictions be fully conformed to on FDOT roadways.

Proper watering techniques should provide even and thorough water dispersal to wet the entire root zone, but not saturate the soil or over-spray onto travel lanes.

Irrigation System:

The Agency shall ensure there are no roadway overspray or irrigation activities during daytime hours (most notably "rush hour" traffic periods). It is imperative the irrigation controller is properly set to run early enough that the watering process will be entirely completed before high traffic periods as well as adhere to mandated water restrictions. To ensure water conservation, the Agency shall monitor the system for water leaks and the rain sensors to ensure they are functioning properly so that the system shuts down when there is sufficient rainfall.

Integrated Plant Management:

An assessment of each planting area's soil is recommended to periodically determine the nutrient levels needed to sustain healthy, vigorous plant growth.

Page 1 of 5

13. 12001

Palms, shrubs, trees and turf areas should be fertilized in such a manner and frequency to ensure that the plant material remains healthy and vigorously growing. Establishment of an integrated plant management program is encouraged to ensure healthy plants which are free of disease and pests.

Mulching:

Mulch planting beds in such a manner as to: prevent weed growth; retain moisture to the plants; protect against soil erosion and nutrient loss; maintain a more uniform soil temperature; and improve the appearance of the planting beds. Avoid mulch mounded up on the trunks of trees, palms, and the base of shrubs to encourage air movement in this area which aids in lowering disease susceptibility. Cypress mulch is prohibited on state right of way.

Pruning:

All pruning, and the associated safety criteria, shall be performed according to American National Standard Institute ANSI A300 standards and shall be supervised by an International Society of Arboriculture (ISA) Certified Arborist. Pruning shall be carried out with the health and natural growth of plant materials in mind, and to specific pruning heights maintaining clear visibility for motorists, and vertical clearance for pedestrian, bicyclist, and truck traffic where applicable. Visibility windows must be maintained free of view obstructions and all trees and palms (with particular attention to fronds and fruit) maintained to prevent potential roadway hazards. The specific pruning heights are determined by understanding the designer's intent when selecting and placing the plants. The intended mature maintained height and spread of plants should be noted on the planting plans. (See Specific Requirements and Recommendations per Approved Landscape & Irrigation Design for these guidelines).

Staking and Guying:

All staking materials, except for replacements, are removed by the completion of FDOT warranty period or at one year (whichever comes first). Any subsequent staking and guying activities by the Agency must adhere to *FDOT Design Standards* guidelines (See Index 544). The Agency shall closely monitor staking and guying attachment materials so that they are securely fastened to avoid potential roadway hazards.

Turf Mowing:

All grassed areas are to be mowed and trimmed with sufficient frequency to maintain a deep, healthy root system while providing a neat and clean appearance to the urban landscape.

Litter Control:

The project site shall remain as litter free as practicable. It is recommended to recycle this litter to avoid unnecessary waste by its reuse.

Weeding/Herbicide:

All planting areas shall be maintained as weed free as practicable enlisting integrated pest management practices in areas specified on the plans and by maintaining proper mulch levels. Extreme care is recommended if using a chemical herbicide to avoid overspray onto plant materials. Any damage resulting from overspray is the applicator's responsibility to restore the plantings to the approved plans.

Plant Replacement:

Plant replacement shall be the same species and specification as the approved plan. Only plants graded Florida #1 per the Florida Department of Agriculture and Consumers Services, Grades and Standards for Nursery Plants is permitted on FDOT roadways. Should it become necessary to change the species, a general use permit is required from FDOT for approval by the FDOT District Landscape Architect.

Hardscape (Specialty Surfacing):

All specialty pavers and tree grates shall be maintained in such a manner as to prevent any potential tripping hazards and protect damage to the pavers and tree grates. Final surface tolerance from grade elevations shall, at a minimum, meet the most current Interlocking Concrete Pavement Institute (ICPI), Section 23 14 13 Interlocking Concrete Pavers, Part 3.05. If the pavers or tree grates become damaged they shall be replaced with the same type and specification as the approved plan.

Hardscape (Non-Standard Travelway Surfacing):

It shall be the responsibility of the AGENCY to restore an unacceptable ride condition of the roadway, including asphalt pavement, caused or contributed by the installation or failure of non-standard surfacing, and/or the header curb, on the Department of Transportation right-of-way within the limits of this Agreement. Pavement restoration areas or "patches" will have a minimum length of 10-ft, measured from the edge of the header curb, and a width to cover full lanes for each lane affected by the restoration.

Pavement restoration will be performed in accordance with the latest edition of the DEPARTMENT'S Standard Specifications for Road and Bridge Construction, and the DEPARTMENT'S Design Standards.

It shall be the responsibility of the AGENCY to maintain all signs located within a non-standard surfacing area. Such maintenance to be provided by the AGENCY shall include repair and replace of the sign panel, post and base.

The AGENCY will be responsible to grade and sod any disturbed areas, repair or replace damage pavement, signs, sidewalk, pull boxes, curb, gutter, and drainage structures, caused by maintenance operation to the wall.

All work performed shall be in accordance with the latest edition of the DEPARTMENT'S Standard Specifications for Road and Bridge Construction, and the DEPARTMENT'S Design Standards.

Hardscape (Decorative Free Standing Wall Maintenance):

The AGENCY agrees to continue to put plywood across the openings of the decorative free standing wall located along the east side of SR-A1A, from Sunrise Blvd to NE 18th Street whenever a storm approaches.

Hardscape (Landscape Accent Lighting)

Landscape accent lighting shall be maintained in such a manner as to prolong the life of the lighting fixture and prevent potential safety hazards. If the lighting fixtures and their system become damaged, they shall be replaced with the same type and specification as the approved plan.

15:40° = 15

Page 3 of 5

11.9 - 2 17

Maintenance Traffic Control

Reference the FDOT website regarding the selection of the proper traffic control requirements to be provided during routine maintenance and / or new installations of this DOT roadway.

Website: Series 600 Traffic Control through Work Zones http://www.dot.state.fl.us/rddesign/DesignStandards/Standards.htm

II. Specific Site Maintenance Requirements and Recommendations:

The Coconut Palms shall be kept fruit free year round to prevent potential safety hazards. The understory plant materials selected for use within the restricted planting areas (Limits of Clear Sight) of the medians are to be maintained at a height in compliance with FDOT Design Standards Index 546, Page 6 of 6, Window Detail.

REFERENCES

American National Standard (ANSI) A300, Tree Care Operations = Trees, Shrub, and Other Woody Plant Maintenance - Standard Practices (Pruning) available for purchase @ http://webstore.ansi.org/ansidocstore/find.asp?

Florida Department of Agriculture, Florida Grades and Standards for Nursery Stock http://www.doacs.state.fl.us/pi/plantinsp/publications.html

Florida Department of Transportation, 2006 FDOT Design Standards Landscape Installation http://www.dot.state.fl.us/rddesign/rd/RTDS/06/544.pdf

Florida Department of Transportation, 2006 FDOT Sight Distance at Intersections http://www.dot.state.fl.us/rddesign/rd/RTDS/06/546.pdf

Florida Department of Transportation, FDOT *Plans Preparation Manual Vol. I, Chapter 2.11* (PPM) http://www.co.palm-beach.fl.us/mpo/library/fdot/fdot design.htm

Florida Department of Transportation, FDOT Standard Specifications for Road and Bridge Construction, Section 580-Landscape Installation http://www.dot.state.fl.us/specificationsoffice/July06WB/5800000SS.pdf

Florida Department of Transportation, Landscape Architecture Website http://www.dot.state.fl.us/emo/beauty/FLA.htm

Interlocking Concrete Pavement Institute (ICPI) http://www.icpi.org/ http://www.fisstate.org

International Society of Arboriculture (ISA) www.isa-arbor.com

Manual on Uniform Traffic Control Devices http://www.mutcd.fhwa.dot.gov

Florida Irrigation Society http://www.fisstate.org

Florida Accessibility Code http://www.dca.state.fl.us/fbc/information/accessibility.htm

Guide to Roadside Mowing and Guide to Turf Management available for purchase @ http://infonet.dot.state.fl.us/SupportServicesOffice/plist.htm

FDOT/EAH Page 5 of 5 10/17/2007

SECTION NO: 86010, 86050,

81180, 86180

S.R. NO(S): **A1A**

COUNTY: BROWARD FM NO.(S): 22811.6, 41687.2

WPI NO.(S): 4110739, 4110882

EXHIBIT D

NON STANDARD SURFACES ON DOT TRAVELWAY (Includes only surfaces on A1A; does not include any side streets)

- 1. At Intersection of US-1 and S.E. 17th Street Paver crosswalk (all sides) Section 86180, SLD milepost 0.000
- 2. At S.E. 10th Avenue Paver crosswalks (2) Section 86180, SLD milepost 0.253
- 3. At S.E. 5th Street Paver crosswalk (2) Section 86180, SLD milepost 2.649
- 4. At Cortez Street Paver crosswalks (2) Section 86050, SLD milepost 2.210
- 5. Near Seville Street Paver crosswalks (2) Section 86050, SLD milepost 2.497
- 6. Under the pedestrian overpass Paver crosswalks (1) Section 86050, SLD milepost 2.600 (est.)
- 7. Near Sebastian Street Paver crosswalks (2) Section 86050, SLD milepost 2.500 (est.)
- 8. At Bayshore Street Paver crosswalks (2) Section 86050, SLD milepost 2.644

Page 17 of 23

S:\OPEM\Landscape\MCA, inclusives\SR A1A incl MOA\Rev.(10-17-07)Final Draft Inclusive Ft. Laud.(SR A1A).doc

- 9. At Riomar Street Paver crosswalks (2) Section 86050, SLD milepost 2.716
- 10. At Terramar Street Paver crosswalk (2) Section 86050, SLD milepost 2.862
- 11. At Vistamar Street Paver crosswalks (2) Section 86050, SLD milepost 3.008
- 12. At N.E. 9th Street Paver crosswalks (2) Section 86050, SLD milepost 3.254
- 13. At Sunrise Blvd. Paver crosswalk (1) Section 86050, SLD milepost 3.325
- 14. At N.E. 14th Court Paver crosswalk (1) Section 86050, SLD milepost 3.875
- 15. At N.E. 16th Court Paver crosswalk (1) Section 86050, SLD milepost 4.095
- 16. At Castillo Street Paver crosswalks (2) Section 86050, SLD milepost 2.325 (south bound side only)

SECTION NO: 86010, 86050,

81180, 86180

S.R. NO(S): A1A

COUNTY: BROWARD FM NO.(S): 22811.6, 41687.2 WPI NO.(S): 4110739, 4110882

EXHIBIT E

EXISTING PROJECT AGREEMENTS AND LEASE AGREEMENT DESCRIPTIONS

The following agreements have been executed for projects that have been installed, in accordance with the plans and specifications attached hereto and incorporated herein but not exclusive to the following agreement descriptions:

AGREEMENTS SUPERSEDED BY THIS AGREEMENT

6/7/02 State Road A-1-A (17th Street Causeway) from SR 5 (US 1) (M.P. 0.000) to Eisenhower (M.P.0.765)(Section 86180) Contract No. AL907, FM#2228116-1-52-01, landscape and irrigation within the median and areas outside the travel way to the right of way line, excluding sidewalk and crosswalks unless constructed with other than concrete or asphalt at the Agency's request. Resolution No. 02-66 (4/23/02).

1/14/00 State Road A-1-A from the Mercedes River Bridge (M.P. 1.520) to Seabreeze Boulevard (M.P. 2.611) FIN No. 22811615201, all landscape/turfed areas and areas covered with interlocking pavers or similar type surfacing (hardscape) within the median and areas within the travel way to the right of way line, including paver sidewalk, paver crosswalks, paver intersections and all paver header curbs on Department of Transportation right-of-way within the limits of the Project. Resolution No. 99-175 (12/7/99).

3/17/97 State Road A-1-A from NE 9th Street (M.P. 3.254) to NE 19th Court (M.P. 4.343) State Project No. 86180-3522, W.P.I. 4110882, Contract No. AD719, all landscaped/turfed areas, areas covered with interlocking pavers or similar type surfacing (hardscape) and the graffiti coating/aesthetics of the concrete wall. Resolution No. 96-161 (10/1/96).

Page 19 of 23

S:\OPEM\Landscape\MOA Inclusives\SR A1A Incl MOA\Rev.(10-17-07)Final Draft Inclusive Ft. Laud.(SR A1A).doc

AGREEMENTS EXCEPTED OUT OF THIS AGREEMENT

4/12/02 Airspace Agreement. Lease of underdeck areas of the E. Clay Shaw Bridge (17th St. Causeway Bridge for the purpose of: Access, parking and a "park-like" area. Resolution No. 02-47. (3/19/02)

Lease Addendum: 4/12/07. 4/12/2002. Airspace Agreement Addendum: Lessee shall be responsible for any and all maintenance from the outer edge of the right of way for:

- D4 Highway Beautification Grant and MMOA (DSF) (see below)
- Underdeck parking
- Graffiti removal from structures
- Lighting per D4 JPA for Highway Lighting (Municipal). Resolution No. 97-35.
- Parking resurfacing

4/25/05 Lease Agreement. State Road A-1-A from Bahia Mar (M.P. 0.926) to Bayshore (M.P.2.644) Project #F-5320.Lease agreement with a maintenance requirement for permitting café tables and incidental related activities. Sidewalk cafes are restricted to the sidewalk area abutting the boundary lines of the property on which the restaurant owned by the applicant is located. Resolution No. 05-35 (4/1/05).

Lease Addendum: 4/25/2005. Landscape and other architectural enhancements: Landscape, sidewalks, pavers, and other non-standard decorative aesthetic features.

8/14/97 DISTRICT FOUR (4) HIGHWAY BEAUTIFICATION GRANT AND MAINTENANCE MEMORANDUM OF AGREEMENT (DSF). State Road A-1-A from Eisenhower Blvd. (M.P. 0.765) to the Mercedes River Bridge (M.P. 1.497) State Project No. 86180-3522, all landscaped/turfed areas and areas covered with interlocking pavers, electrical power for the landscape/hardscape lighting, water for the irrigation system, and the graffiti coating/aesthetics of: the hardscape elements on Department of Transportation right-of-way within the limits of the project: landscaping; landscape irrigation; landscape lighting; brick pavers; decorative concrete block walls; two decorative bus shelters; two pedestrian stairways adjacent to the west bridge abutment (including gazebos); two gazebos adjacent to the west bank of the Intracoastal Waterway; the paved parking facilities beneath the deck of the proposed bridge. Resolution No. 97-37 (2/18/97).

SECTION NO: 86010, 86050,

81180, 86180

S.R. NO(S): A1A

COUNTY: BROWARD FM NO.(S): 22811.6, 41687.2 WPI NO.(S): 4110739, 4110882

EXHIBIT F

PENDING DEPARTMENT PROJECT'S LANDSCAPE IMPROVEMENT PLANS

Please see attached plans by: Gentile, Holloway & O'Mahoney

Dated: 7/3/07

DEPARTMENT OF TRANSPORTATION STATE OF FLORIDA

CONTRACT PLANS

FINANCIAL PROJECT ID 416872-1-52-01 STATE ROAD NO. AIA (OCEAN BLVD) BROWARD COUNTY (86050) (FEDERAL FUNDS)

LANDSCAPE PLANS

KEY SHEET
TABULATON OF QUANTITIES
LANDSCAPE NOTES
LANDSCAPE NOTES
LANDSCAPE NOTES
LANDSCAPE NOTES
LANDSCAPE NOTES
LANDSCAPE NOTES
IRRIGATION DETAILS
THEE PERMIT PLANS

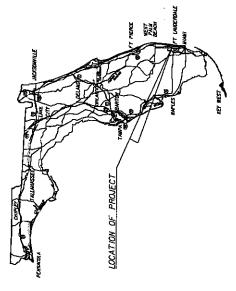
10-1 10-2 - 10-3 10-4 - 10-15 10-16 - 10-17 10-18 10-19 10-20 - 10-33

NDEX OF LANDSCAPE PLANS

SHEET DESCRIPTION

SHEET NO.

LANDSCAPE PLANS



LANDSCAPE SHOP DRAWINGS TO BE SUBULITED TO: JASON LITTERIKY, ASLA GENTILE, HOLLWAY, O'WHONEY, & ASSOC. JOST COMMERCE LAME, SUITE DO! SOF COMPERCE LAME, SUITE DO! SOF-SPS - SPS - SP

PLAKS PREPARED BY:
GENTILE, PASA LUDODOSO
GENTILE, PASA LUDODOSO
GENTILE, PASA LUDODOSO
SAME PER PER PASA
AMERICA LANS SALIA BOLISTS-3987 FAX
AMERICA LANS SALIA BOLISTS-3860 FAX
AMERICA TO SALIA BOLISTS WAS LUDODOS
GENTIFICATION OF AUTOMORATION NO. LODODO
GENTIFICATION OF AUTOMORATION NO. LODODOS
GENTIFICATION OF AUTOMORATION NO. LODODOS
GENTIFICATION OF AUTOMORATION NO. LODODOS
GENTIFICATION NO. 1. FROM 1991.

NOTE: THE SCALE OF THESE PLANS MAY HAVE CHANGED DUE TO REPRODUCTION.

DATE OF SHEET REVISIONS

REALAND COOKERS

LANDSCAPE PLANS
LANDSCAPE
APPRILEE OF MERMIN: GEOMIC S., GENTRE, FASLA

SMEET 1-07 FISTAL 8

FDOT PROJECT MANAGER: BING WANG, PE

APPLEABLE DESIGN STANDARS WOOLFEATDNS: 0701/08 For Dosign Standards modifications go to the following Web site: Attac/www.dol.states/tadesign/Design/20Standards/Standards.htm

N.AS	DESCRIPTION	SIZE	UNIT			I 1	SHEET WIMBERS	:			TOTAL		GRAWD TOTAL	REF.
	DEBLOOMMENT TUDE (CT. MONETURE, SELBOTEMIII		14	Hé	PLAN FINAL	PLAN	FINAL F	PLAN FINAL	A,	N FINAL I	PLAN FINAL	PLA	FINAL	
Ш	PERFUNDANCE TORO (S). AUSUSTINE FLUITIANT		in in					$\frac{1}{1}$			48			
BAR	SMALL PLANTS SEA OXEYE DAISY (BORNICHIA ARBONESCENS) BEACH SUNFLOWER (HELIANTHUS DEBILIS)	#1, IZ" O.A., IZ" O.C., FULL AND THICK	EA		8	26	+	26		+	zro			
Ш	+	1 1									\parallel			
7	LIGUSTRUM TREE (LIGUSTRUM LUCIDIUM)	8'X8' SPD., MULTI THUNK, 3' C.T.	EA			2	-	8		Ī	*			
8	LINE DAK IQUERCUS VIRGINIANA	20' 0.A., KV' SPD., B&B	EA !								1			
ž 🕺	JABAL FALM (SMOAL FALME) (U) NONTGOMERY PALM (VEITCHIA MONTGOMERYANA)	12' C.T.	EA 3		4	-		+	'n		12			
Ц	IBBNATON SYSTEM		5/											
\perp	#1.00 TOTAL				-	-	-			Ť				
													-	
			+			-		+		Ť				
L	NOTE:							-		T				
	SHEETS LD-7 THROUGH LD-13													
\perp	ARE THE ONLY SHEETS WITH LANDSCAPING		1		1	-		+		Ī				
	SHEETS 1D-23 AND 1D-24 ARE THE ONLY													
	SHEETS WITH IRRIGATION													
							\dagger	+				-		
								\parallel						
					+			1	Ţ		1			
					-					Ī				
			+	1	+			+		Ť				
			-		-	-		<u> </u>		Ť				
			+	-	+	1	+	+	I	Ť				
L								 -						
							\parallel							
			+	-				+	1	Ť	-	-		
Ш														
			+				-	+		Ť				
Ш														
			-				1			Ì		-		
						-		-		Ī		;		
П												: :		
							-							
				1	-] -						٦		
	DESCRIPTION REVISIONS DATE BY	DESCRIPTION GEORGE 6. GENTLE, PASA LACORDOSO Gentle Holloway C'Mahoney	C'Mahone		STATE OF FLORIDA DEPARTHENT OF TRANSPORTATION	STATE OF FLOREDA	RTATION							SHEET
		A A B B B B B B B B B B B B B B B B B B	1-575-9557	ROAD M	COUNTY	Y FI	FINANCIAL PROJECT	g	TI TO VI	A TYON	TABIL ATION OF ALLANDER	A A TOTAL STATE		
		NICHOLD DE COLOR OF STATES	ACT ASSTRUCTOR COL	-		H	areason, modern	2	ADOL	A 70 1 1		77777	_	

CAM 15-0346 Exhibit 2 Page 33 of 75

	REF.				OTICE: THE OFFICIAL RECORD OF THIS SHEET IS THE ELECTRONIC FILE SIGNED AND SEALED UNDER SULE GIGIO-II.ON, F.A.C.	
	R. R.	$\neg \neg$				SHEET NO. LD-3
	GRAND	V FINAL				TES
		PLAW 773	450			NTIT
	¥8;	FINAL				OUA
	TOTAL	PLAN 725	081	4 10 10		V OF
		FINAL				17707
		PLAW				TABULATION OF QUANTITIES
		FINAL				TA
Si		PLAW				10-0;
ITI	UNINERS	FINAL				IDA FIRMULAL PROJECT ID 416872-1-52-01
NT	SHEET NUMBERS	PLAN F.	90/			RANSPOR RANSPOR
204		FINAL				STATE OF T WENT OF T COUNTY BROWARD
JF (PLAN F	20	2 2 8		EPART
TABULATION OF QUANTITIES		LD-12				SR Al.
		PLAN 255	60	0 - 0		oney
	UNIT	ķ	EA	EA EA EA EA EA		Gentrale Holloway O'Mahoney Centrale Holloway O'Mahoney and carried Holloway O'Mahoney and carried Holloway O'Mahoney series are carried Holloway O'Mahoney and present the series are series and series are series and series at the series are series and series are series are series and series are series are series are series and series are s
AB			HCK			DWay Inc. 56-
B			#, 12" 0.4., 18" 0.C., FULL AND THICK #, 12" SPD., 18" 0.C., FULL AND THICK	7.7.7		He Hol
JA P	SIZE		0.C., FUL	B'XB' SPD., WULTI TRUNK, 20' O.A., K' SPD., BRB 12-18' C.T., SLCK TRUNK 12' C.T.		Gentre
Say			5PD., 18"	BY SPD., WULTI TRUMK BO' O.A., NO SPD., BRB IZ-IS' C.T., SLCK TRUMK IZ' C.T.		
LANDSCAP			#1, 12"	8'x8' SF 20' 0.A. 12-18' C		DESCRIPTION
						DESCO.
		(.#	ENSJ	YAVA	AMM.	
8		FLORITA	ABORESC DEBILIS	UCIDIUM) ON TGOME!	LAMDSCA	66 (a)
	DESCRIPTION	PERFORMANCE TURE (ST. AUGUSTINE 'FLORITAN')	SMALL PLANTS SEA ONEYE DAISY IBORRICHIA ARBORESZENS) BEACH SUNFLONER (HELJANTHUS DEBILIS)	LANGE PLANTS LIGISTRUM TREE ILLOUSTRUM LUCIDIUM) LIVE OM GREEROUS VIRGINIAMA) SABAL PALM ISABAL PALMETTOU MONTGOWERT PALM IVETCHIA MONTGOMERTANA) IRRICATION SYSTEM	SHEETS LD-7 THROUGH LD-13 SHEETS LD-23 AND LD-24 ARE THE ONLY SHEETS WITH IRHIOATION	REVISIONS DATE BY
	DESCI	TURF IST.	S MISY (BO)	S REE (LIG ERCUS VI (SABAL P PAUM (VE PAUM (VE	ILY SHEE	M. 80
		ORWANCE	OXEYE I	LARGE PLANTS LINGSTRUM TREE IL LINGSTRUM TREE IL LING OAK (QUERCUS MONTGOMERY FALM I MANTGOMERY PALM I MRICATION SYSTEM	WOTE: SHEETS LD-7 THROUGH L ARE THE ONLY SHEETS WITH HRIGATION SHEETS WITH HRIGATION	DE SCRIPT KON
	#/JS	\rightarrow	BAR SEA HDE BEA	┈╎╫╫╏╏╏╏	NO. S.	0.53
				77 AS 32-		
	FAY	570-1-2	580-1-1	530-1-2		DATE
	L	$\perp \perp \perp$		<u></u>	<u> </u>	19

GENERAL NOTES

- THE LOCATION OF PLANTS, AS SHOWN ON THESE PLANS ARE APPROXIMATE. THE FINAL LOCATIONS MAY BE ASSUSSED TO ACCOUNDUATE LINFORECEN FIELD COMPITIONS, TO CAMPLY WITH SAFETT SETBACKS, OR AS OTHERWISE DIRECTED ON A PAPROXED BY THE ENGINEER THE COMPILATION SHALL FLUG ALL PROPOSED TREE BY THE ENGINEER AND FOR HIS OF HER APPROALL PRICE TO PLANTING.
- 2. ABOVE AND BELOW GROUND UTILITIES SHALL BE VERHELD AND
 LUCATED BY THE LANGSCAPE CONTRACTOR PROBABILITY OF THE WAINTABLE, THE
 CONTRACTOR SHALL EXAMINE THEM AND BRING AN AND ALL CONFLICTS
 TO THE ATTENTION OF THE PROBLECT BROWNERS, WHO SHALL CONDUNATE
 THE RECESSAR ADMISTMENTS WITH THE UTILITY PROVIDER.
 WHEN WORKING IN A PACEA WHERE KNAWN UTILITIES EVELY UTILITY
 COMPANIES. THE CONTRACTOR HAS THE OPTION TO CONTRACT SUBSHINE STATE ONE
 CALL OF FURBOR, NE. AT 1-800-272—470 TO SCHEDULE LOCATONS
 WHEN NECESSARY NOT EXISTING UTILITIES.

	CONTACT PERSON	MIKE POSTEN	WYLIE KYNARD	LEONARD MAXWELL-NEWBOLD	JUDITH ANN WICHAU	ALEX ROCHE	JON STAHL	HANK KOORWSTA	SPENSER STOLESON
3. UTILITY OWNERS:	COMPANIES	BELLSOUTH	FP&L	COMCAST	BROWARD COUNTY DES - TRAFFEC	PEOPLES (GAS) - FT. LAUD	CITY OF FT. LAUDERDALE	BROWARD COUNTY TRAFFIC	BROWARD COUNTY WASS TRANSIT

TELEPHONE MOS.

954-723-2540 954-321-2052 954-534-7380 954-847-2644

> ATTENTRON: GENE DEMPSEY 1350 W. BROWARD BLVD. FT. LAUDERDALE, FLORIDA 33312 CITY OF FT. LAUDERDALE MAINTAINING AUTHORITY; (954) 878-5785

- CONTRACTOR SHALL BE RESPONSIBLE FOR THE LOCATION OF ALL UTILITIES PRIOR TO EXCANATION. REFER TO ROADNAY PLANS GENERAL NOTES) FOR A LISTING OF ALL KNOMI UTILITIES IN THE AREA.
- ALL LANDSCAPE BEDS SHALL RECIENTE A UNIFORMLY APPLIED WUICH MATERIAL TO A WHIMUN THICKNESS OF 3" OVER THE ENTIRE PLANT BED, (EXCEPT WITHIN 6" OF PLANT TRUNKS).
- 5. NO PLANT SUBSTITUTIONS WILL BE WADE WITHOUT WRITTEN APPROVAL FROM THE ENGINEER.
- 6. DESIGN SPEED: 35 MPH.
- CONTRACTOR RESPONSIBLE FOR MISURING ALL EXISTING LANDSCAPING AND IRRIBATION IS WANTAINED IN GOOD HEALTH AND CONDITION DURING CONSITRICTION, ALL EXISTING TREES SHALL BE PROTECTED FER INDEK \$44.

	ING REWARKS	. MATCHED HTS.	FULL & THICK	SLICK TRUMK	WATCHED HTS.	18" O.C. FULL AND THICK	18" O.C. FULL AND THICK
	D SPACING	A.S.	A.S.	A.S.	A.S.	.89:	20
	MAX. MAINTAINED	N/A	N/A	H/A	H/A	N/A	K/A
EDVIE	PAY SIZE	LARGE	LARGE	J9H47	LARGE	TTV#S	SWALL
PLANT SCHEDULE	INSTALLED SIZE	B'XB' SPD.	20, 0.4.	12-18' C.T.	12' C.T.	** 12" 0A.	#, 12" SPD.
	COMMON NAME	TREE LIGUSTRUM	LIVE DAK	SABAL PALM	HOWTGOWERY PALM	SEA OXEYE DAIST	BEACH SUNFLOWER
	GTY. BOTANICAL NAWE	MONGIOTH MONITORIN	QUERCUS VIRGINIANA	SABAL PALMETTO	VEITCHIA MONTGOWERY ANA	BORRICHIA ARBORESCENS	HIAHELIANTHUS DEBILIS
		%	4	82	. 89	450	001
	SYW.	π	QV.	ďS	#A	BAR	Зан

PAY ITEM NOTES:

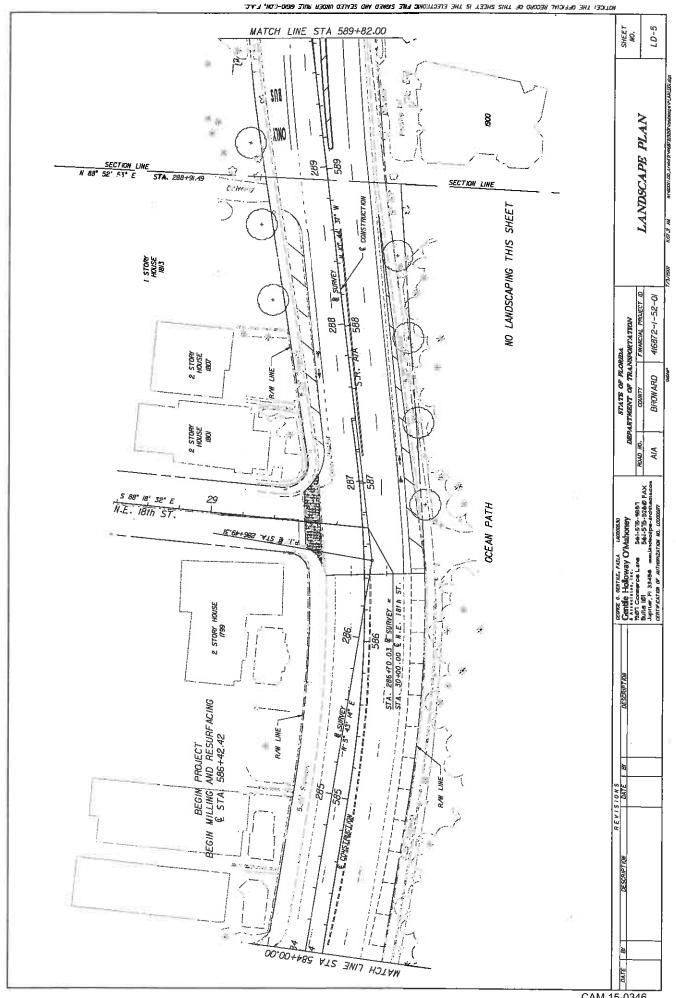
954-453-0811 954-828-7830 954-847-2611

354-357-8392

- STO-1-2 PERFORMANCE TURF; SOD SHALL BE ST. AUGUSTINE 'FLORITAM'
- ESTABLISHMENT PERMOD. ALSO INCLIDES THE COST FOR TEMPORARY WATERING AND TREE PROTECTION IPER INDEX 5441 OF EXISTING 580-1-1, 580-1-2, INCLUDES ALL LABOR, WATERIALS, EQUIPTWENT AND INCIDENTALS FOR THE COMPLETE INSTALLATION OF PLANT IN ACCARDANCE WITH SPECIFICATIONS AND FDOT INDEX 4544 INCLIDING, BUT NOT LIMITED TO, PLANT, FINISH SOIL LAYER, UNSUITABLE SOIL MENOVAL, SPECIAL BED PREPARATION, STAKING, WULCH, FERTILIZER, HAND WATERING, GUARANTEE AND WAINTENANCE DURING TREES DURING CONSTRUCTION.
- 590-70 INCLUDES ALL LABOR, WATERIALS, EQUIPWENT AND INCIDENTALS FOR THE COMPLETE INSTALLATION OF AUTOMATIC IRRIBATION VALVES, RAM SEKSORS, MRNGATKW HEADS, NOZZLES, FITTNÓS, PIPES, ELECTRICAL & MRNGATKW SLEEVES, DIRECTKOMAL DRILLMG, PULL WIRES, EMS MARKERS, CONTROLLERS, CLOCKS, BACKFILLING, DEBRIS REWOYAL, SYSTEM TESTING, NOT. THIS PAY ITEM ALSO SPECIFICATIONS. INCLUDES THE COST OF ALL SYSTEM COMPONENTS AND INSTALLATION INCLUDING, BUT NOT LIMITED TO SYSTEM BY WEAKS OF OPEN TRENCHING AS SPECIFIED IN THESE PLANS AND THE GOVERNING INCLUDES THE COST 💇 ALL REQUIRED PERMITS TO PERFORM THIS WORK.

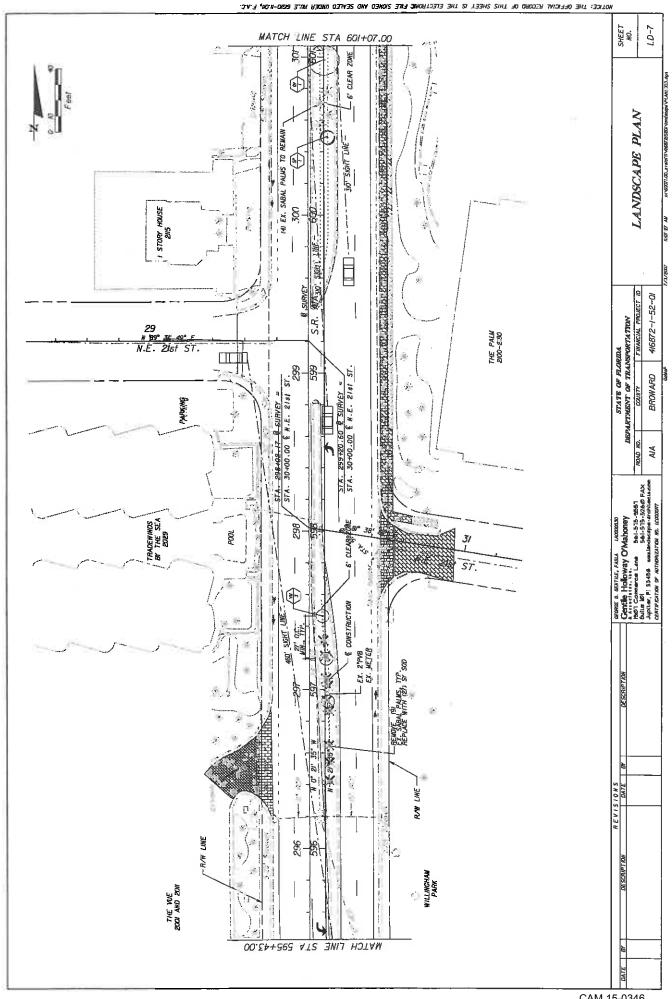
				I A NIDSCA DR NOTES			77.57.2007 \$1:07.03 AV AY 60007.00_sreleft? 4867.2520 Variance apprilitely days
	-	TOTAL STATE	NSPORTATION	COUNTY FINANCIAL PROJECT ID	410070 1 60 01	10-25-1-2/001#	2/2/2
		STATE OF FLORIDA	DEPARTMENT OF TRANSPORTATION			DANAMONG.	GabiaP
				ROAD NO.	V 77 77	27 LC	
	GEORGE B. GENTILE, FASLA LADBOOSSO	Contile Hollower O'Mahanas	A Assessing I TONOWAY O MICH	MOT COMMERCE LANE 564-575-9537	SUITE AN SHEEP FAX SUITER, FL 33459 INVWLANDSCAPE-AACHITECTS, COM	CERTIFICATION OF AUTHORIZATION NO. LOSGOOTT	
		DESCRIPTION					
	S *	TE BY		_	_		
	REVISION	DESCRIPTION DA					
		. By		_		-	
1	5	ā -()3	46	3	_	
í o	X۱	ni	bii	t 2	2		

SHEET NO. 10-4

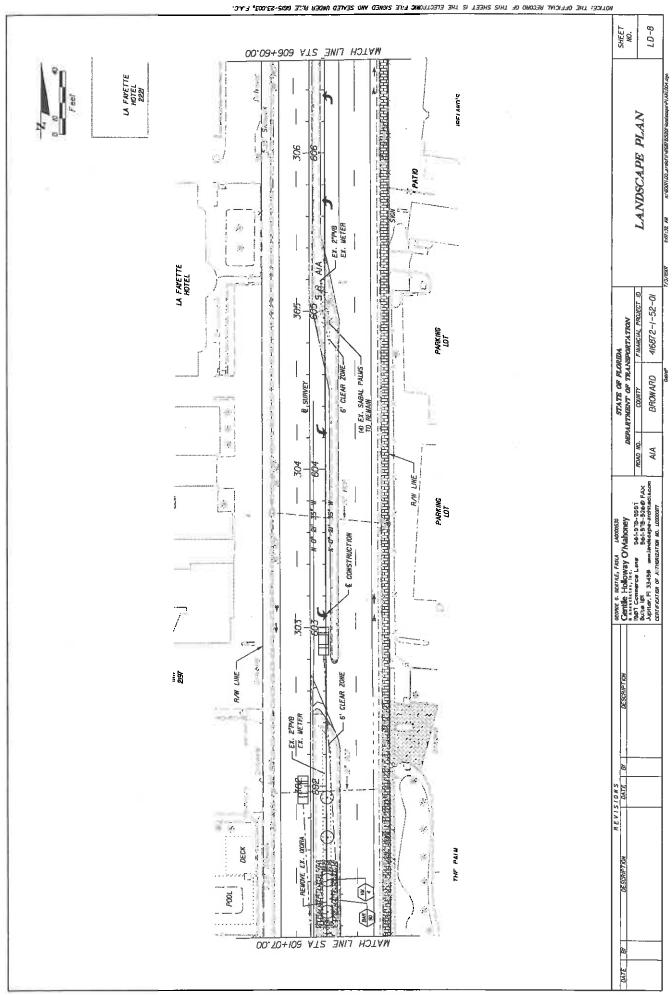


CAM 15-0346 Exhibit 2 Page 36 of 75

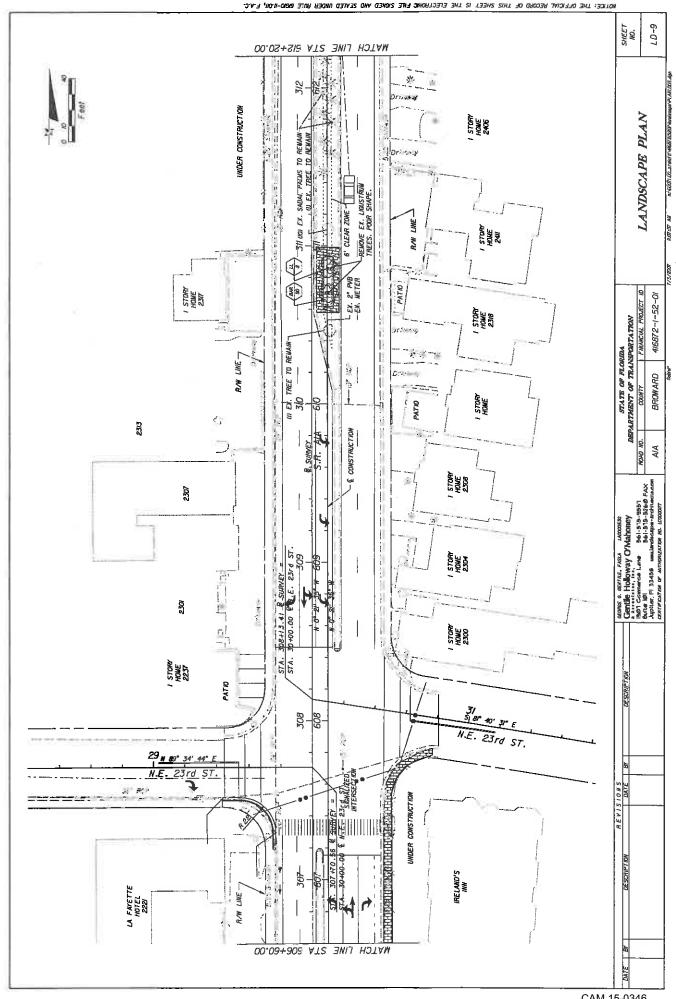
CAM 15-0346 Exhibit 2 Page 37 of 75



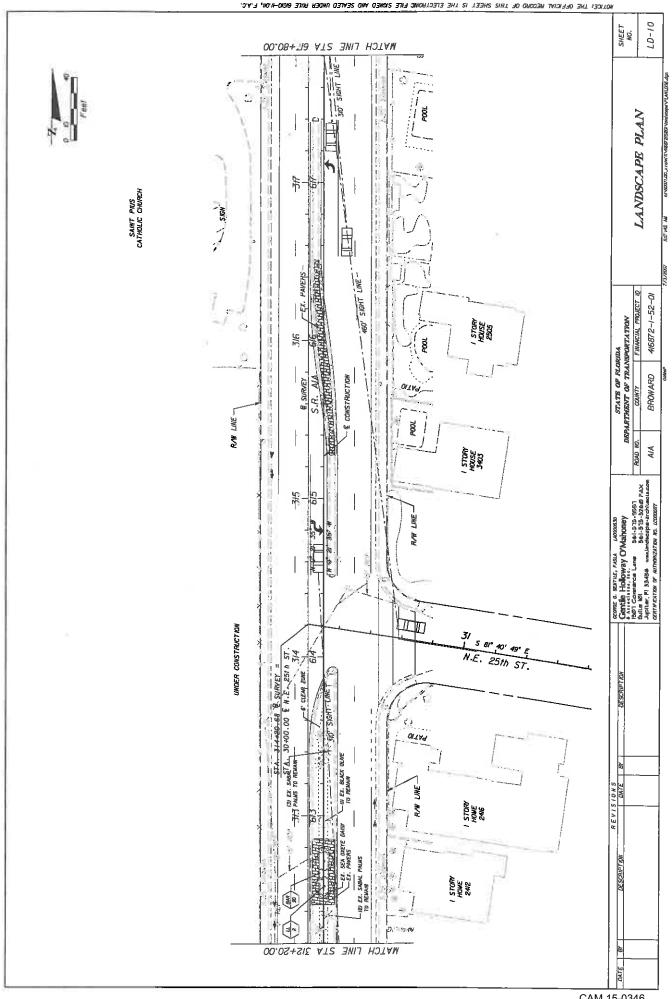
CAM 15-0346 Exhibit 2 Page 38 of 75



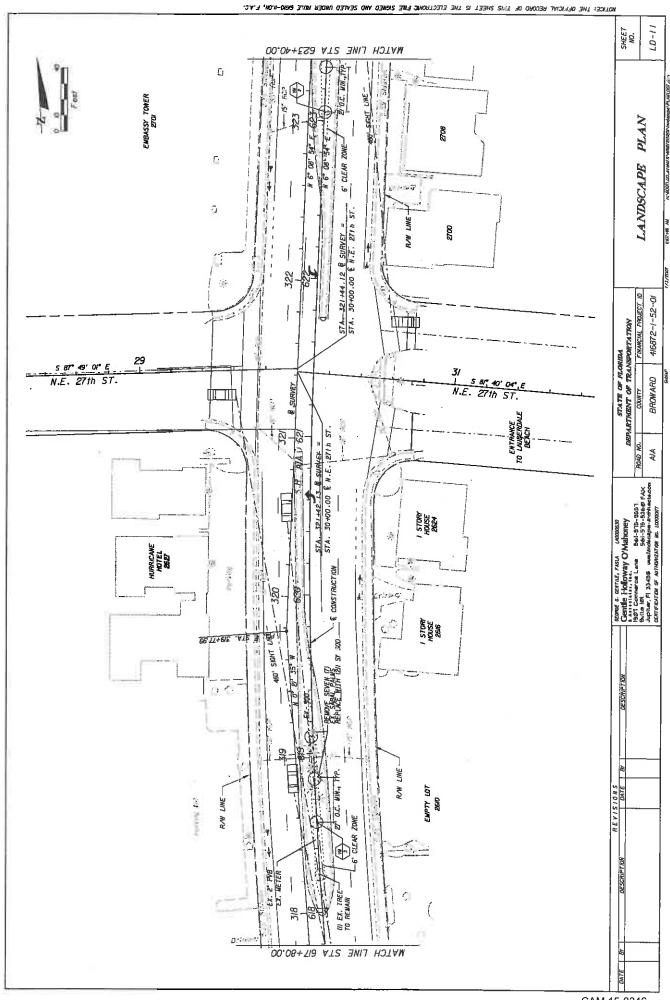
CAM 15-0346 Exhibit 2 Page 39 of 75



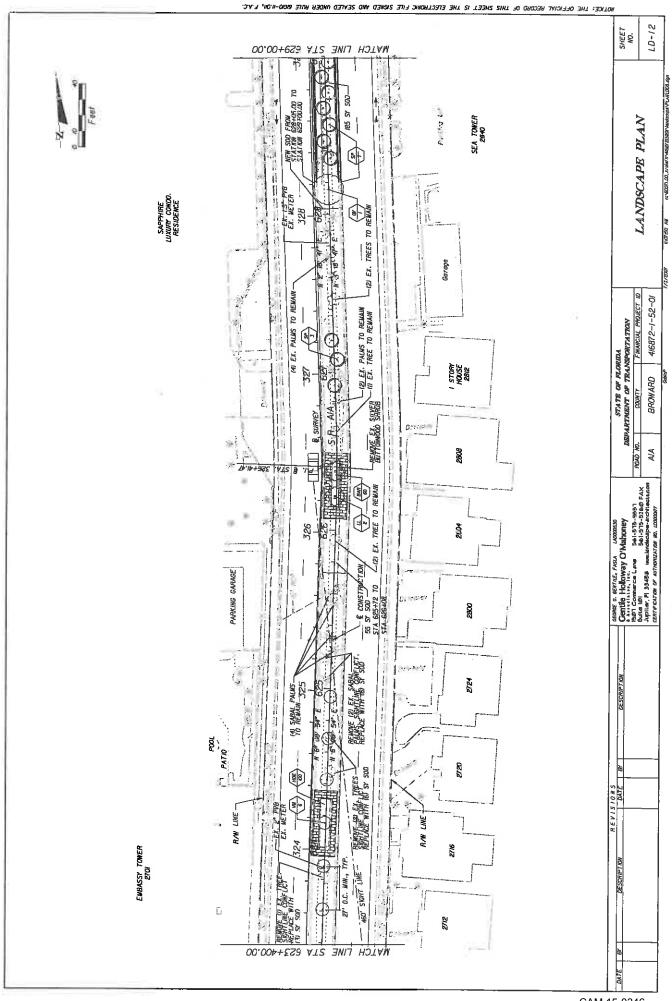
CAM 15-0346 Exhibit 2 Page 40 of 75



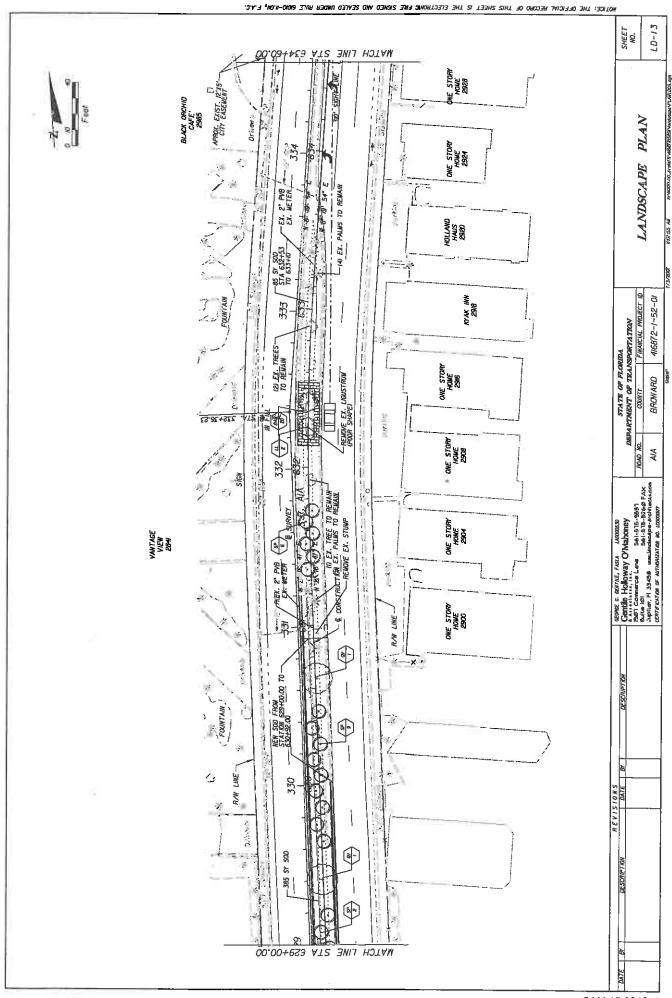
CAM 15-0346 Exhibit 2 Page 41 of 75



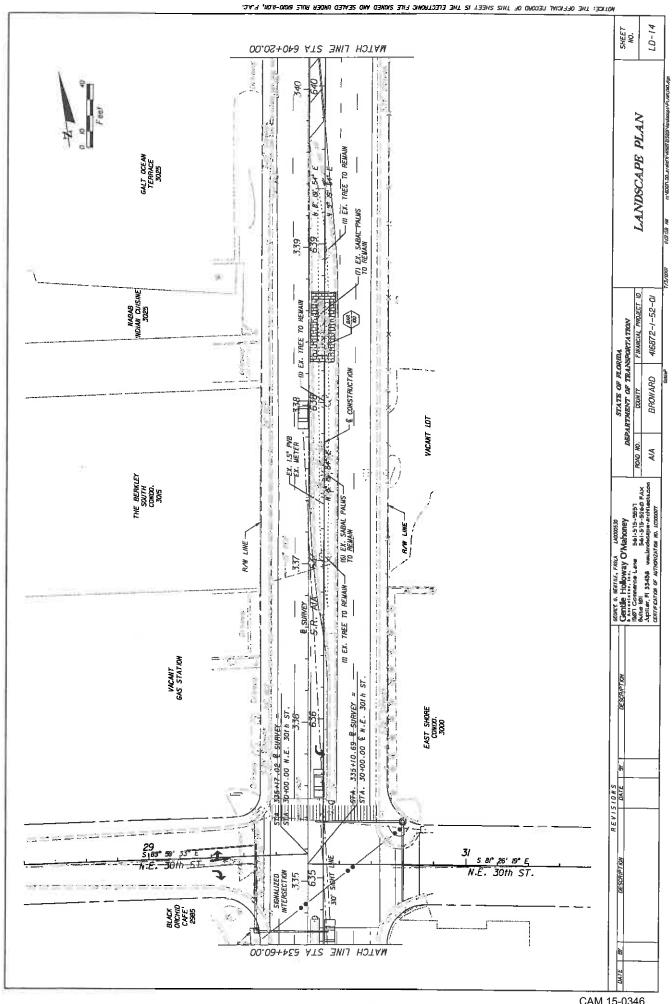
CAM 15-0346 Exhibit 2 Page 42 of 75



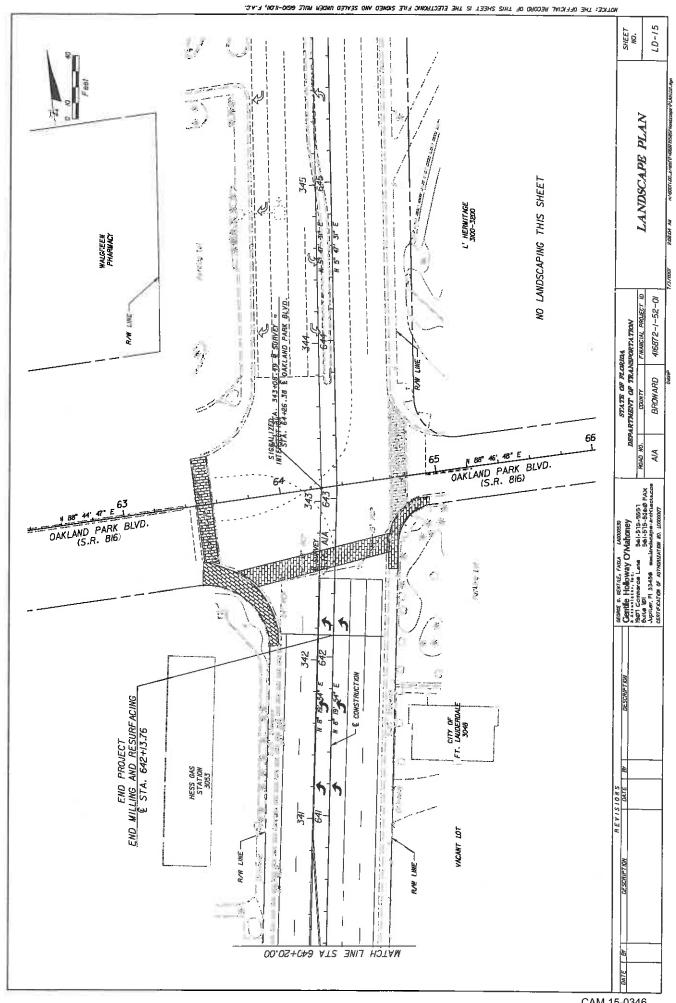
CAM 15-0346 Exhibit 2 Page 43 of 75



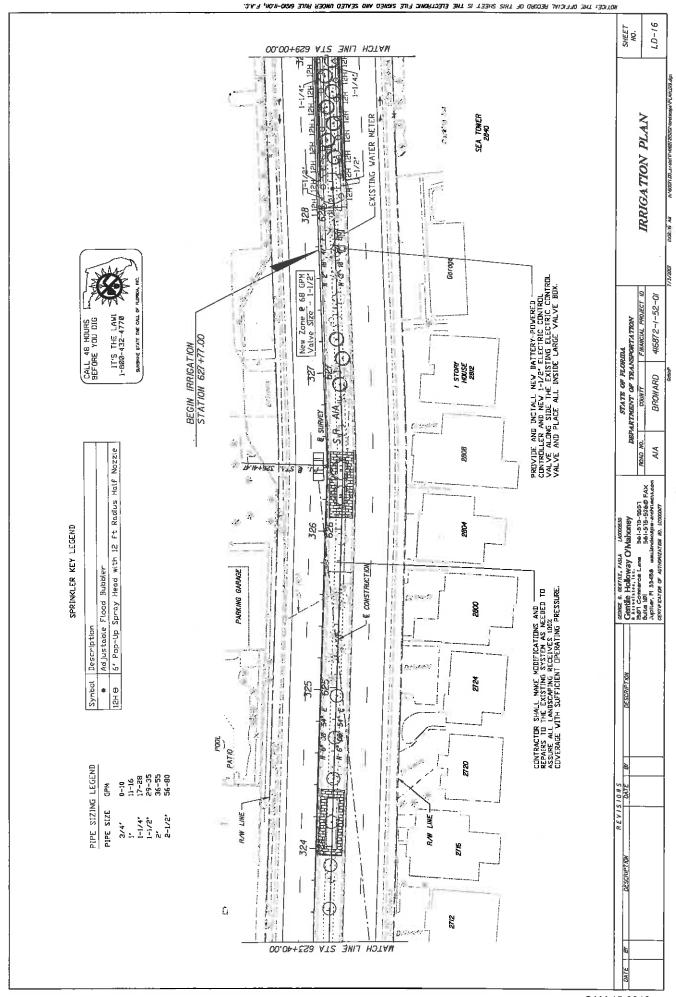
CAM 15-0346 Exhibit 2 Page 44 of 75



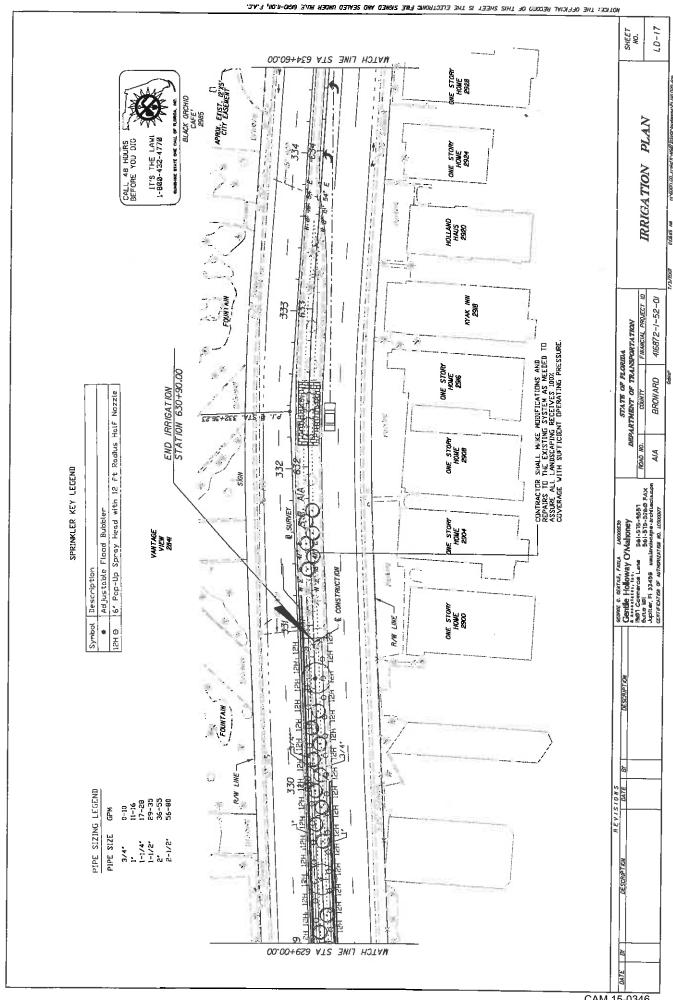
CAM 15-0346 Exhibit 2 Page 45 of 75



CAM 15-0346 Exhibit 2 Page 46 of 75



CAM 15-0346 Exhibit 2 Page 47 of 75



CAM 15-0346 Exhibit 2 Page 48 of 75

- 1. THE HRIBGATON STSTEM HEAD LAYOUT IS DESIGNED AND SHALL BE INSTALLED AND WARMTANNED TO MINNIZE OVERSPRAY ONTO ROLDWAYS.
 ATTER THE STSTEW IS FLUSHED, MAN DOZZLED, THE ANCS SHALL BE SET TO UNIMIZE OVERSPARA WAN THE FLUM NOTROLL/PRESSINGE
 REGULATOR ON THE ZONE CONTROL WALVE SHALL BE ADMISTED DOWN TO PRECENT ANY MISTIMS ON FOSSMA, TO PRODUCE DROLLETS OF
 WATER TO WHIWINZE THE EFFECT OF THE WIND THERED LIMITING OLERSPAIN AND WATER WASTE. CONTROLLER PROGRAMMING SHALL BE SET SO AS NOT TO ALLOW THE IRRIGATION TO CREATE ANY RUM OFF WHICH COULD CREATE WATER ON THE ROAD.
- THE DESIGNER CANNOT BE HELD RESPONSIBLE FOR ANY WATTER, ACT, OR EFFECT ARISING FROW OFFRSPRAY, BROKEN PIPES, HEADS OR WOZZLES. IN THE EVENT OF A BREAK OR BROKEN OFF HEAD OR WOZZLE, THE COMPONENT SHALL BE REPAIRED/REPLACEDLAPPED, OR ZONE TUNNED OFF FROW AUTOMATIC OPERATION AS SOON AS POSSIBLE.
- THE DESIGNER DOES NOT WARRANT THAT ALL EXISTING UNDERGROUND UTILITIES ARE SHOWN OR, IF SHOWN, ARE PROPERLY LOCATED ON THE PLANS, AND ARE EITHER IN SERVICE ON ADMICALES. THE CONTRACTOR SHALL CALL "SINSSIME STATE ONE CULL" AT 1800) 42E-47TO TO VERIFY UTILITIES AND SUBSCHORUNG TO "SLIKEHINE STATE ONE CALL" ALSO CALL APPLICABLE LOCAL UTILITY AGENCY TO GENEY LOCATIONS AND DEPTHS OF UNDERGROUND UTILITIES.
- THE CONTRACTOR SHALL BE RESPONSIBLE FOR COORDINATING WITH ALL UTILITY CONPANIES AND RELEVANT GOVERNMENT DEPARTMENTS AND ENSURING ALL UTILITIES LOCATED ABOVE, ON, OR BELON THE SURFACE OF THE SITE ARE PROPERLY DISCOVERED, IDENTIFIED, VERRIED, AND FIGURED, AND ENSURING THOSE SAME UTILITIES AND ALL TIMES SAFELY CONTROLLED AND PROTECTED BY REASONABLE
- LOCATE SPRINKLER HEADS 12" FROW BACK OF CURB. LOCATE IRRIGATION YALVE BOXES A WINIMUM 18" FROM BACK OF CURB.
- 6. ANY WORKERS, WORKED PERFORMED, EQUIPMENT, ECT. WITHIN THE TRAVEL WAY WUST HAVE A MAINTENANCE OF TRAFFIC PER F.D.D.T. INDEX IN PLACE PRIOR TO COMMENCING WORK.
- ALL DANAGED OCCUPAGED BY THE CONTRACTOR SHALL BE REPLACED PER F.D.D.T. STANDARDS.
- 8. WATER WETERS ARE EXISTING.
- THE CONTRACTON SHALL PROVIDE AND INSTALL BATTERY-POWERED CONTROLLER, REWOTE CONTROL VALVE, RAIM SENSOR AND VALVE BOX AT THE LOCATION SKOWN ON THE PLAN IN ACCORDANCE TO THE MANUFACTURERS SPECIFICATIONS.
 - 10. THE CONTRACTOR SHALL BE RESPONSIBLE FOR ALL APPLICABLE FEES AND PERMITS.
- LIMITS. CONTRACTOR SHALL ALSO MISURE EXISTING MRIGATION SYSTEM IS OPERATIONAL THROUGHOUT THE DURATION OF CONSTRUCTION SO THAT CONTRACTOR SHALLADJUST EXISTING HRRGATION SO ADEQUATE WATERING IS PROVIDED FOR ALL NEW LANDSCAPING THROUGHOUT THE PROJECT EXISTING LANDSCAPING IS NOT COMPROMISED.
- I2. CONTRACTOR SHALL NOTIPT THE CITY AND PROJECT ENGINEER OF ANY EXISTING DEFFICIENCIES WITHIN THE EXISTING NRRGATION SYSTEM, IE. BROKEN HEADS, LOW PRESSURE, BROKEN PIPE. REPAIRS SHALL BE MADE IN COGNOMATION WITH THE CITY OF FT. LAUDERDALE.

SUNSHINE STATE ONE CALL OF FLORIDA, INC. IT'S THE LAW! 1-800-432-4770 BEFORE YOU DIG CALL 48 HOURS

IMPRISATION MAINTENANCE PROCEDURES INMUN RECOMMENDED

reports generated describing the dates) each zone was highested, problems leantified, date problems reported, and o list of materials used in the report. At minimum, these inspections should include the following basis: 1. Every Irrigation zone should be abacked monthly and written

- A. Turn on each zone from the controller to verify automatic
- operation.

 Thest sendeds to assure they are appropriate for the season, plant and sail spee, and trigothen method. Consult on i.e., certified additor for methods used in determining proper trifuction schooluling 46
 - C. Check remate control waive to ensure proper operation.
 D. Check setting an pressure regulator to verify proper setting, If

 - present.

 E. Chear The control and odjust as heeded; ensure volve obsure within Ch-3 seconds offer describetion by controller.

 F. Chear for feets melnitine, kiteral lines, valves, heads, etc.

 G. Chear all heads as follows:
- 1. Proper set height thop of sprintler is it below mow height)
 2. Verify head popus, height 6! in turf, 12" in ground cover, and popus in ties in shrub belss.
 3. Cheek wider seed for feats if theiling, clean head and re-inspect; it still heading, replace head with the appropriate head with pressure regulator and built-in check wolve.
 4. All mozales checked for proper pottern, deggling, tests, with pressure application and built-in check works.
 5. Check for proper dispenser reduces an anaded 5. Check for proper dispenser perfectly vertical, coverage of a creat minimize overspray and hardacapes.
- patterns and ensure proper coverage.
 7. Verify the pop—up riser retracts after operation. If not, 6. Pisar height raised/lowered to accommodate plant growth
 - repair/replace as needed.
- Chack controller ground for resistonce (10 ahms or less) ance per year. Submit written reports.
- 3. Check rain shut-off device monthly to ensure it functions
- 4. Inspect all filters monthly and clean/repair/replace as needed.
- 5. Inspect all valve baxes to ensure they are in good condition, ilds are in place and lacked.
- Conduct additional inspections, mointenance tasks, etc. that are particular for your site.

COLL OF OR OR AND	SIAID OF FLORE	BEPARTMENT OF TRANS	COUNTY	BROWARD	
		DEPAR	ADAD NO.	CB AIA	Š
GEDROE G. GENTILE, FASLA LADOCCESO	Confile Hollows Ottobosos	Assetting Tolloway Civialioney	8	SUITE IN 13450 INVALANDSCAPE-ARCHITECTS.COM	CERTIFICATION OF AUTHORIZATION NO. LOSGOOTT
	DESCRIPTION				
	lái	L	_		+
IONS	DATE				
HEYIS	DESCRIPTION				
	8 8		-		-
	DATE			_	
15	-(03	4	6	_

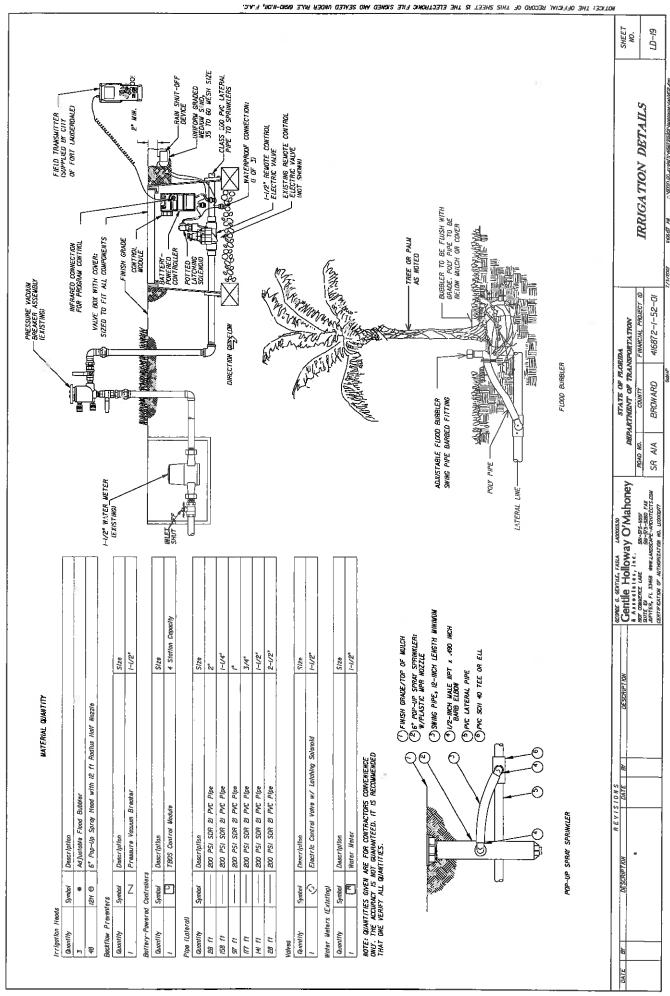
81-07 SHEE?

IRRIGATION TABLE AND NOTES

FINANCIAL PROJECT ID 4/6872-1-52-0/

PORTATION

CAM 15-0346 Exhibit 2 Page 49 of 75



SECTION NO: 86010, 86050,

81180, 86180

S.R. NO(S): A1A

COUNTY: BROWARD FM NO.(S): 22811.6, 41687.2 WPI NO.(S): 4110739, 4110882

EXHIBIT G

PENDING AGENCY PROJECT'S LANDSCAPE IMPROVEMENT PLANS


Just South of the S.R. A1A Southbound Spur (M.P.2.964 / Section 86180000) North to S.R. 838 (sunrise Blvd. – M.P.3.334 / Section 86050000)

Please see attached plans by: City of Fort Lauderdale, Thomas White, ASLA

Dated: <u>7/11/07</u>

DRAWING INDEX

ģ	
5	LANDSCAPE PLAN
2	LANDSCAPE FLAN
5	LANDSCAPE PLAN
L-4	LANDSCAPE PLAN
L-5	LANDSCAPE PLAN
۲۹	LANDSCAPE PLAN
1-7	LANDSCAPE PLAN
2	LANDSCAPE PLAN
6 -1	LANDSCAPE PLAN
-10	NOTES, PLANTING DETALS, PLANT LIST
I	B ECTRICAL CONDUT LAYOUT
E-2	ELECTRICAL CONDUIT LAYOUT
T.	B.ECTRICAL CONDUIT LAYOUT
Ţ	BLECTRICAL CONDUIT LAYOUT
E-5	ELECTRICAL CONDUT LAYOUT
L	ELECTRICAL CONDUIT LAYOUT
7.	LCONDUIL
6	LOONDUTU
₹-TO	MOT PLAN
	-
	-
Ī	



CITY OF FORT LAUDERDALE

WORK

AREA OF

S.R. A1A MEDIANS BEAUTIFICATION PROJECT #P10774

FROM JUST SOUTH OF THE S.R. A1A SOUTHBOUND SPUR (M.P. 2964 / Section 86180000) NORTH TO S.R. 838 (SUNRISE BLVD. - M.P. 3.334 / Section 86050000) FORT LAUDERDALE, FLORIDA NEW LANDSCAPE

PERMIT NO. 2007-L-491-0005 SECTION NO. 86050 STATE ROAD A.I.A.

http://www.dot.state.fl.us/specificationsoffice/"Specification_Development Florida Department of Transportation, Design Standards, Duted January 2006. and Standards Specifications for Road and Bridge Construction, Dated 2007, as amended by Contract Documents.

LOCATION SKETCH

ALA MEDIANS BEAUTIFICATION BOUTH OF ALL GUNTHE TO REABITED BLYD. / ALL MITH PROJECT #10774 NEW LANSCAPE

CITY OF FORT LAUDERDALE PUBLIC WORKS DEPARTMENT

ENGINEERING & ARCHITECTURE 100 North Andrews Avenue, Fort Lauderdale, Florida 38301

FORT LAUDERDALE CITY COMMISSION

MAYOR COMMISSIONER - DISTRICT 1 COMMISSIONER - DISTRICT 11 COMMISSIONER - DISTRICT III COMMISSIONER - DISTRICT. IV CHRISTINE TEEL CHARLOTTE E, RODSTROM CINDI HUTCHINSON CARLTON MOORE JIM NAUGLE

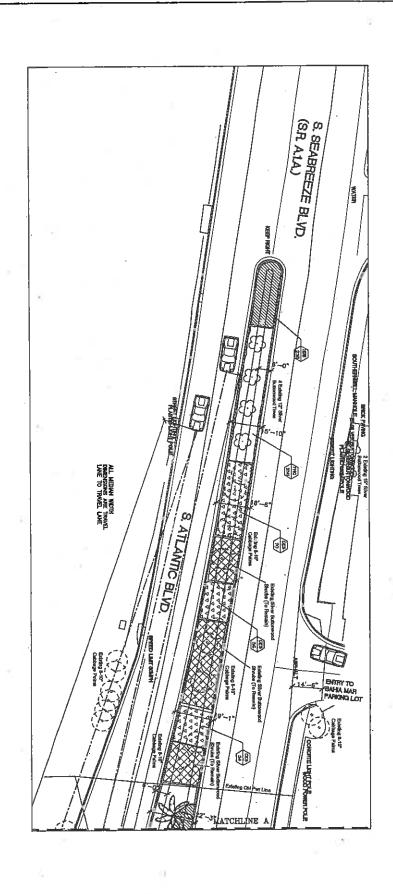
PRAINC SHEDAKER BROKES TREES A RALA

(954) 828-8035 (954) 885-8637

F. Carolin T. With T. With T. With

8

DESIGN SPEED: 35 MPH

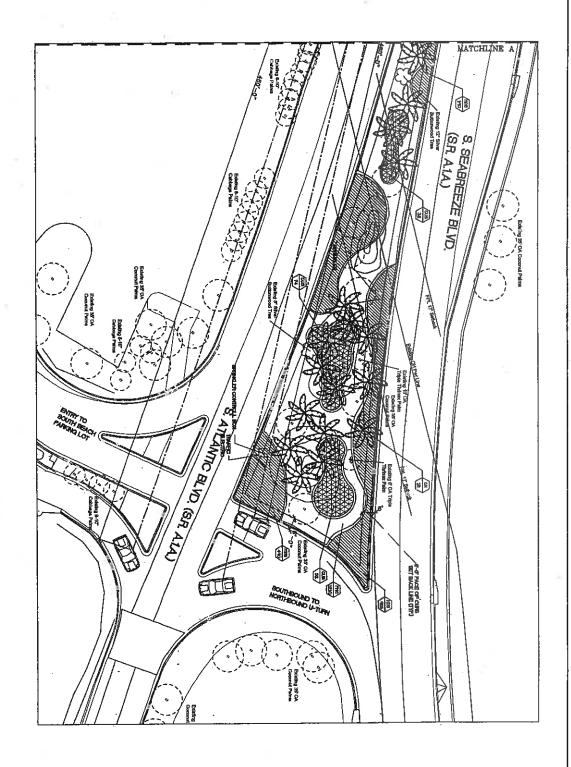


LANDSCAPE PLAN

PROJECT # P10774 A1A MEDIANS SOUTH OF SUNRISE BLVD. TO BAYSHORE DRIVE NEW MEDIAN LANDSCAPING 100 N. ANDREWS AVE., FORT LAUDERDALE

CITY OF FORT LAUDERDALE
PUBLIC WORKS DEPARTMENT
ENGINEERING & ARCHITECTURE
100 North Andrews Avenue, Fort Lauderdale, Florida SSS01

COLLARY STATE SAMES, FOR A PART A PAR

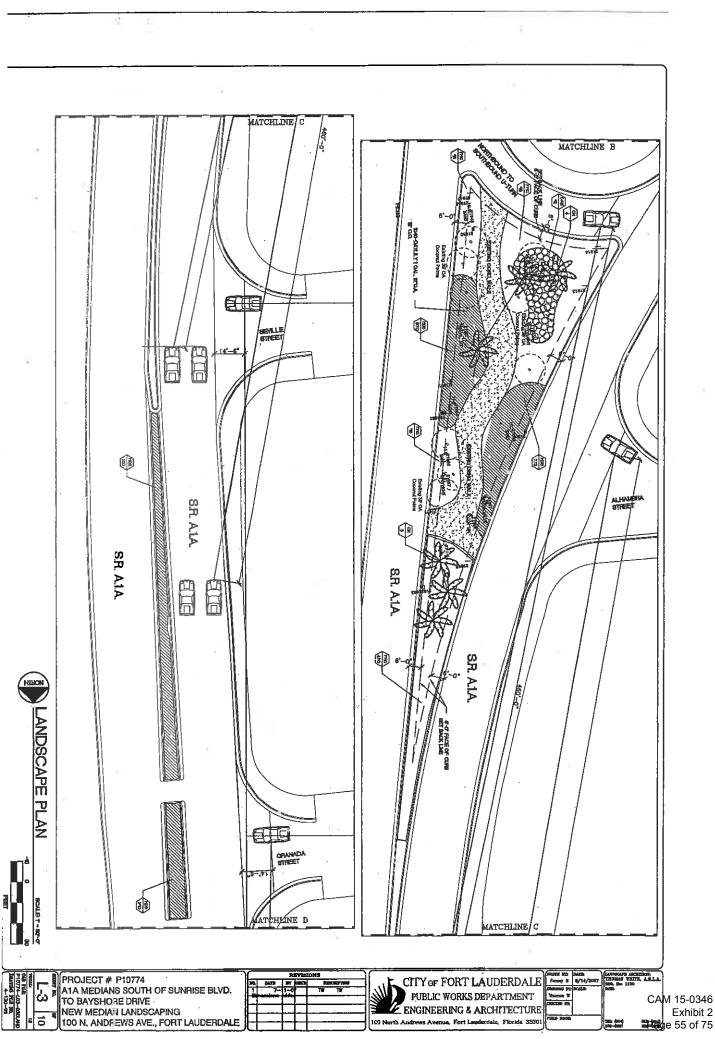


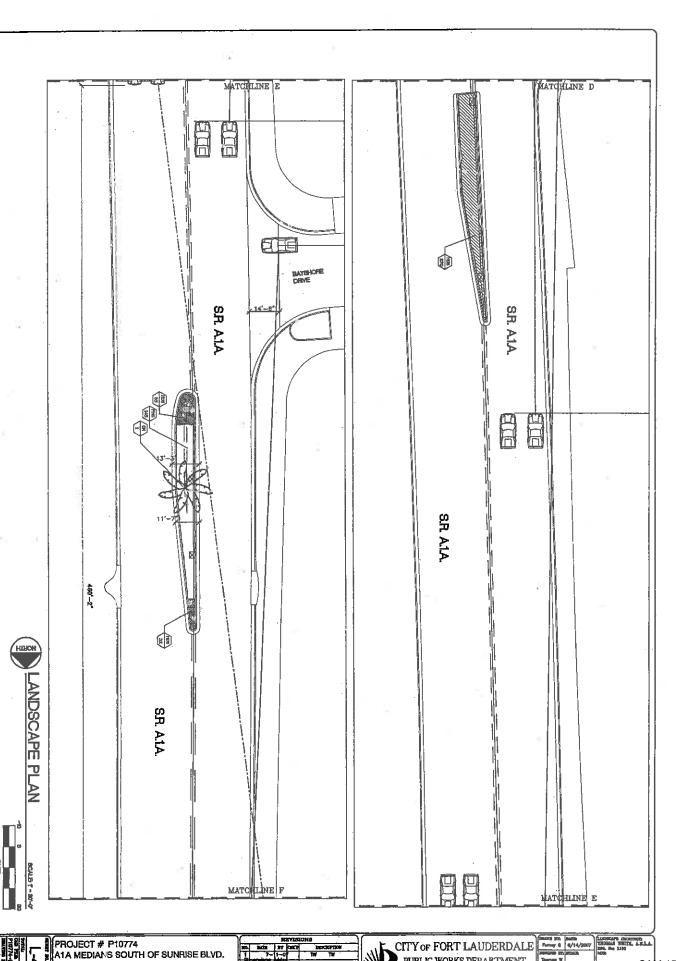
PROJECT # P10774

A1A MEDIANS SOUTH OF SUNRISE BLVD.
TO BAYSHORE DRIVE
NEW MEDIAN LANDSCAPING
100 N. ANDREWS AVE., FORT LAUDERDALE



CAM 15-0346 Exhibit 2 Exhibit 2

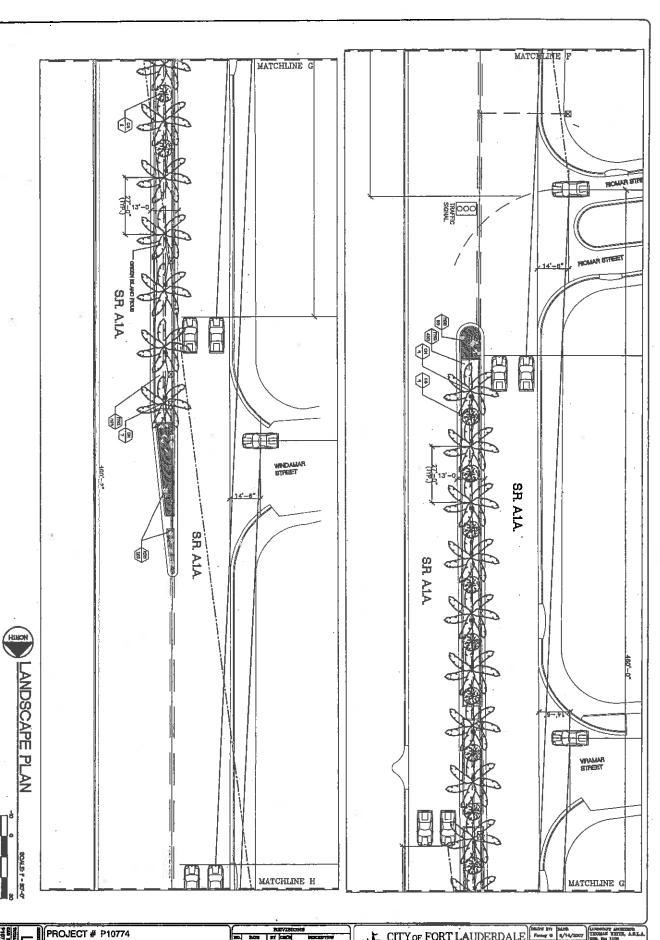




PROJECT # P10774
A1A MEDIANS SOUTH OF SUNRISE BLVD.
TO BAYSHORE DRIVE NEW MEDIAN LANDSCAPING 100 N. ANDREWS AVE., FORT LAUDERDALE



CAM 15-0346 Exhibit 2 Page 56 of 75

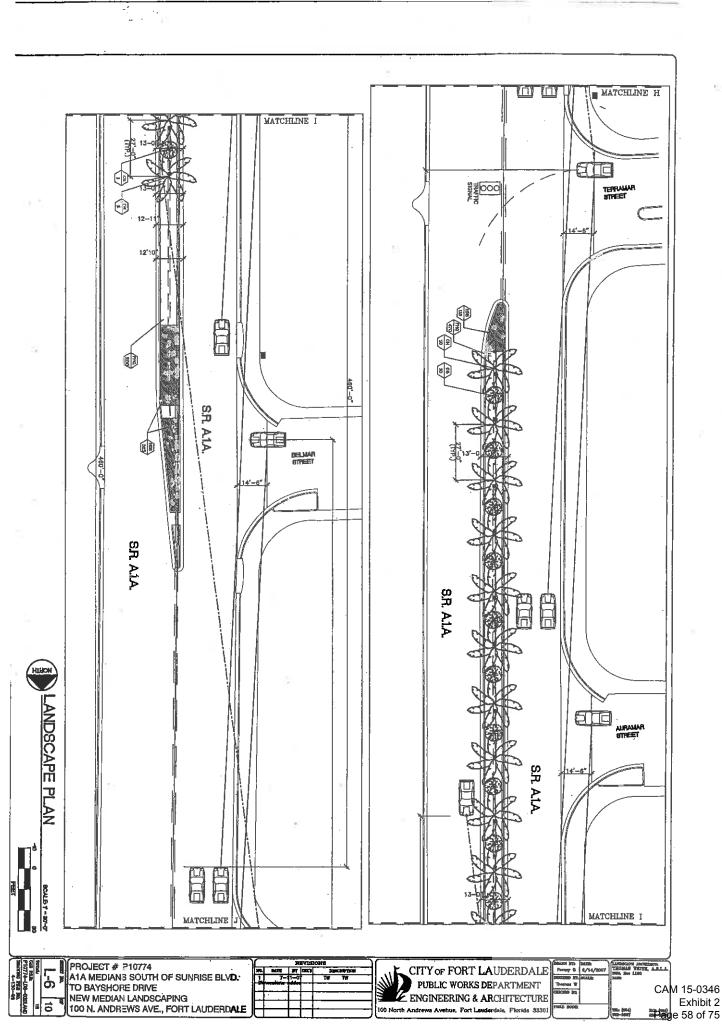


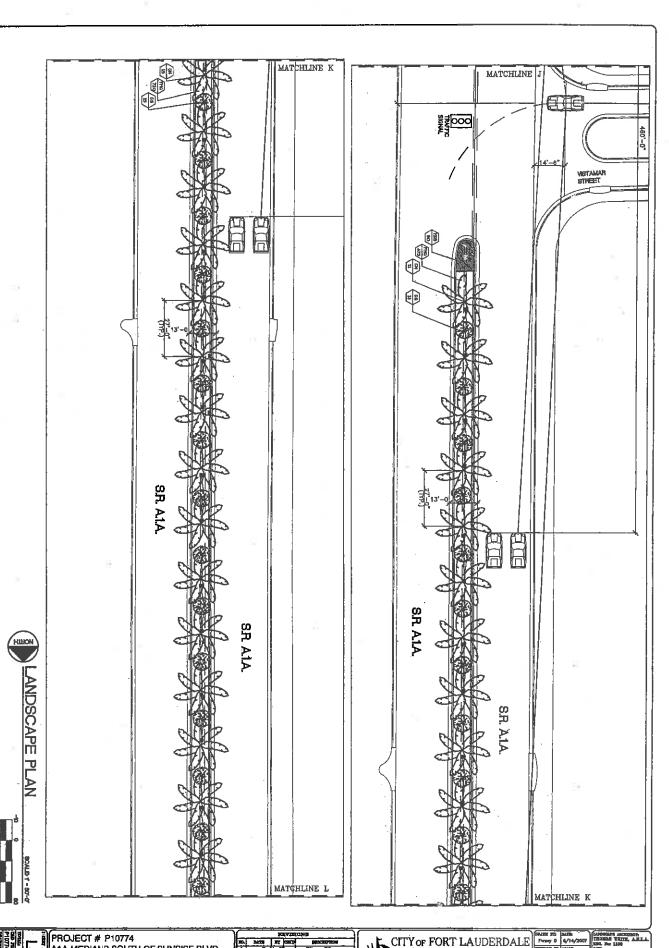
10 [-5]

PROJECT # P10774 A1A MEDIANS SOUTH OF SUNRISE BLVD. TO BAYSHORE DRIVE NEW MEDIAN LANDSCAPING 100 N. ANDREWS AVE., FORT LAUDERDALE

CITY OF FORT LAUDERDALE
PUBLIC WORKS DEPARTMENT
ENGINEERING & ARCHITECTURE
100 North Andrews Avenue, Fort Lauderdale, Florida 33901

America (pri paletta Francisco (pri paletta (pri paletta





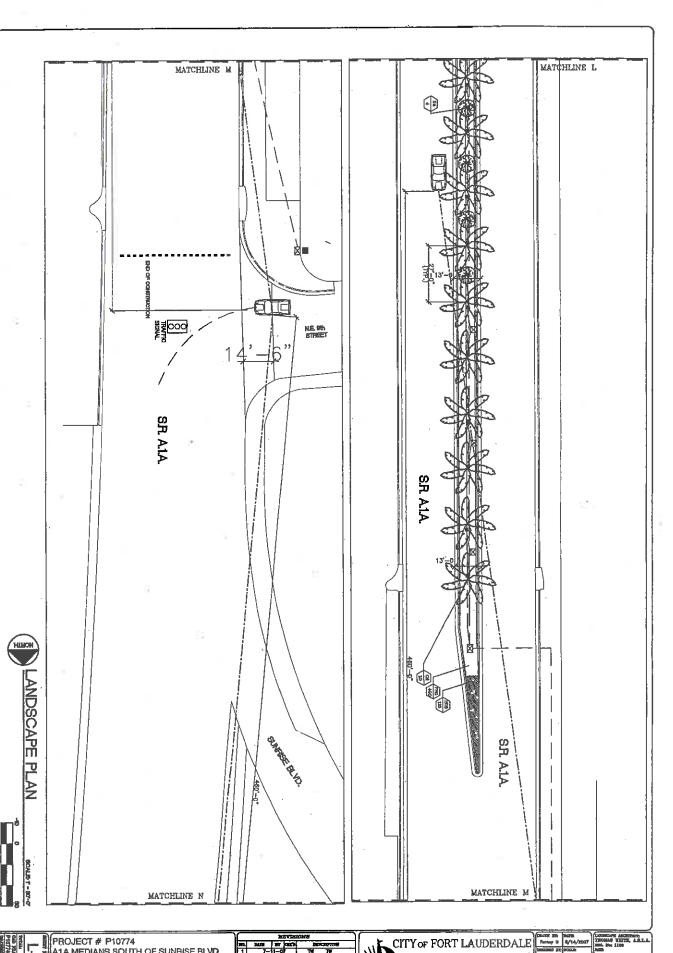
PROJECT # P10774 A1A MEDIANS SOUTH OF SUNRISE BLVD. TO BAYSHORE DRIVE NEW MEDIAN LANDSCAPING 100 N. ANDREWS AVE., FORT LAUDERDALE

NO. DATE N. CRUT PRICEPTON

1 7-1-07 IN TH

CITY OF FORT LAUDERDALE
PUBLIC WORKS DEPARTMENT
ENGINEERING & ARCHITECTURE
100 North Andrews Avenue, Port Lauderdale, Florida, 33301

| GALERY PER | BASEN | FACEOGRAPH AND |

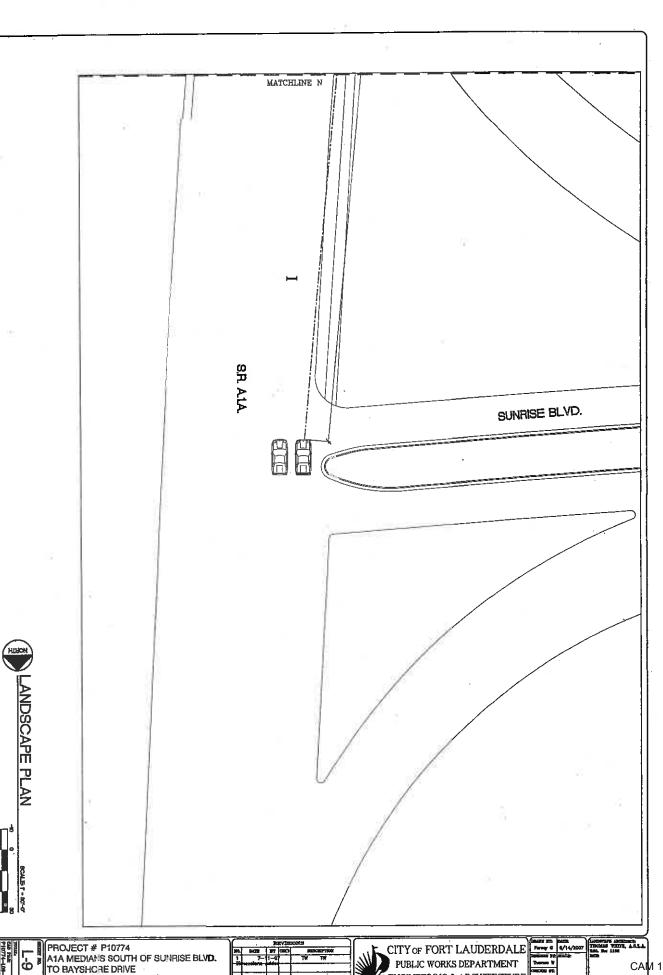


PROJECT # P10774
A1A MEDIANS SOUTH OF SUNRISE BLVD.
TO BAYSHORE DRIVE
NEW MEDIAN LANDSCAPING
100 N. ANDREWS AVE., FORT LAUDERDALE

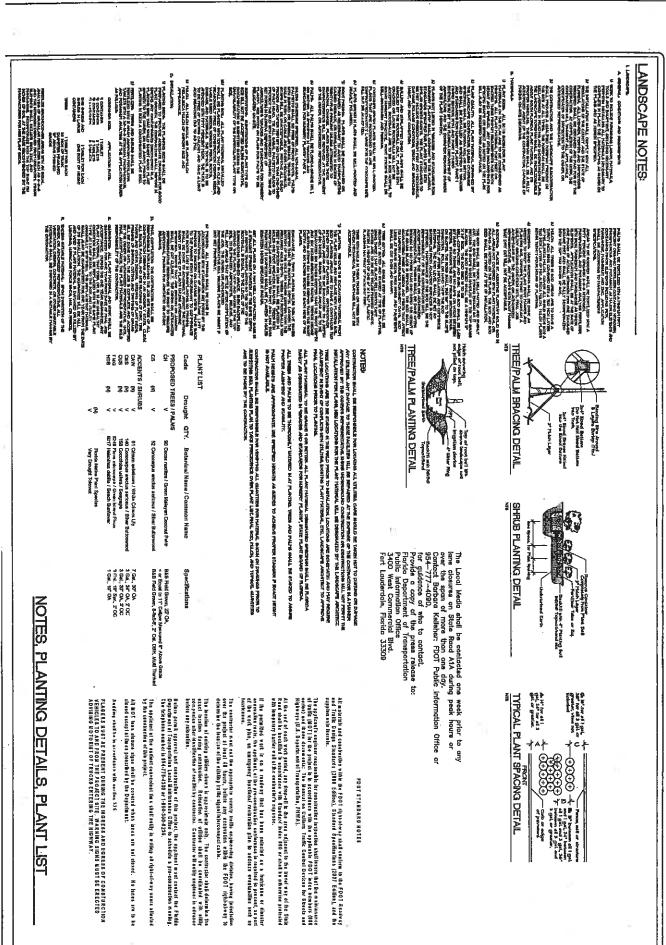
PUBLIC WORKS DEPARTMENT
ENGINEERING & ARCHITECTURE

[100 North Andrews Avenue, Fort Lauderdale, Florida 83301]

PRAYER SED. DANTE: FACTORY IS ALVANORATE SET OF SECOND SERVICE SERVICE



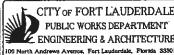
PROJECT # P10774 A1A MEDIANS SOUTH OF SUNRISE BLVD. TO BAYSHCRE DRIVE NEW MEDIAN LANDSCAPING 100 N. ANDREWS AVE., FORT LAUDERDALE



L-10 10

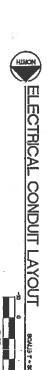
A1A MEDIANS SOUTH OF SUNRISE BLVD.
TO BAYSHORE DRIVE
NOTES, PLANTING DETAILS, PLANT LIST
TOON, ANDREWS AVE. FORT LAUDERDAU







CAM 15-0346 Exhibit 2 Page 62 of 75



S. SEABREEZE BLVD. (S.R. A.I.A.) ALL MEDIAN WIDTH DIMENSIONS ARE TRAVEL LANE TO TRAVEL LANE 8. ATLANTIC BLVD. ENTRY TO BAHA MAR PARKING LOT

NOTES:

No Open Cuts in the Pavement Directional Boring Only, All Directional Bores will be 2-2' Conclit (One Spare).

All Conduit shall be installed with a Minimum of 30" Depth.

All Construction and Restoration shall be done according to FDOT latest Construction Standards and Specifications.

All Conduit shall be 8ch 40 PVC.

All Pull Boxes shall be Pedestrian Traffic / Moulded Pull Boxes, Size as Needed.

Existing Electrical Amps will increase from 50 Amps to 200 Amps.

This Conduit will not be used for Future Roadway Lighting.

SYMBOLS:

Boctrical Boxes Pull Boxes.

Bch 40 PVC Conduit. Main Run = 2", Feeder Runs = 3".

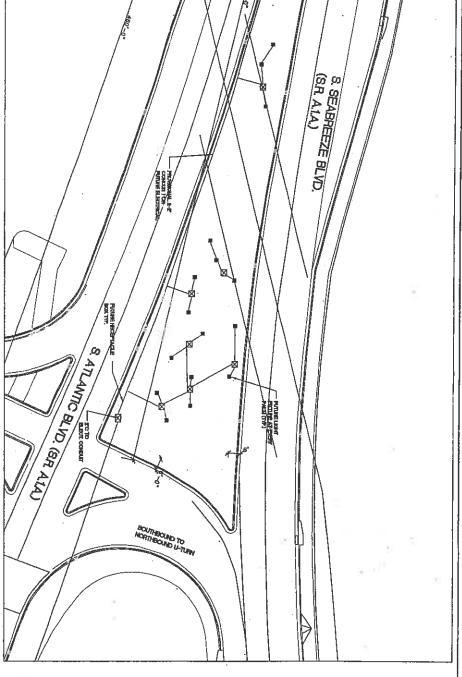
PROJECT # P10774 A1A MEDIANS SOUTH OF SUNRISE BLVD. TO BAYSHCRE DRIVE MEDIAN ELECTRICAL CONDUIT LAYOUT 100 N. ANDREWS AVE., FORT LAUDERDALE

CITY of FORT LAUDERDALE

Parmey G 4/14/20

CAM 15-0346 Exhibit 2 Page 63 of 75

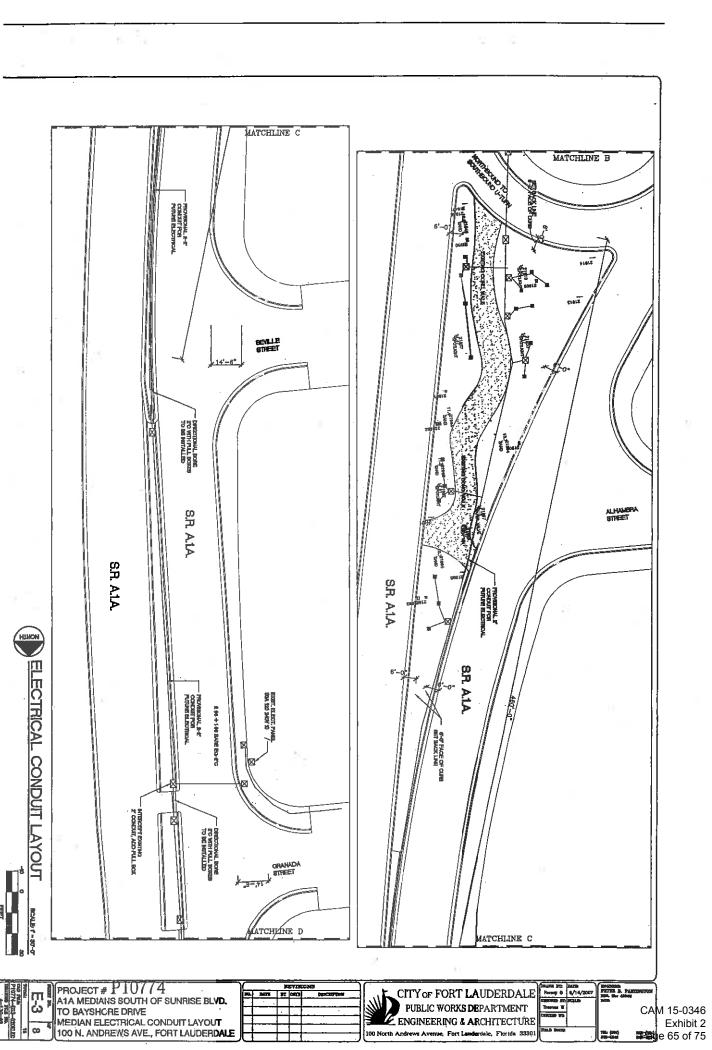


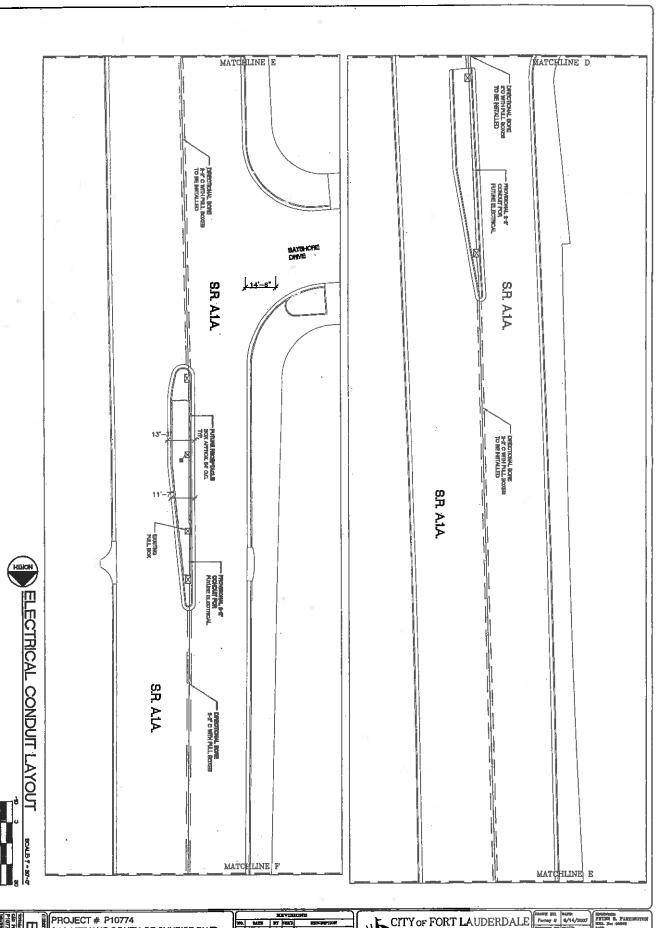


PROJECT # P10774
A1A MEDIANS SOUTH OF SUNRISE BLVD.
TO BAYSHORE DRIVE
MEDIAN ELECTRICAL CONDUIT LAYOUT
100 N. ANDREWS AVE., FORT LAUDERDALE

CITY of FORT LAUDERDALE PUBLIC WORKS DEPARTMENT ENGINEERING & ARCHITECTURE 100 North Andrews Avenue, Fort Lauderdale, Florida 33301

CAM 15-0346 Exhibit 2 ge 64 of 75





PROJECT # P10774

A1A MEDIANS SOUTH OF SUNRISE BLVD.
TO BAYSHURE DRIVE
MEDIAN ELECTRICAL CONDUIT LAYOUT
100 N. ANDREWS AVE., FORT LAUDERDALE

CITY OF FORT LAUDERDALE

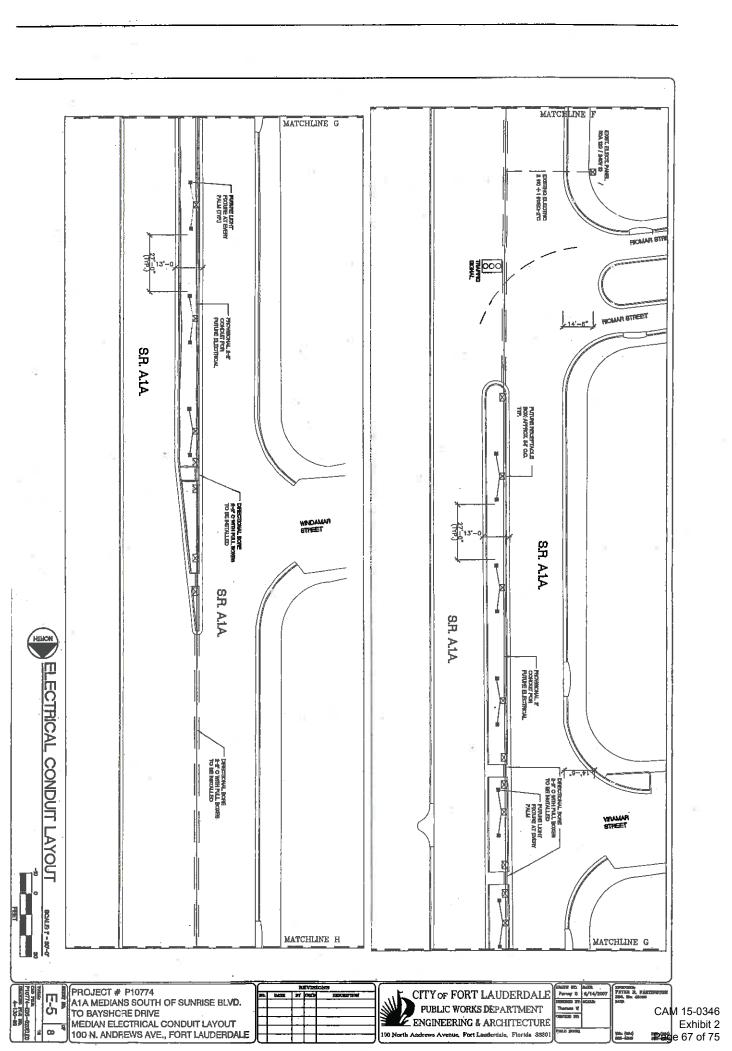
PUBLIC WORKS DEPARTMENT

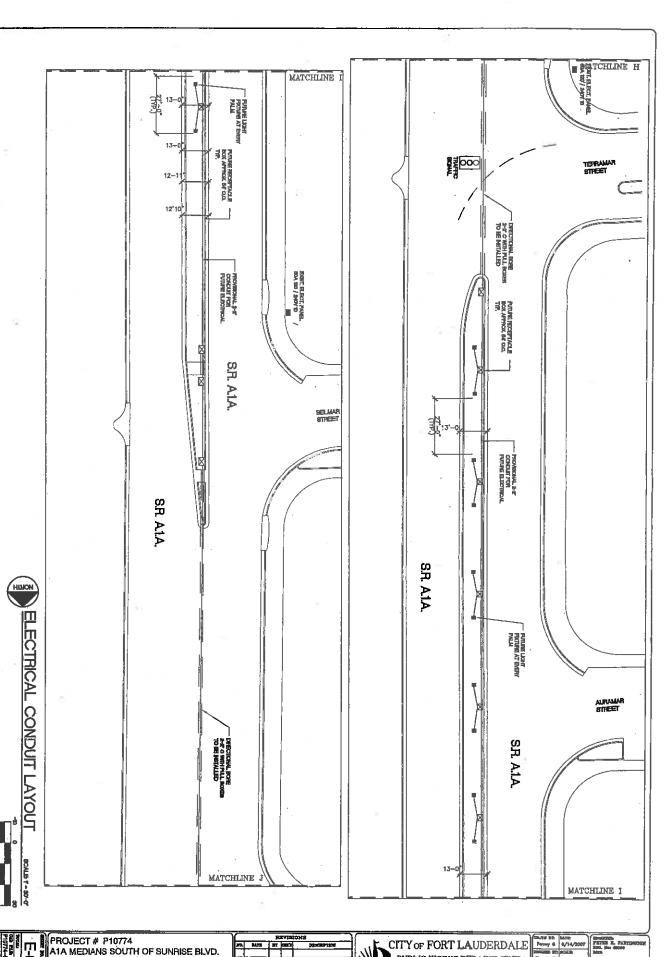
ENGINEERING & ARCHITECTURE

100 North Andrews Avenue, Fort Lauderdale, Florida 33301

PATTON B. PARTONICA DESCRIPTION OF THE PARTONICA DESCRIPTION OF

CAM 15-0346 Exhibit 2 Page 66 of 75



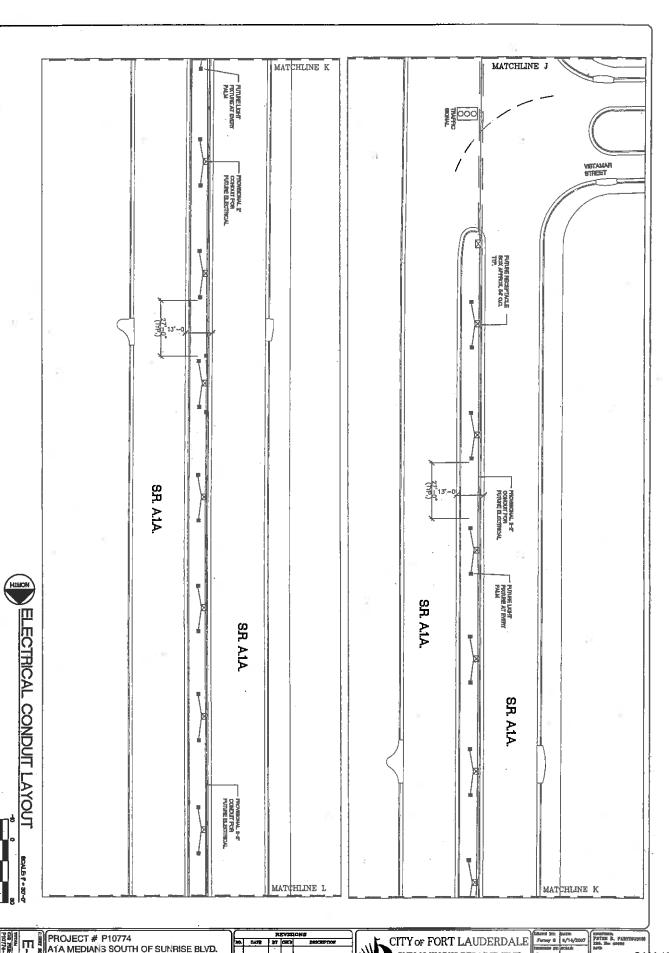


PROJECT # P10774

A1A MEDIANS SOUTH OF SUNRISE BLVD.
TO BAYSHORE DRIVE
MEDIAN ELECTRICAL CONDUIT LAYOUT
100 N. ANDREWS AVE., FORT LAUDERDALE

CITY OF FORT LAUDERDALE
PUBLIC WORKS DEPARTMENT
ENGINEERING & ARCHITECTURE

CAM 15-0346 Exhibit 2 ge 68 of 75



E-7 8

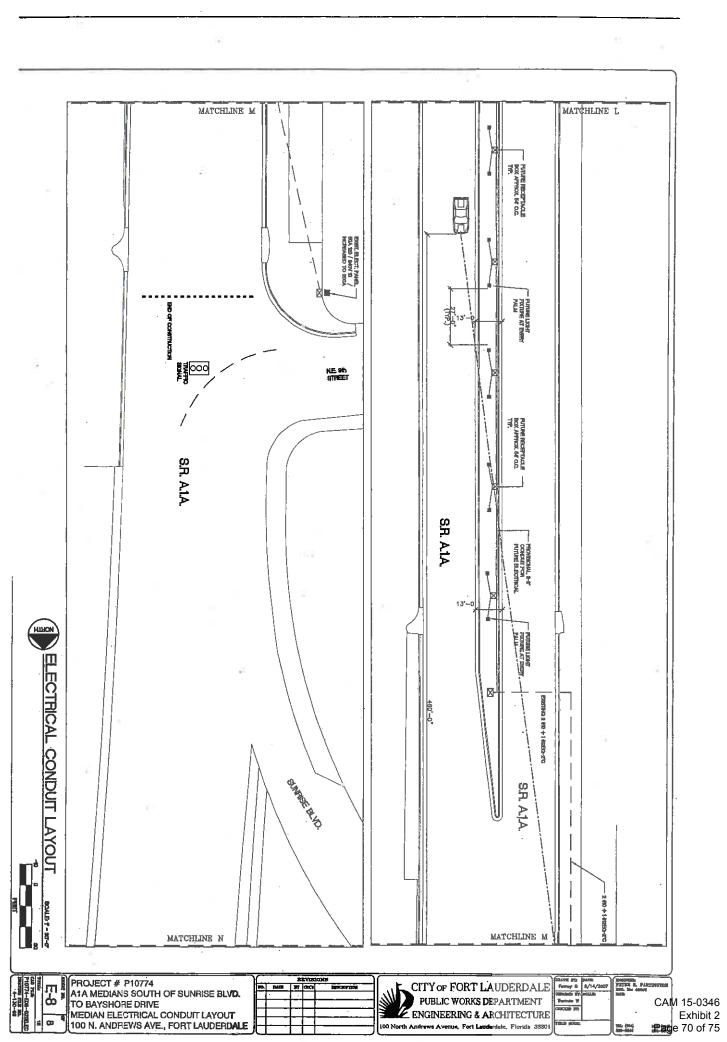
PROJECT # P10774 A1A MEDIANS SOUTH OF SUNRISE BLVD. TO BAYSHORE DRIVE MEDIAN ELECTRICAL CONDUIT LAYOUT 100 N. ANDREYS AVE., FORT LAUDERDALE

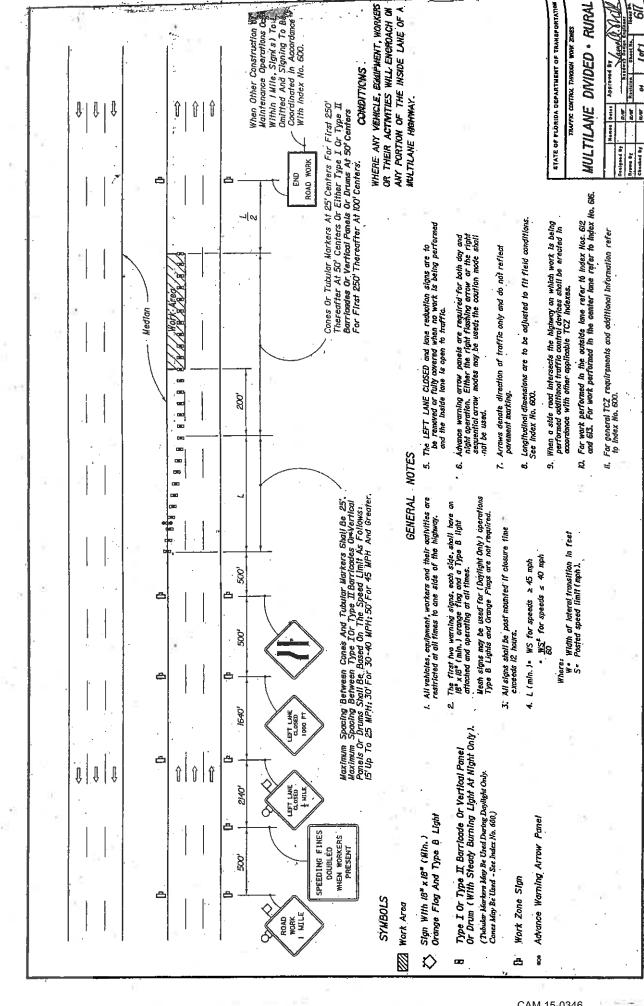
360 DASS 347 CRES DESCRIPTION

CITY OF FORT LAUDERDALE
PUBLIC WORKS DEPARTMENT
ENGINEERING & ARCHITECTURE
100 North Andrews Avenue, Fort Laudertale, Florida, \$3301

Edited for Joseph Communication of the Communicatio

CAM 15-0346 Exhibit 2 Page 69 of 75





MOT-1

SECTION NO: 86010, 86050,

81180, 86180

S.R. NO(S):

A1A

COUNTY: **FM NO.(S):**

BROWARD 22811.6, 41687.2

WPI NO.(S): 4110739, 4110882

EXHIBIT H

PENDING DEPARTMENT PROJECT'S COST ESTIMATE

Dated: 7/3/07

\$ 34,266.48

See Attached

Pay Item No	Construction Item	Units	Quantity	Unit Cost	Total Cost
570-1-2	Performance Turf (ST. Augustine 'Floritam')	SY	773.00	\$3.50	\$2,705.50
Landscap	e Complete (Small Plants)				
580-1-1	Sea Oxeye Daisy	EA	450	\$10.00	\$4,500.00
580-1-1	Beach Sunflower	EA	100	\$10.00	\$1,000.00
SUBTOTA	AL				\$5,500.00
Landscap	e Complete (Large Plants)	33.3			
580-1-2	Live Oak	EA	4	\$1,000.00	\$4,000.00
580-1-2	Sabal Palm	EΑ	28	\$200.00	\$5,600.00
000 1 Z					
	Montgomery Palm	EA	18	\$500.00	\$9,000.00
580-1-2	Montgomery Palm Ligustrum	EA EA	18	\$500.00 \$500.00	\$9,000.00 \$4,000.00
580-1-2 580-1-2 SUBTOT	Ligustrum				

Opinion of Probable Construction Costs

S.R. A-1-A (Ocean Blvd.)

Median Landscape and Irrigation Plans

FPID No. 416872-1-52-01

Project Limits: From 18th Street to Oakland Park Blvd.

City of Ft. Lauderdale, Florida

Date: June 29, 2007

RESOLUTION NO. 07-252

A RESOLUTION OF THE CITY COMMISSION OF THE CITY OF FORT LAUDERDALE, FLORIDA, AUTHORIZING THE PROPER CITY OFFICIALS TO EXECUTE A MAINTENANCE MEMORANDUM OF AGREEMENT WITH THE FLORIDA DEPARTMENT OF TRANSPORTATION FOR LANDSCAPING IMPROVEMENTS TO STATE ROAD AIA.

WHEREAS, the State of Florida Department of Transportation ("FDOT") has agreed to install or cause to be installed landscape improvements on State Road AIA; and

WHEREAS, FDOT requires a Maintenance Memorandum of Agreement be executed in order for them to fund improvements to said landscaping in an amount not to exceed Thirty Four Thousand Two Hundred and Sixty Six Dollars and Forty Eight Cents (\$34,266.48) for; and

WHEREAS, the agreement supersedes certain agreements presently in place for the specified roadway; and

WHEREAS, the City Commission of Fort Lauderdale declares that such agreement is in the best interest of the City;

NOW, THEREFORE, BE IT RESOLVED BY THE CITY COMMISSION OF THE CITY OF FORT LAUDERDALE, FLORIDA:

<u>SECTION 1</u>. That the proper City Officials of the City of Fort Lauderdale are hereby authorized to execute a Maintenance Memorandum of Agreement with FDOT providing for installation and funding for landscaping improvements on State Road AIA by FDOT in an amount not to exceed Thirty Four Thousand Two Hundred and Sixty Six Dollars and Fort Eight Cents (\$34,266.48) with the City of Fort Lauderdale providing for maintenance of the landscaping improvements.

SECTION 2. That a certified copy of this Resolution be forwarded to FDOT together with the executed Maintenance Memorandum of Agreement.

SECTION 3. That the office of the City Attorney shall review and approve as to form all documents prior to their execution by City officials.

ADOPTED this the 4th day of December, 2007.

Mayor JIM NAUGLE

ATTEST:

JONDA K. JOSEPH

L:\COMM2007\resos\dec 4\07-252.wpd