ITEM V

MEMORANDUM MF NO. 14-14

DATE: October 10, 2014

TO: Marine Advisory Board

FROM: Andrew Cuba, Manager of Marine Facilities

RE: February 5, 2015 MAB - Dock Waiver of Distance Limitations

-1524 Land LLC / 1524 S. Ocean Drive

Attached for your review is an application from 1524 Land LLC / 1524 S. Ocean Drive (see **Exhibit 1**).

APPLICATION AND BACKGROUND INFORMATION

The applicant is requesting a recommendation for approval for the construction of a wood marginal dock, wood "L" dock, and the installation of a boat lift extending a maximum distance of +/-36' from the property line into Mayan Lake. The distance that the proposed boat lift would extend from the property line into Mayan Lake is shown in the survey in **Exhibit 1** and summarized in Table1 below:

TABLE 1

PROPOSED STRUCTURE	STRUCTURE MAXIMUM DISTANCE FROM PROPERTY LINE	PERMITTED DISTANCE WITHOUT WAIVER	DISTANCE REQUIRING WAIVER
Boat Lift	+/-36'	25'	+/-11'

Section 47.19.3.C. limits the distance that mooring structures can extend to no more than twenty five (25) percent of the width of the waterway, or twenty-five (25) feet beyond the property line, whichever is less. Section 47.19.3.E authorizes the City Commission to waive this limitation based upon a finding of extraordinary circumstances. The applicant has indicated that the boat lift is necessary to properly moor the proposed vessel in adequate depths, as dredging is not an option due to sea grass.

PROPERTY LOCATION AND ZONING

The property is located within the RMH-25 Residential Multi Family / High Rise / Medium High Density Zoning District. It is situated on Mayan Lake, which are tidal waters, where the overall average width between property lines from shoreline to shoreline is approximately 230 feet, according to the survey provided in **Exhibit 1**.

DOCK PLAN AND BOATING SAFETY

Records reflect that there have been nine (9) waivers of docking distance limitations approved by the City Commission in relative proximity since 1984. A comparison of these

Marine Advisory Board February 5, 2015 Page 2

as shown in Table 2 including the maximum distances of all mooring structures extending into their adjacent waterways:

TABLE 2

DATE	ADDRESS	MAXIMUM DISTANCE
1984	27 Isla Bahia Drive	30'
1988	2430 Laguna Drive	50'
1992	2412 Laguna drive	49'
2002	2418 Laguna Drive	43'
2009	540 Lido Drive	45'6"
2009	209 Grand Birch, Slip 4	45'6"
2011	215 N. Birch Road	47.5'
2013	209 Grand Birch, Slip 3	39.3'
2014	321 N. Birch Road	75'

RECOMMENDATIONS

Should the Marine Advisory consider approval of the application, the Resolution under consideration for approval by the City Commission should include at least the following as prescribed in the ULDR and City Code of Ordinances:

- 1. The applicant is required to comply with all applicable building and zoning regulations as well as any other Federal and State laws and permitting requirements including the Broward County Environmental Protection and Growth Management Department, the Florida Department of Environmental Protection and the U.S. Army Corps of Engineers.
- 2. The applicant is required to provide guide poles on any portion of the mooring device that is capable of being submerged in accord with Code Section 8-91(d).
- 3. As a general condition of approval and in order to review for final consistency with construction of facilities in accord with this application and City building permits the applicant is required to provide the City's Supervisor of Marine Facilities with copies of "As Built" drawings from a certified and licensed contractor.

AC Attachment

cc: Carl Williams, Deputy Director of Parks and Recreation Jon Luscomb, Supervisor of Marine Facilities

EXHIBIT I APPLICATION FOR WATERWAY WAIVER

CITY OF FORT LAUDERDALE MARINE FACILITIES APPLICATION FOR WATERWAY PERMITS, WAIVERS AND LICENSES

Any agreement with the City of Fort Lauderdale and other parties, such as, but not limited to, licenses, permits and approvals involving municipal docking facilities or private uses in the waterways as regulated by Section 8 of the City Code of Ordinances or Section 47-19.3 of the City's Urban Land Development Regulations, shall be preceded by the execution and filing of the following application form available at the Office of the Supervisor of Marine Facilities. The completed application must be presented with the applicable processing fee paid before the agreement is prepared or the application processed for formal consideration (see City of Fort Lauderdale Code Section 2-157). If legal publication is necessary, the applicant agrees to pay the cost of such publication in addition to the application fee.

					TION FORM ewritten Form (Only)				
1,	LEGAL NAME OF corporation. If ind fictitious names, mu each individual as li	ividuals dust be use	oing busined. If ind	ness ur ividuals	nder a fictitious owning the pro	name, cor	rect	names o	of individ	uals, not
	NAME: 1524	4 Land L	LC c/o N	Ir. Vict	or Doudine, N					
	TELEPHONE NO:		5329		/	FA)	(NO.	210 -	855-	3789
		(home	e)		(business)					
2.	APPLICANT'S ADD Florida 33305	RESS (if	different t	han the	site address): 1	524 S Oce	an D	rive, For	t Laude	rdale
3.	TYPE OF AGREEM									aiver for
SITE	E ADDRESS: <u>1524 S C</u> ZONING: <u>RMH-25</u>	cean Driv	ve, Fort L	auderd	ale Florida 333	05				
LEG	AL DESCRIPTION: HA	ARBOR B	EACH UN	IIT 2 21	-18 B LOT 4 BI	_K 9				
4.	EXHIBITS (In additi									
V	Token pardin					lo \=	11-	1		
Appl	icant's Signature						-			
The	sum of \$, 201	was	s paid b	y the	above-named	applicant				
						City of	Fort	Lauderd	ale	
==			=For Offic	ial City	Use Only=====		====	=====		
Mari	ine Advisory Board A	ction			Commissi	ion Action				
Formal Action taken on					Formal Action taken on					

Recommendation_ Action

EXHIBIT II TABLE OF CONTENTS

TABLE OF CONTENTS

	PAGE
WARRANTY DEED	1
PROJECT PLANS	2
ZONING AERIAL	3
SUMMARY DESCRIPTION	4
SITE PHOTOGRAPHS	5
ORIGINAL SURVEY	6
DISTANCE EXHIBIT	7

EXHIBIT III WARRANTY DEED

INSTR # 111772671, OR BK 50125 PG 1493, Page 1 of 1, Recorded 08/29/2013 at 03:21 PM, Broward County Commission, Doc. D: \$0.70 Deputy Clerk 3110

RELORD AND RETURNED This Document Prepared By: PATRICK G. KELLEY, ESO.
PATRICK G. KELLEY, P.A.
1401 E. Broward Blvd., #2
Ft. Lauderdale, FL 33301

Parcel ID Number: 504213-03-0610

Warranty Deed

This Indenture.

Made this

, 2013 A.D.,

Between

VICTOR DOUDINE, a single man

of the County of Broward

State of Florida

, grantor, and

1524 LAND, LLC, a Florida limited liablity company whose address is: 3308 NE 16th Place, Fort Lauderdale, FL 33305

day of

of the County of Broward

State of Florida

, grantee.

Witnesseth that the GRANTOR, for and in consideration of the sum of

DOLLARS,

and other good and valuable consideration to GRANTOR in hand paid by GRANTEE, the receipt whereof is hereby acknowledged, has granted, bargained and sold to the said GRANTEE and GRANTEE'S heirs, successors and assigns forever, the following described land, situate, lying and being in the County of Broward State of Florida Lot 4, Block 9, HARBOR BEACH UNIT TWO, according to the plat thereof,

as recorded in Plat Book 21, Page 18, of the Public Records of Broward County, Florida.

Subject to zoning and/or restrictions and prohibitions imposed by governmental authority; restrictions, easements and other matters appearing on the plat and/or otherwise common to the subdivision and all matters set forth in the Declaration of Condominium; and taxes for the year 2013 and subsequent years.

Conveyance between related parties of unencumbered property, therefore, minimum documentary stamps are affixed. The Grantor is the sole member of the Grantee

and the grantor does hereby fully warrant the title to said land, and will defend the same against lawful claims of all persons whomsoever. In Witness Whereof, the grantor has hereumo set his hand and scal the day and year first above written.

Signed, sealed and delivered in our presence:

Printed Name: Witness

PATRICK G. KELLEY

VICTOR DOUDINE P.O. Address: 3308 NE 16th Place

Fort Lauderdale, FL 33305

Printed Name:

BRIAN

Witness STATE OF

COUNTY OF

The foregoing instrument was acknowledged before me this 27th day of AG74PF

,2013 by

VICTOR DOUDINE

who is personally known to me or who has produced

as identification.



Printed Name: Notary Public My Commission Expires:

FLORIDA DEPARTMENT OF STATE DIVISION OF CORPORATIONS

Detail by Entity Name

Florida Limited Liability Company

1524 LAND, LLC

Filing Information

Document Number L13000073317

FEI/EIN Number N/A

Date Filed 05/17/2013

FL **State**

Status ACTIVE

Principal Address

3308 NE 16TH PLACE

FT. LAUDERDALE, FL 33305

Mailing Address

3308 NE 16TH PLACE

FT. LAUDERDALE, FL 33305

Registered Agent Name & Address

DOUDINE, VICTOR 3308 NE 16TH PLACE

FT. LAUDERDALE, FL 33305

Authorized Person(s) Detail

Name & Address

Title MGRM

DOUDINE, VICTOR 3308 NE 16TH PLACE FT. LAUDERDALE, FL 33305

Annual Reports

Report Year **Filed Date** 2014 02/14/2014

Document Images

02/14/2014 -- ANNUAL REPORT

View image in PDF format

EXHIBIT IV SUMMARY DESCRIPTION

Summary Description 1524 S Ocean Drive TCG Project No. 14-0034

The project site is located along the Mayan Lake at 1524 S Ocean Drive, in Section 13, Township 50, Range 42, in the City of Ft. Lauderdale, Broward County, Florida

The property is located along the Mayan Lake, which are tidal waters. The nearest direct connection to the Atlantic Ocean is 0.7 miles to the south at Port Everglades. As the project site is located along the Mayan Lake, the incoming tidal waters (flood) at the site move to the north and the outgoing waters (ebb) move to the south.

The subject site currently consists of an existing coral rock seawall. The proposed project is the construction of a wood marginal dock, wood "L" dock, and installation of a boat lift. As measured from the property line, the proposed boatlift will encroach more than 25' from the property line into Mayan Lake. As these distances are over the allowable 25' distance into the waterway from the property line, the proposed boatlift will require a variance waiver.

The proposed project has been permitted through the Florida Department of Environmental Protection (06-0328244-001). Application processing with the Broward County Environmental Protection & Growth Management Department (DF14-1136) is complete and license issuance is anticipated in the near future.


The following four (4) matters provide justification for this waiver request:

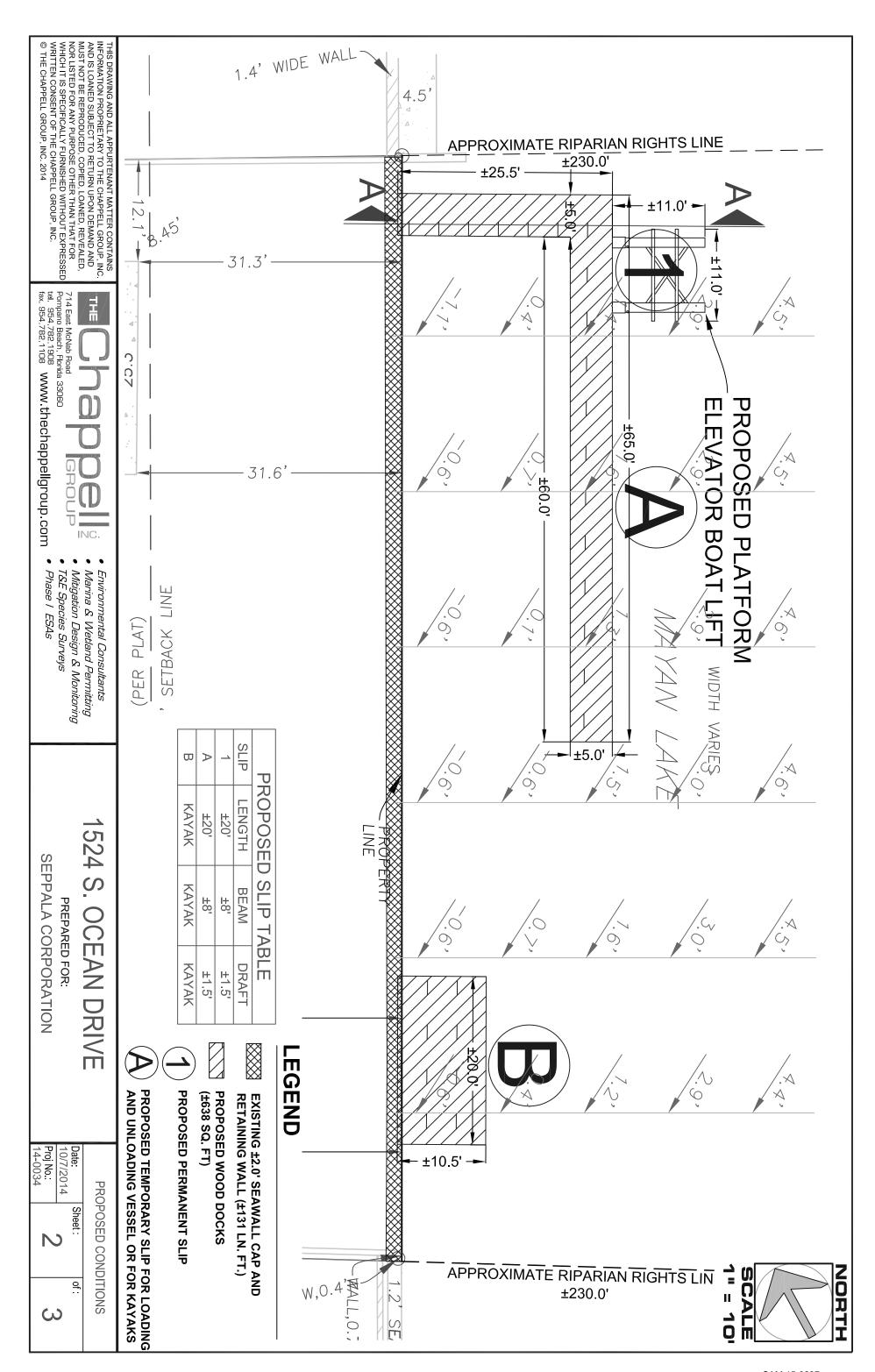
- 1. All boat slips and structures will not exceed 30% of the width of the waterway.
- 2. The distance out into Mayan Lake is necessary for mooring the proposed vessel in adequate depths.
- 3. As seagrasses were observed in the vicinity, dredging is not a feasible alternative due to potential impacts of the protected resource.
- 4. The proposed location of the boatlift is consistent with the adjacent properties.

If this waiver is approved, the applicant will comply with all necessary construction requirements stated in Section 47-19.3 (C)(D)(E).

PROPOSED STRUCTURES	STRUCTURE DISTANCE FROM PROPERTY LINE	PERMITTED DISTANCE WITHOUT WAIVER	DISTANCE REQUIRING WAIVER
Boat Lift	±36.0'	25'	±11.0'

EXHIBIT V PROJECT PLANS





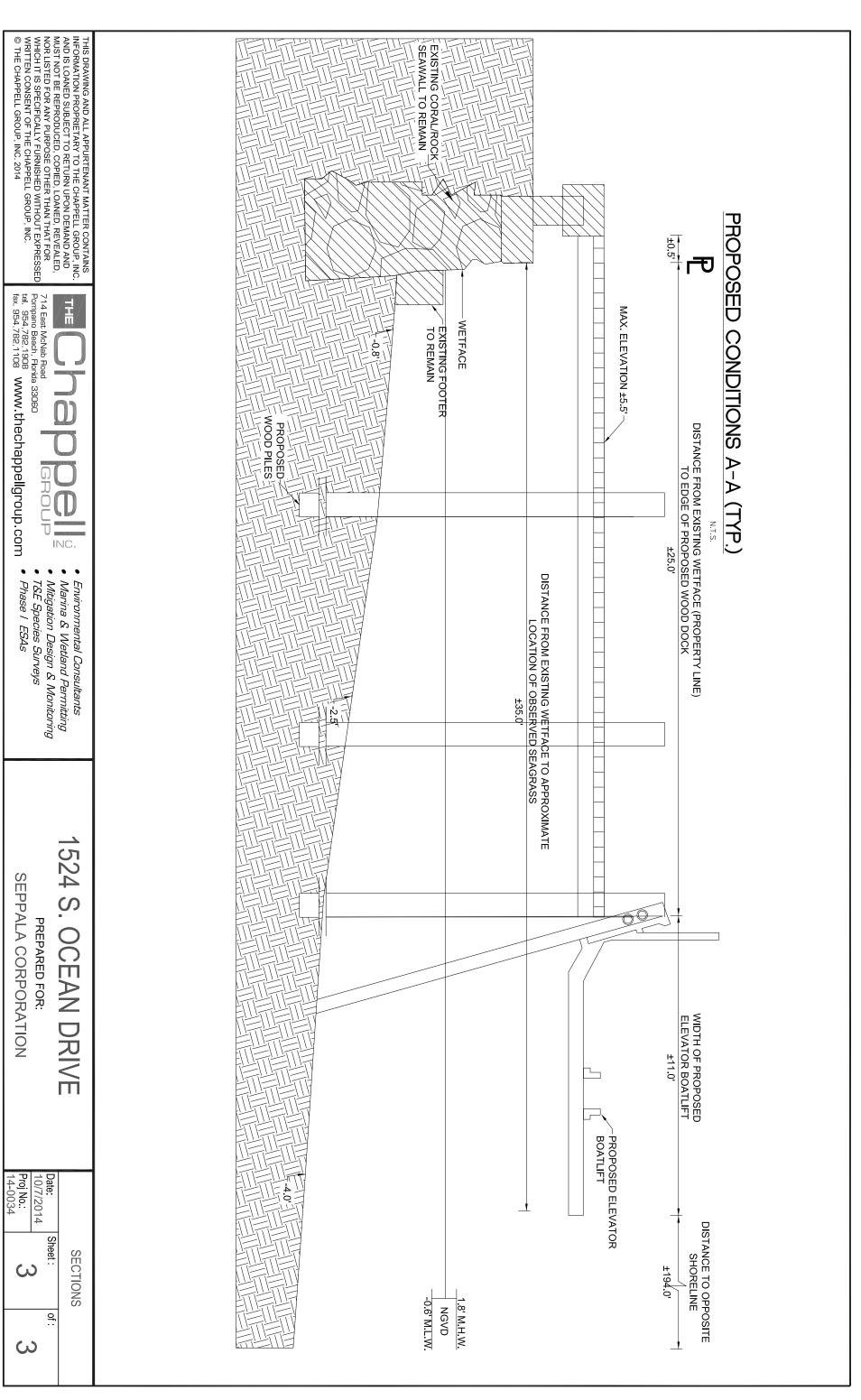


EXHIBIT VI SITE PHOTOGRAPHS



1. Southern corner of the subject site, facing north. Note existing seawall and footer.



2. Northern corner of the subject site, facing south. Note shallow depths along the existing seawall.



3. Aerial photo taken from the north of the subject site, facing south.



4. Aerial photo taken from the south of the subject site, facing north.

EXHIBIT VII ORIGINAL SURVEY

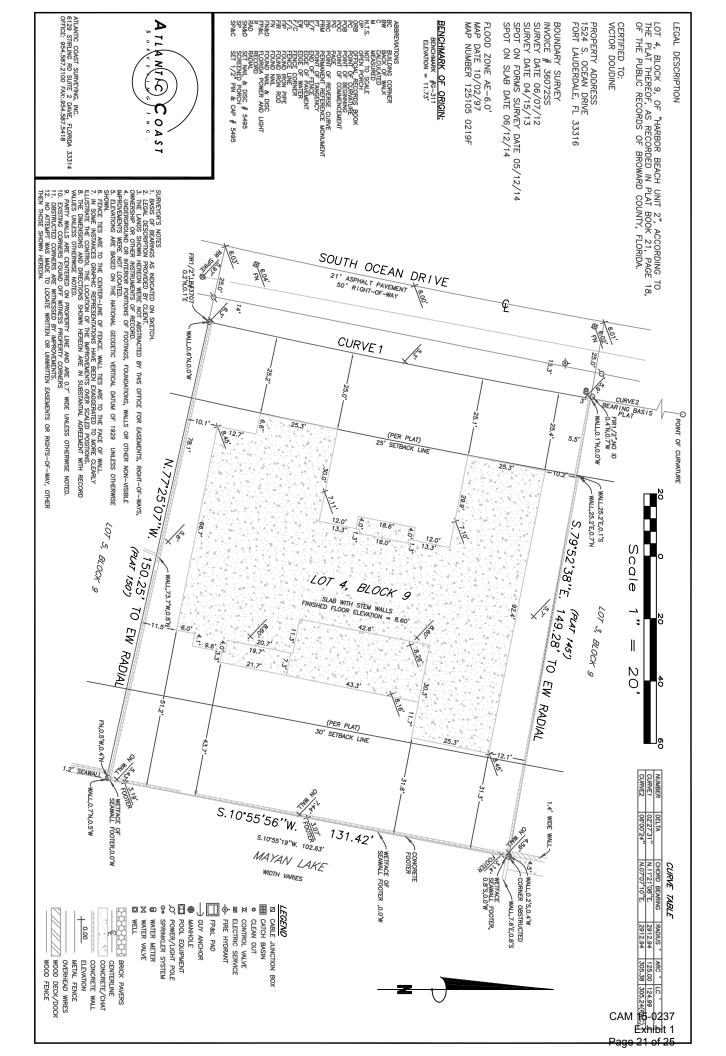
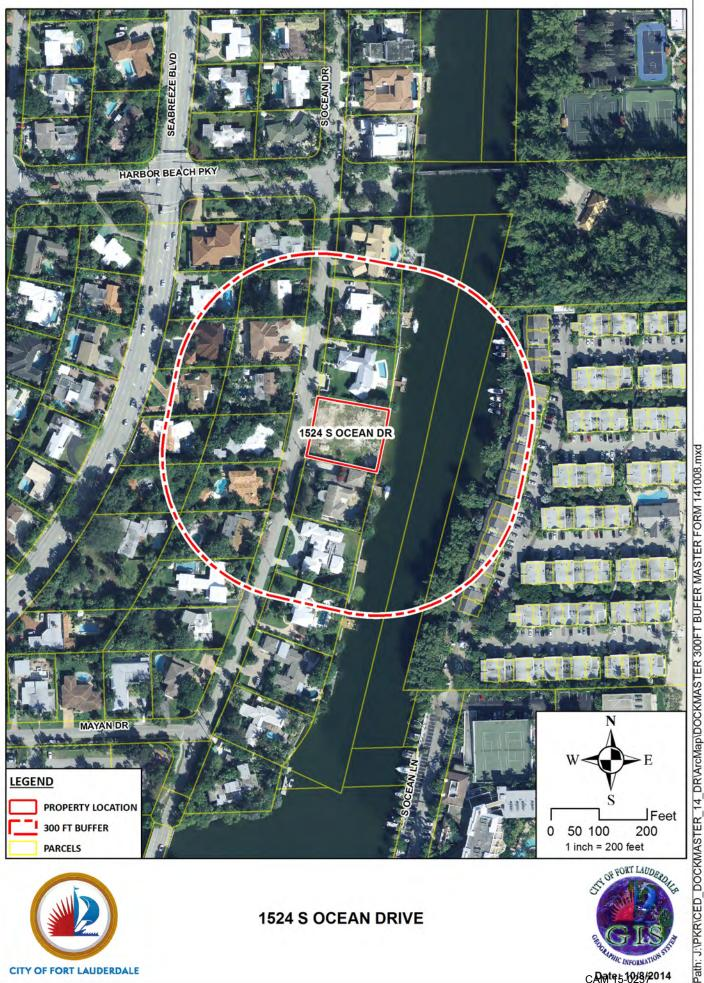


EXHIBIT VIII ZONING AERIAL





1524 S OCEAN DRIVE



Exhibit 1 Page 23 of 25

EXHIBIT IX DISTANCE EXHIBIT

THIS DRAWING AND ALL APPURTENANT MATTER CONTAINS INFORMATION PROPRIETARY TO THE CHAPPELL GROUP, INC. AND IS LOAMED SUBJECT TO RETURN UPON DEMAND AND MUST NOT BE REPRODUCED, COPIED, LOANED, REVEALED, NOR LISTED FOR ANY PURPOSE OTHER THAN THAT FOR WHICH IT IS SPECIFICALLY FURNISHED WITHOUT EXPRESSED WRITTEN CONSENT OF THE CHAPPELL GROUP, INC.

© THE CHAPPELL GROUP, INC. 2014 714 East McNab Road IGROUP
Pompano Beach, Florida 33060
tel. 954.782.1908 www.thechappellgroup.com APPROXIMATE RIPARIAN RIGHTS LINE INC. Environmental Consultants
Marina & Wetland Permitting
Mitigation Design & Monitoring T&E Species Surveys Phase | ESAs 30% LINE OF WATERWAY CITY'S 25' LINE 1524 S. SEPPALA CORPORATION APPROXIMATE RIPARIAN RIGHTS LINE PREPARED FOR: OCEAN DRIVE Proj No. 14-0034 Date: 10/7/2014 DISTANCE EXHIBIT 1" = 30 SCALE NORTH