# THIRD AMENDMENT TO PERMIT AND LICENSE AGREEMENT (REVOCABLE LICENSE)

THIS IS A SECOND AMENDMENT to the Revocable License granted this \_\_\_\_\_\_ day of April 15, 2014 by and between:

CITY OF FORT LAUDERDALE, a Florida municipal corporation, 100 North Andrews Avenue, Fort Lauderdale, Florida 33301, hereinafter, "CITY",

and

**B-CYCLE, LLC,** a Delaware Limited Liability Company authorized to do business in the State of Florida, whose principal address is 801 WEST Madison Street, Waterloo, WI 53594, hereinafter "LICENSEE".

WHEREAS, CITY granted LICENSEE a Revocable License on July 6, 2011 for the implementation, installation, operation, maintenance, repair and replacement, from time to time of the Bicycle-Sharing Stations on Property described in said Revocable License; and

WHEREAS, pursuant to Motion at the City Commission meeting of August 21, 2012, CITY and LICENSEE entered into a First Addendum to Revocable License which provided for the expansion of the B-Cycle Sharing Stations; and

WHEREAS, pursuant to Motion at the City Commission meeting of January 7, 2014, CITY and LICENSEE entered into a Second Addendum to Revocable License which provided for the expansion of the B-Cycle Sharing Stations; and

WHEREAS, the City Commission on March 4, 2014 reviewed proposed plans for renovations of the bike station at D.C. Alexander Park. LICENSEE is aware that subsequent relocation of the D.C. Alexander Park bike station will be at LICENSEE'S expense; and

WHEREAS, the City Commission has determined that this Second Amendment of the Revocable License to provide for the expansion of the B-Cycle sharing stations is in the public's best interest; and

WHEREAS, the City Commission of the City of Fort Lauderdale has authorized the execution of this Third Amendment to the Revocable License by the proper government officials by adoption of a motion at its Regular Meeting of April 15, 2014.

NOW, THEREFORE, in consideration of the mutual covenants and conditions contained in this Third Amendment to the Revocable License, and other good and valuable conditions, the receipt and adequacy of which are hereby acknowledged, the parties agree to amend the Revocable License as follows:

- 1. Recitals. The foregoing recitals are true and correct and are hereby ratified, confirmed and incorporated herein.
  - 2. Section 2, entitled *Defined Terms* is hereby amended to read as follows:
  - **2. Defined Terms**. The following terms, as used and referred to herein, shall have the meanings set forth below, unless the context indicates otherwise:

License Area(s) means those areas shown in the attached Composite Exhibits A-1 through A-11 as set forth in that Permit and License Agreement (Revocable License) dated July 2, 2011, and Exhibits A-12 and A-13 as set forth in the First Addendum to Revocable License, dated August 21, 2012 and Exhibits A-14, A-15 & A-16, as set forth in this Second Amendment to Permit and License Agreement (Revocable License) dated January 7, 2014, all where Project Improvements will be constructed, installed, operated, repaired, replaced, from time to time and maintained. The areas show within the License Areas identified as Composite Exhibits A-1 through A-17 are within City owned real property or upon public rights-of-way within the CITY's jurisdiction under the Florida Transportation Code.

- **3.** Section 4, entitled License Areas; General Locations, is amended to include License Areas A-17 B-Cycle Stations as more particularly set forth below and as attached hereto:
  - **4. Project Site Plan Approval Process.** The License Areas are generally located as set forth in the following Composite Exhibits:
    - A-1 Seventeenth Street Causeway West Underdeck
    - A-2 Galt Ocean Mile Beach Community Center
    - A-3 S.E. Fifth Street adjacent to D.C Alexander Park
    - A-4 Earl Lifshey Ocean Park
    - A-5 Esplanade Park (Alternate "A")
    - A-6 George English Park
    - A-7 Art Serve Library at Holiday Park
    - A-8 Las Olas Marina
    - A-9 CRA Property abutting Las Olas Circle & East Las Olas Blvd. (Option #1)
    - A-10 Sebastian Street Parking Lot
    - A-11 Willingham Park
    - A-12 Expanded Sebastian Street Parking Lot
    - A-13 Expanded Willingham Park
    - A-14 Fort Lauderdale Beach South (640 Seabreeze Boulevard)
    - A-15 Oceanside Parking Lot
    - A-16 Northwest Quadrant of the intersection of Bayshore Drive and State Road A-1-A
    - A-17 D.C. Alexander Park on S.E. 5th Street

- **4.** The Effective Date of this Third Amendment shall be upon full execution by the parties after execution hereof is authorized by the City Commission.
- 5. This Third Amendment to the Revocable License shall be recorded at LICENSEE'S sole cost and expense in the Public Records of Broward County, Florida and a copy thereof shall be filed with the City Clerk's Office and the City Attorney's Office of the City.
- 6. In the event and to the extent of conflict between the terms and conditions of this Third Amendment and the terms and conditions of the underlying Revocable License, as amended by the First Addendum, then, to the extent of such conflict the terms and conditions of this Second Amendment shall supersede and prevail over the terms and conditions of the underlying Revocable License, as previously amended.
- 7. Subject to the terms hereof, CITY and LICENSEE ratify and confirm the Revocable License, as amended in this Second Amendment.

IN WITNESS OF THE FOREGOING, the parties have set their hands and seals the day and year first above written.

•	CITY:
WITNESSES:	CITY OF FORT LAUDERDALE, a municipal corporation of the State of Florida:
Witness Print Name	By
Witness Print Name	By LEE R. FELDMAN, City Manager
(CORPORATE SEAL)	ATTEST:
	JONDA K. JOSEPH, City Clerk
	Approved as to form:
	ROBERT B. DUNCKEL Assistant City Attorney

COUNTY OF BROWARD:	•
	as acknowledged before me this HN P. "JACK" SEILER, Mayor of the City of Florida. He is personally
(NOTARY SEAL)	Notary Public, State of Florida (Signature of Notary taking Acknowledgment
	Name of Notary Typed, Printed or Stamped
	My Commission Expires:
	Commission Number
STATE OF FLORIDA: COUNTY OF BROWARD:	
<b>—</b> •	as acknowledged before me this R. FELDMAN, City Manager of the City of Florida. He is
(NOTARY SEAL)	oan.
	Notary Public, State of Florida (Signature of Notary taking Acknowledgment
	Name of Notary Typed, Printed or Stamped

My Commission Expires:

Commission Number

	LICENSEE:
WITNESSES:	B-Cycle, LLC, a Delaware Limited Liabilit Company authorized to do business in the State of Florida
WITHLOOLS.	By: TREK BICYCLE CORPORATION, a Wisconsin corporation, in its capacity a Manager for B-Cycle, LLC
	By: President's Signature
[Witness print or type name]	
	Print Name
[Witness print or type name]	
STATE OF: COUNTY OF:	
	vas acknowledged before me this
, 2014, by	and
	_, as and respectively of B-CYCLE, LLC, an Delaware Limited nown to me or have produced
as identification and did not take an oath.	
(NOTARY SEAL)	Notary Public, State of Florida (Signature of Notary taking Acknowledgment)
	Name of Notary Typed, Printed or Stamped
	My Commission Expires:
	Commission Number

L:\REALPROP\REV\_LIC\2014\B Cycle\B-Cycle 3rd Amendment.docx

# **B-CYCLE BIKE SHARE PROGRAM**

# STATION #: DC ALEXANDER PARK

501 S. Ft. Lauderdale Beach Blvd. FORT LAUDERDALE, FL

- 1. APPLICATION
- 2. LETTER/NARRATIVE
- 3. LAND USE MAP & ZONING MAP
- 4. UTILITY MAPS
- 5. RENDERING PHOTOS AND SAMPLE STATION, SITE PLAN DRAWING
- 6. AERIAL PHOTO
- 7. PRICING STRUCTURE
- 8. S-2.0 STATION PLAN & ELEVATIONS
- 9. S-2.1 STATION PLAN DOCK LAYOUT (MULTIPLE)
- **10.B-CYCLE SIGN SPECIFICATIONS**



# **Bicycle Sharing Facility Station**

# Site Plan Review Application

Cover: Deadline, Request Type, and Fees Page 1: Applicant Information Sheet

Page 2: Applicant information She

Page 3: Technical Specifications For Plan Submittal

Page 4: Submittal Checklist

**DEADLINE:** Submittals must be received by 4:00 PM each business day. Pursuant to Section 47-24.1(1), the Department will review all applications to determine completeness within five (5) business days. Applicants will be notified via email, if plans do not meet the submittal requirements and if changes are required.

**FEES:** All applications for development permits are established by the City Commission, as set forth by resolution and amended from time to time. In addition to the application fee, any additional costs incurred by the City including review by a consultant on behalf of the City, or special advertising costs shall be paid by the applicant. Any additional costs, which are unknown at the time of application, but are later incurred by the City, shall be paid by the applicant prior to the issuance of a development permit.

REQUEST TYPES (check all that apply):		
One Location	\$	100.00
Annual Renewal – One Location	<b>\$</b>	100.00

# Page 1: Bicycle Sharing Facility Station - Applicant Information Sheet

INSTRUCTIONS: The following information is requested pursuant to the City's Unified Land Development Regulations (ULDR). The application must be filled out accurately and completely. Please print or type and answer all questions. Indicate N/A if does not apply.

esekonodara, za aser	
મિકાલ (વે (વેપાણ) લિલાક પશ્ચિમાં છે.	
OTE: If AGENT is to represent OWNE	R, notarized letter of consent is required
kipilkeni kepant Rance 🕏	Jeffrey/theteon
kiepileenk <i>ilk</i> eende Slegenoor	Cell second
Steres den sere vira 🗆 💈	1/40/NE 7 Ave., Unit 4 Fort Lauderdale FL
Carron 9 3	norkelson@browardbcycle.com
	954-540-7609
ઉપાદાએ ઉપાદ (૧૦૧૬) મામિકા 🖺	
gregorijak <u>anis.</u> Pevelopnici letaratori / peters.	Broward B-Cycle DC Alexander Park
gevelopineginggogiousavejess. Fepplika Giblioto	
	DC Alexander Park
io uzvojenembije i	
A TABLE OF THE PARTY OF THE PAR	
Request / Petenpeen : ( Liveram	Solar-powered bicycle share facility expansion of 8 to total capacity of 19 docks
All cimbections must comp with the following Gr	
van ne follevine Çi Olemater Steden	DIVISION I. DICICLE-SHARING PACIFITIES
Lesingel of Lecoustoniu	CRAC
ខែក្រោម វិសាព្រែក្រែក្រែព្រែក 🚊	ABA
evnenkylicari rogreny 🕏 💆	Right of way
	'
OTE: State north, south, east or west i	
Setbacks/Yards	Proposed
rong etal deze deze	
Sign of the state	

# Page 2: Required Documentation / Submittal Checklist

One	(1) co <sub>l</sub>	py of	the fo	llow	ing do	cum	ents:							
0	Complete	ed appli	cation (all	pages	must be fi	led out	where app	licab	e) ·	······································				
	Applicant signature and agent letter													
	Color ph	otograp	hs of the	entire pr	roperty an	d all sur	rounding p	rope	rties, d	ated and	labeled and	identified as	to orientation	n,
Six (	5) sign	ned a	nd se	aled	sets, (	1 se	t 24" x	36	", 4	sets a	t 11" x	17")		
0	Narrative describing program specifics, to include, but not be limited to, hours of operation. Narratives must be on letterhead, dated, and with author indicated.													
	Land Use and Zoning maps indicating all properties within 700 ft. of the subject property. These should be obtained from the Urban Design & Planning Office, 700 NW 19 Avenue, 954-828-3286. Site should be highlighted or marked clearly to easily locate the parcel.													
	Cover st	neet on	plan set t	state (	project na	me and	table of co	nten	ts.					
	existing of Built draw proposed	conditio wings v i projec	ns; survey	must l dimer e. <u>Do</u>	be As-Bui nsion and not inclu	it and T	opographic e from lar	c wit	h Ŕigh rk. Th	t-of-Way e survey	and Easem or as-built	e signed an ent Vacations drawings sho ncluded in th	s Excluded Sould consist	OR As
	Aerial pl	noto inc	licating all	proper	ties within	700 ft.	of the subje	ect p	roperty	. Must be	clear and c	urrent with si	le highlighted	<b>1.</b>
	Plans	"A"	thru	"F"	with	all	element	S	as	listed	under	Technical	Specific	ations
		Α.	Site Pla	1				D.		onal Ren	-			
		Bi. Ca	Details Elevatio	ns				E.	Land	scape	Plans	<b>as</b> .	арр	olicable
Note:	All copy s	sets mu	st be clea	r and le	gible.									
Note:	Plans mu	ıst be b	ound, star	led and	foided to	8 ½" x	11". Allino	on-pi	an doc	uments a	hould be 8 !	∕₂" x 11" and s	stapled or bo	und.
											•			
Appl	icant's	: Affi	davit	1				G	aff l	ntake	Reviev	, in the second		
lackno	wiedge th al Specifi	at the F	Required	Docum oplicati	entation on are m	and et						Division us	e only:	
		$\alpha$	-	د ا	le.									
Print Ni	7	۱۱۱۸ <u>م.</u> مستمور			144.5			Da			18			
	1 ////~	4	4				i .	Re	elved	By _	(1) (A) (1)	ATT CONTRACTOR	GARAGE ST	į.
Signer	#/=		1126		300.20				տ Ֆբ					
//						. 16	7	Re'	lewec	By _			(A)	
	17	12	7-7	3				٠.	ia No		<b>建设定</b>	197	1	

## Page 3: Technical Specifications For Plan Submittal

#### A. SITE PLAN

- Title Block including project name and design professional's address and phone number
- 2.Scale (1" = 30' min., must be engineer's scale)
- 3. North Indicator
- 4.Drawing and revision dates, as applicable
- 5. Full legal description
- 6.Site Plan Data Table
- Current use of property
- Land Use designation
- Zoning designation
- · Site area (sq. ft. and acres)
- Parking data: existing and proposed (if applicable)
- Setback table
- Open space impacts
- · Vehicular use area impacts
- Landscape area impacts

### 7.Site Plan Features (graphically indicated)

- Municipal boundaries (if applicable)
- Zoning designation of adjacent properties with current use listed
- · Property lines (dimensioned)
- Building outlines of all on-site structures (dimensioned)
- Driveways, parking areas, pavement markings (including existing parking and handicapped spaces as applicable)
- On-site light fixtures
- Dimension all pedestrian walkways (including public sidewalks and on-site pedestrian paths)
- Project signage
- On-site fire hydrants
- Easements (as applicable, for both above and below ground utilities)
- Other site elements (as applicable)

#### **B. ELEVATIONS**

- 1. Include proposed signage
- 2. Typical elevations of the Bicycle Sharing Facility Station

## C. LANDSCAPE PLAN AS APPLICABLE

- 1. Site Plan Information (in tabular form on plans)
- Title block including project name and design professional's address and phone number
- 3. Scale (1" = 30' min, must be engineer's scale)
- 4. North indicator
- 5. Drawing and revision dates, as applicable
- 6. Landscape Plan Information (in tabular form on plans)
  - Site area (sq. ft. and acres)
  - Perimeter landscape area (including buffers adjacent to ROW)
- 7. Landscape Plan Features (graphically indicated)
- Property lines
- Easements (as applicable)
- Landscape areas with dimensions
- Existing trees and palms, their names and sizes (indicate whether they are to remain, be relocated, or removed)
- Names and locations for all proposed trees, shrubs and groundcover, with quantities noted at each location
- Plant list (note species, sizes, quantities and any appropriate specifications)
- Site elements (buildings, parking areas, sidewalks, signs, fire hydrants, light fixtures, drainage structures, curbing, all utilities both above and below ground)
- · Grading (swales, retention areas, berms, etc.)



December 27, 2013

Mr. Randall C. Robinson, Jr. Planner II City of Fort Lauderdale, Planning & Zoning Department 700 NW 19<sup>th</sup> Ave. Fort Lauderdale, FL 33311

Re:

B-Cycle Bike Sharing Facility Permit Narrative of Program B-Station DC Alexander Park 501 Fort Lauderdale Beach Blvd.

Dear Mr. Robinson:

Broward B-cycle, the bike-sharing program, seeks the permission of the city of Fort Lauderdale to expand the service to DC Alexander Park.

Access, fees and service hours at this station, to be known as "DC Alexander Park" will be consistent with all existing stations and in accordance with existing agreements between B-cycle and both the City of Fort Lauderdale and Broward County, and of which your office already has a copy. B-cycles will be available to both members and non-members for check-outs from 5:00 am until 12:00 midnight each day of the year and may be returned to this or any other B-station 24 hours per day. This site will increase the number of B-cycle bicycles accessible for bike sharing within the City of Fort Lauderdale by 8 total docks to a total of 19 docks at this station.

Thank you in advance for your assistance with this project and expediting the Bicycle Sharing Facility permit. If you need any further assistance or any further information regarding this narrative, please feel free to contact me.

Sincerely.

Jeffrey S. Torkelson Broward B-cycle




Exhibit 1 CAM 14-0378 Page 12 of 15



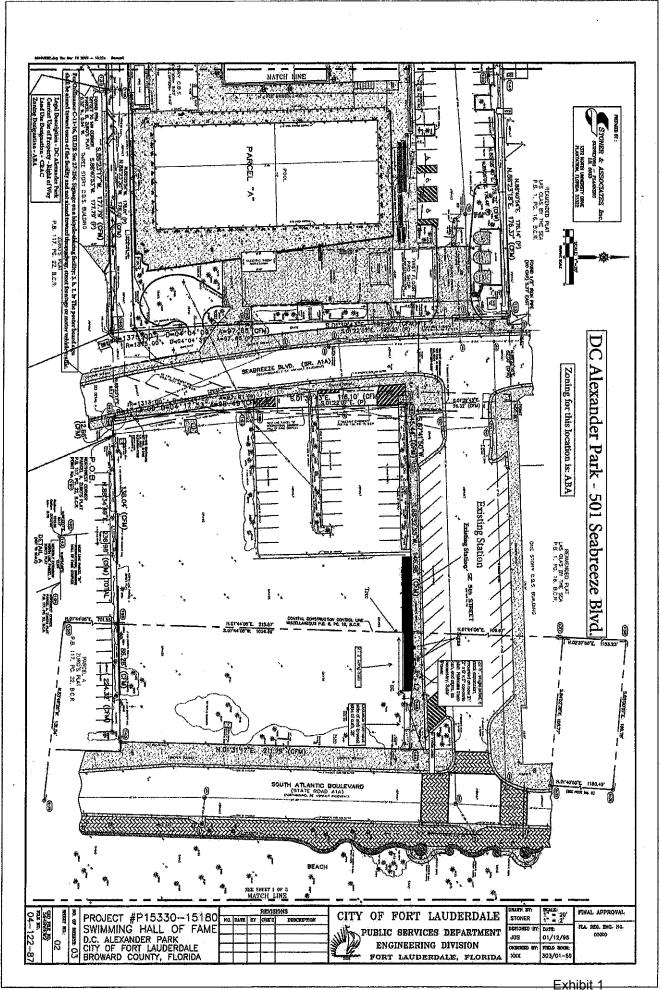


Exhibit 1 CAM 14-0378 Page 13 of 15





CAM 14-0378 Page 15 of 15