ORDINANCE NO. C-23-19

AN ORDINANCE AMENDING SECTION 47-1.6.B. OF THE CITY OF FORT LAUDERDALE, FLORIDA UNIFIED LAND DEVELOPMENT REGULATIONS THROUGH THE REVISION OF THE OFFICIAL ZONING MAP OF CITY OF FORT LAUDERDALE AND SCHEDULE "A" REVISED COMPILATION ATTACHED THERETO AND BY REFERENCE MADE A PART THEREOF, SO AS TO REZONE FROM "RS-6.7 – IRREGULAR RESIDENTIAL - COUNTY" DISTRICT, RS-8 - RESIDENTIAL SINGLE FAMILY/LOW MEDIUM DENSITY" DISTRICT AND "CB - COMMUNITY BUSINESS" DISTRICT TO "P - PARKS, RECREATION AND OPEN SPACE" DISTRICT, ALL OF LOTS 9 THROUGH 14, BLOCK 8, "MELROSE PARK SECTION 4", ACCORDING TO THE PLAT THEREOF. AS RECORDED IN PLAT BOOK 29, PAGE 48, OF THE PUBLIC RECORDS OF BROWARD COUNTY, FLORIDA, LESS THE NORTH 100 FEET THEREOF AND ALL OF "WESTWOOD TERRACE" ACCORDING TO THE PLAT THEREOF, AS RECORDED IN PLAT BOOK 10, PAGE 38, OF THE PUBLIC RECORDS OF BROWARD COUNTY, FLORIDA, AND A PORTION OF THE NE 1/4 OF SECTION 18, TOWNSHIP 50 SOUTH, RANGE 42 EAST, LOCATED WEST OF SOUTHWEST 31ST AVENUE, NORTH OF DAVIE BOULEVARD, EAST OF SOUTHWEST 35TH AVENUE AND SOUTH OF JACKSON BOULEVARD, ALL SAID LANDS BEING IN THE CITY OF FORT LAUDERDALE, BROWARD COUNTY. FLORIDA, **PROVIDING FOR** CONFLICTS. PROVIDING FOR SEVERABILITY, **AND** PROVIDING FOR AN EFFECTIVE DATE.

WHEREAS, the applicant, the City of Fort Lauderdale, applied for the rezoning of the property specifically described in Exhibit "A" attached hereto and incorporated herein; and

WHEREAS, on December 21, 2022, the Planning and Zoning Board (PZ Case No. UDP-Z22026) recommended that the City Commission of the City of Fort Lauderdale ("City Commission") approve the rezoning of the property described in Exhibit "A" attached hereto and also recommended an amendment of the Official Zoning Map of the City of Fort Lauderdale and Schedule "A" referenced in Section 47-1.6.B. of the Unified Land Development Regulations to include the rezoned property; and

WHEREAS, the City Clerk provided notice to the public of a public hearing on Tuesday, May 16, 2023 at 6:00 P.M. at Mary N Porter Riverview Ballroom at the Broward Center

for the Performing Arts located at 201 S.W. 5th Avenue, Fort Lauderdale, Florida, for the purpose of hearing any public comment on the rezoning; and

WHEREAS, the City Clerk provided notice to the public of a public hearing on Tuesday, June 6, 2023 at 6:00 P.M. at Parker Playhouse located at 707 N.E. 8th Street, Fort Lauderdale, Florida, for the purpose of hearing any public comment on the rezoning; and

WHEREAS, the public hearings were duly held at the time and place designated after notice was given by publication as required by law, and the City Commission determined that the requested rezoning met the criteria for rezoning.

NOW, THEREFORE, BE IT ORDAINED BY THE CITY COMMISSION OF THE CITY OF FORT LAUDERDALE, FLORIDA:

<u>SECTION 1</u>. The foregoing "WHEREAS" clauses are hereby ratified and confirmed as being true and correct and are hereby made a specific part of this Ordinance.

<u>SECTION 2</u>. The City Commission finds that the application for rezoning meets the criteria in Section 47-24.4. of the Unified Land Development Regulations ("ULDR") as enunciated and memorialized in the minutes of its meetings on May 16, 2023 and June 6, 2023, a portion of those findings are expressly listed as follows:

- A. The zoning district proposed is consistent with the City's Comprehensive Plan. The property is currently zoned RS-6.7 County, RS-8 and CB and has underlying land use designations of Irregular Residential, Low-Medium Residential and Commercial. The Irregular Residential and Low-Medium Residential land uses are intended primarily for dwellings and other land uses in support of the residential environment. The Commercial land use designation is intended for business, retail, service, office, and other commercial enterprises. The proposed Parks, Recreation and Open Space zoning district is consistent with these land use designations.
- B. The changes anticipated by the proposed rezoning will not adversely impact the character of development in or near the area under consideration. The property where the proposed rezoning is to take place is an existing park. Moving forward with the proposed rezoning will make the current park use

consistent with its zoning designation. The character of development of the parcel supports the proposed rezoning.

C. The character of the area proposed is suitable for the uses permitted in the proposed zoning district and is compatible with surrounding districts and uses. Since the current use of the site is a park, the proposed rezoning will ensure the zoning district is compatible with the existing use. Furthermore, the proposed rezoning will enhance the existing surrounding residential and hotel uses by providing park and open space for residents and visitors to enjoy. The character of the surrounding area supports the proposed park use.

<u>SECTION 3</u>. That the City of Fort Lauderdale ULDR together with the Official Zoning Map of the City of Fort Lauderdale and revised Schedule "A", describing the lands lying within each zoning district, as approved on June 18, 1997, and described in Section 47-1.6. of the ULDR, are hereby amended by rezoning from "RS-6.7 – Irregular Residential - County" District, "RS-8 – Residential Single Family/Low Medium Density" District and "CB – Community Business" District to "P – Parks, Recreation and Open Space" District, the following lands, situated in the City of Fort Lauderdale, Broward County, Florida, to wit:

ALL OF LOTS 9 THROUGH 14, BLOCK 8, "MELROSE PARK SECTION 4", ACCORDING TO THE PLAT THEREOF, AS RECORDED IN PLAT BOOK 29, PAGE 48, OF THE PUBLIC RECORDS OF BROWARD COUNTY, FLORIDA, LESS THE NORTH 100 FEET THEREOF AND ALL OF "WESTWOOD TERRACE" ACCORDING TO THE PLAT THEREOF, AS RECORDED IN PLAT BOOK 10, PAGE 38, OF THE PUBLIC RECORDS OF BROWARD COUNTY, FLORIDA, AND A PORTION OF THE NE ½ OF SECTION 18, TOWNSHIP 50 SOUTH, RANGE 42 EAST

Location: West of Southwest 31st Avenue, north of Davie Boulevard, east of Southwest 35th Avenue and south of Jackson Boulevard

More specifically described in Exhibit "A" attached hereto and made a part hereof.

<u>SECTION 4</u>. That the appropriate City officials of the City of Fort Lauderdale shall indicate the zoning upon a copy of the Official Zoning Map, and shall indicate an amendment of Schedule "A" accordingly, with proper reference to this ordinance and date of passage.

<u>SECTION 5</u>. Issuance of a development permit by a municipality does not in any way create any right on the part of an applicant to obtain a permit from a state or federal agency and does not create any liability on the part of the municipality for issuance of the permit if the applicant fails to obtain requisite approvals or fulfill the obligations imposed by a state or federal agency or undertakes actions that result in a violation of state or federal law. All other applicable state or federal permits must be obtained before commencement of the development.

<u>SECTION 6</u>. That if any clause, section or other part of this Ordinance shall be held invalid or unconstitutional by any court of competent jurisdiction, the remainder of this Ordinance shall not be affected thereby, but shall remain in full force and effect.

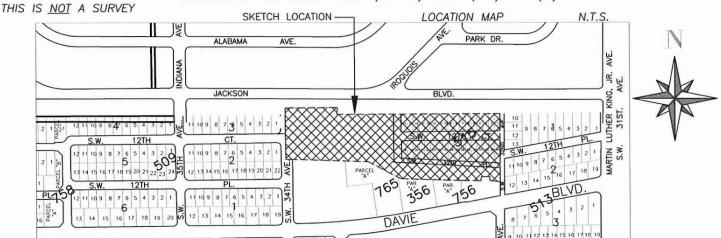
<u>SECTION 7</u>. The ordinances or parts of ordinances in conflict herewith are hereby repealed to the extent of such conflict.

<u>SECTION 8</u>. That this Ordinance shall be in full force and effect ten (10) days from the date of final passage.

PASSED FIRST READING this 16 th department of the passed second reading this		
ATTEST:	Mayor DEAN J. TRANTALIS	
City Clerk DAVID R. SOLOMAN		

SKETCH AND DESCRIPTION

REZONING PETITION FROM (RS-8) AND (CB) TO (P)



DESCRIPTION SHIRLEY SMALL PARK REZONING (RS-8) TO (P)

LOTS 9 THROUGH 14, BLOCK 8, MELROSE PARK SECTION 4, ACCORDING TO THF PLAT THEREOF AS RECORDED IN PLAT BOOK 29, PAGE 48 OF THE PUBLIC RECORDS OF BROWARD COUNTY, FLORIDA, LESS THE NORTH 100.00 FEET THEREOF AND ALL OF WESTWOOD TERRACE, ACCORDING TO THE PLAT THEREOF AS RECORDED IN PLAT BOOK 10, PAGE 38 OF SAID PUBLIC RECORDS AND A PORTION OF THE NORTHEAST ONE QUARTER (NE 1/4) OF SECTION 18, TOWNSHIP 50 SOUTH, RANGE 42 EAST, BROWARD COUNTY, FLORIDA. BEING MORE PARTICULARLY DESCRIBED AS FOLLOWS:

BEGINNING AT THE NORTHWEST CORNER OF THE NORTHEAST ONE QUARTER (NE 1/4) OF THE NORTHWEST ONE QUARTER (NW 1 /4) OF THE NORTHEAST ONE QUARTER (NE 1/4) OF SAID SECTION 18; THENCE SOUTH 88'04'22" WEST ALONG THE SOUTH BOUNDARY OF SAID LOT 9, A DISTANCE OF 22.79 FEET TO THE SOUTHWEST CORNER OF SAID LOT 9; THENCE NORTH 01'47'19" WEST ALONG THE WEST BOUNDARY SAID LOT 9, A DISTANCE OF 34.38 EEET; THENCE NORTH 87'58'23" EAST ALONG A LINE 100.00 FEET SOUTH OF AND PARALLEL WITH, WHEN MEASURED AT RIGHT ANGLES TO, THE NORTH BOUNDARY OF SAID BLOCK 8, A DISTANCE OF 420.12 FEET TO A POINT ON THE EAST BOUNDARY OF SAID LOT 14; THENCE SOUTH OF SAID BLOCK 8 AND ALONG SAID EAST BOUNDARY, A DISTANCE OF 35.11 FEET TO THE SOUTHEAST CORNER OF SAID LOT 14; THENCE NORTH 88'04'22" EAST ALONG THE SOUTH BOUNDARY OF SAID BLOCK 8, MELROSE PARK—SEC.3, ACCORDING TO THE PLAT THEREOF AS RECORDED IN PLAT BOOK 29, PAGE 28 OF SAID PUBLIC RECORDS, A DISTANCE OF 844.50 FEET TO THE NORTHEAST CORNER OF LOT 1 OF SAID PLAT OF WESTWOOD TERRACE, SAID POINT ALSO BEING THE NORTHEAST CORNER OF THE NORTHWEST ONE QUARTER (NW 1/4) OF THE NORTHEAST ONE Q ALONG THE EAST LINE OF SAID NORTHWEST ONE QUARTER (NW ¼) OF THE NORTHEAST ONE QUARTER (NE 1/4) OF THE NORTHEAST ONE QUARTER (NE 1 /4), A DISTANCE OF 362.97
FEET TO A POINT LYING 110 FEET NORTH OF THE NORTH RIGHT OF WAY LINE FOR DAVIE BOULEVARD; THENCE SOUTH 78'15'37" WEST, A DISTANCE OF 125.00 FEET TO A POINT LYING 109.1 FEET NORTH OF SAID NORTH RIGHT OF WAY LINE; THENCE NORTH 01'32'25" WEST ALONG A LINE 123 FEET WEST OF AND PARALLEL WITH, WHEN MEASURED AT RIGHT ANGLES TO, SAID EAST LINE OF SAID NORTHWEST ONE QUARTER (NW 1/4) OF THE NORTHEAST ONE QUARTER (NE 1/4) OF THE NORTHEAST ONE QUARTER (NE 1/4), A DISTANCE OF 26.14 FEET; THENCE NORTH 88'59'36" WEST, A DISTANCE OF 92.07 FEET; THENCE SOUTH 01'32'25" EAST ALONG A LINE 215 FEET WEST OF AND PARALLEL WITH, WHEN MEASURED AT RIGHT ANGLES THENCE NORTH 88'59'36" WEST, A DISTANCE OF 92.07 FEET; THENCE SOUTH 01'32'25" EAST ALONG A LINE 215 FEET WEST OF AND PARALLEL WITH, WHEN MEASURED AT RIGHT ANGLES TO, SAID EAST LINE, A DISTANCE OF 26.86 FEET TO THE NORTHEAST CORNER OF PARCEL "A", FRAM — DAVIE PLAT, ACCORDING TO THE PLAT THEREOF AS RECORDED IN PLAT BOOK 132, PAGE 35 OF SAID PUBLIC RECORDS; THENCE NORTH 88'58'16" WEST ALONG THE NORTH BOUNDARY OF SAID PARCEL "A", AND ALONG THE NORTH BOUNDARY OF PARCEL "A", DAVIE — STRIP PLAT, ACCORDING TO THE PLAT THEREOF AS RECORDED IN PLAT BOOK 140, PAGE 44 OE SAID PUBLIC RECORDS AS MONUMENTED IN THE FIELD, A DISTANCE OF 345.08 FEET; THENCE NORTH 67'31 '56" WEST ALONG THE NORTHWEST BOUNDARY OF SAID PARCEL "A", DAVIE — STRIP PLAT AND ALONG THL NORTHEAST BOUNDARY OF PARCEL "A", "MUSIC ARTS PLAT", ACCORDING TO THE PLAT THEREOF AS RECORDED IN PLAT BOOK 136, PAGE 33 OF SAID PUBLIC RECORDS, A DISTANCE OF 223.29 FEET TO THE NORTH CONNER OF SAID PARCEL "A", "MUSIC ARTS PLAT"; THENCE SOUTH 88'59'36" EAST ALONG THE CENTERLINE OF SAID COUNTY ROAD, A DISTANCE OF 144.77 FEET TO A POINT ON THE EAST BOUNDARY LINE OF THE NORTHEAST ONE QUARTER (NE 1/4) OF THE NORTH CONTROL OF SAID PARCEL "A" ALONG SAID EAST BOUNDARY LINE, A DISTANCE OF 80.38 FEET TO A POINT ON THE WEST BOUNDARY LINE OF SAID NORTHWEST ONE QUARTER (NE 1/4). A DISTANCE OF 80.38 FEET TO A POINT ON THE WEST BOUNDARY LINE OF SAID NORTHWEST ONE QUARTER (NE 1/4). THENCE NORTH 03'55'00" WEST NORTHEAST ONE QUARTER (NE 1/4) OF THE NORTHWEST ONE QUARTER (NW 1/4) OF THE NORTHEAST ONE QUARTER (NE 1/4); THENCE NORTH 02'17'31 " WEST ALONG SAID WEST BOUNDARY LINE, A DISTANCE OF 233.76 FEET TO THE POINT OF BEGINNING (1).

SAID LANDS LYING IN THE CITY OF FORT LAUDERDALE, BROWARD COUNTY, FLORIDA AND CONTAINING 402,364 SQUARE FEET OR 9.237 ACRES MORE OR LESS.

DESCRIPTION SHIRLEY SMALL PARK REZONING (CB) TO (P)

A PORTION OF THE NORTH HALF (N ½) OF NORTHEAST ONE QUARTER (NE 1/4) OF SECTION 18, TOWNSHIP 50 SOUTH, RANGE 42 EAST, BROWARD COUNTY, FLORIDA. BEING MORE PARTICULARLY DESCRIBED AS FOLLOWS:

BEGINNING (2) AT THE SOUTHEAST CORNER OF PLAT BOOK 10, PAGE 38, ACCORDING TO THE PLAT THEREOF AS RECORDED IN PLAT BOOK 29, PAGE 48 OF THE PUBLIC RECORDS OF BROWARD COUNTY, FLORIDA AND BEING A POINT ON THE CENTERLINE OF OLD COUNTY ROCK ROAD AS SHOWN ON SAID PLAT; THENCE SOUTH 01'32'25" EAST ALONG THE EAST LINE OF SAID NORTHWEST ONE QUARTER (NW 1/2) OF THE NORTHEAST ONE QUARTER (NE 1/4) OF THE NORTHEAST ONE QUARTER (NE 1 /4), A DISTANCE OF 53.59 FEET TO A POINT LYING 110 FEET NORTH OF THE NORTH RIGHT OF WAY LINE FOR DAVIE BOULEVARD; THENCE SOUTH 78'15'37" WEST, A DISTANCE OF 125.00 FEET TO A POINT LYING 109.1 FEET NORTH OF SAID NORTH RIGHT OF WAY LINE; THENCE NORTH 01'32'25" WEST ALONG A LINE 123 FEET WEST OF AND PARALLEL WITH, WHEN MEASURED AT RIGHT ANGLES TO, SAID EAST LINE OF SAID NORTHWEST ONE QUARTER (NW 1/4) OF THE NORTHEAST ONE QUARTER (NE 1/4), A DISTANCE OF 26.14 FEET; THENCE NORTH 88'59'36" NORTHWEST ONE QUARTER (NW 1/4) OF THE NORTHEAST ONE QUARTER (NE 1/4) OF THE NORTHEAST ONE QUARTER (NE 1/4), A DISTANCE OF 26.14 FEET; THENCE NORTH 8859 6 WEST, A DISTANCE OF 92.07 FEET; THENCE SOUTH 0132'25" EAST ALONG A LINE 215 FEET WEST OF AND PARALLEL WITH, WHEN MEASURED AT RIGHT ANGLES TO, SAID EAST LINE, A DISTANCE OF 26.86 FEET TO THE NORTHEAST CORNER OF PARCEL "A", FRAM — DAVIE PLAT, ACCORDING TO THE PLAT THEREOF AS RECORDED IN PLAT BOOK 132, PAGE 35 OF SAID PUBLIC RECORDS; THENCE NORTH 88'58'16" WEST ALONG THE NORTH BOUNDARY OF FAID PLAT, ACCORDING TO THE PLAT THEREOF AS RECORDED IN PLAT BOOK 140, PAGE 44 OF SAID PUBLIC RECORDS AS MONUMENTED IN THE FIELD, A DISTANCE OF 345.08 FEET; THENCE NORTH 67'31 "56" WEST ALONG THE NORTHWEST BOUNDARY OF SAID PARCEL "A", DAVIE — STRIP PLAT AND ALONG THE NORTHEAST BOUNDARY OF PARCEL "A", "MUSIC ARTS PLAT", ACCORDING TO THE PLAT THEREOF AS RECORDED IN PLAT BOOK 136, PAGE 33 OF SAID PUBLIC RECORDS, A DISTANCE OF 223.29 FEET TO THE NORTH CORNER OF SAID PARCEL "A", "MUSIC ARTS "MUS PLAT" SAID POINT ALSO LYING ON SAID COUNTY ROAD; THENCE SOUTH 88:59:36" EAST ALONG THE CENTERLINE OF SAID COUNTY ROAD, A DISTANCE OF 746.46 FEET TO THE POINT OF

SAID LANDS LYING IN THE CITY OF FORT LAUDERDALE, BROWARD COUNTY, FLORIDA AND CONTAINING 49912 SQUARE FEET OR 1.1458 ACRES MORE OR LESS.

NOTES:

1)DISTANCES ARE BASED UPON SAID PLAT.

2)THIS IS NOT A SKETCH OF SURVEY AND DOES NOT REPRESENT A FIELD SURVEY.

3)SUBJECT TO EXISTING EASEMENTS, RIGHT-OF WAYS, COVENANTS, RESERVATIONS AND RESTRICTIONS OF RECORD, IF ANY

4)THIS SKETCH IS NOT VALID WITHOUT THE SIGNATURE AND ORIGINAL RAISED SEAL OF A FLORIDA LICENSED SURVEYOR AND MAPPER

5)THIS DOCUMENT CONSISTS OF 4 PAGES AND IS NOT VALID OR COMPLETE WITHOUT ALL PAGES. OMPLETE WITHOUT ALL PAGES.

HEREBY CERTIFY THAT THE HEREIN SKETCH AND DESCRIPTION IS TRUE AND CORRECT TO THE BEST OF MY KNOWLEDGE AND BELIEF, PREPARED UNDER MY RESPONSIBLE CHARGE IN ACCORDANCE WITH THE PRACTICE IN CHAPTER 5J-17, FLORIDA ADMINISTRIATIVE, CORES, PURSUANT TO SECTION 472.027.

DATED: OCTOBER 4, 2022

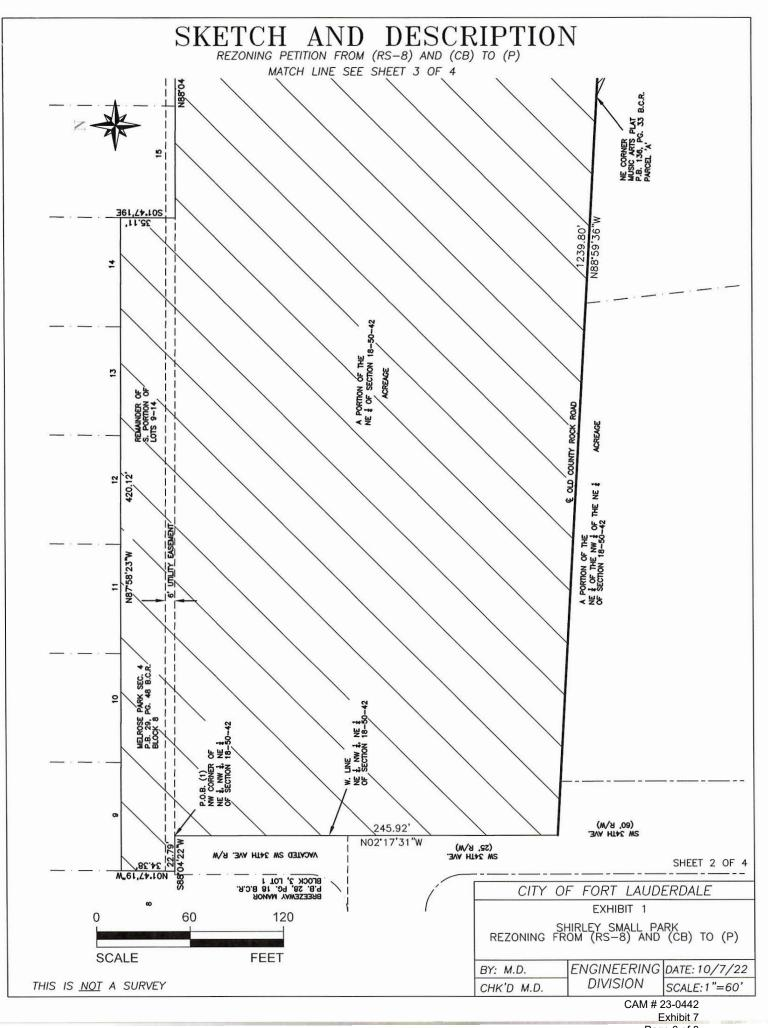
MICHAEL W. DONALDSON PROFESSIONAL SUR STATE OF FLORIDA

aprilled SURVEYOR AND MAPPER NO. 6490

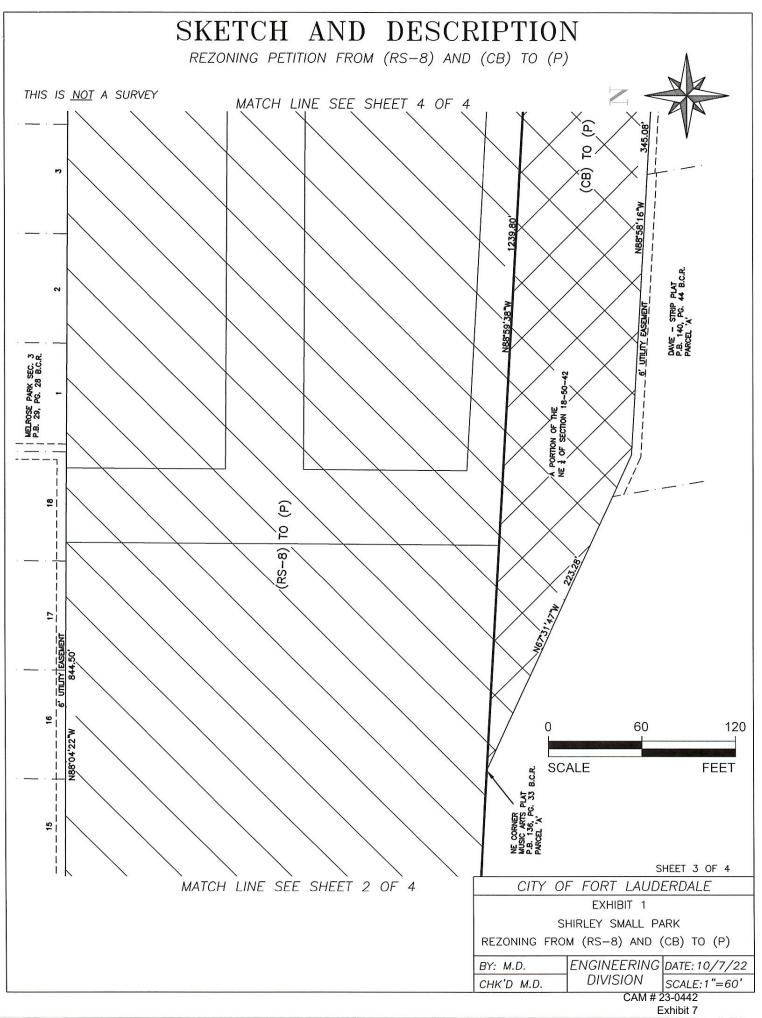
CITY OF FORT LAUDERDALE EXHIBIT 1 SHIRLEY SMALL PARK REZONING FROM (RS-8) AND (CB) TO (P)

ENGINEERING DATE: 10/7/22 BY: M.D. DIVISION CHK'D M.D. SCALE:N.T.S.

SHEET 1 OF 4



Page 6 of 8



Page 7 of 8

DESCRIPTION SKETCH REZONING PETITION FROM (RS-8) AND (CB) TO (P) THIS IS NOT A SURVEY E. LINE NW 1, NE 1, NE 1 SECTION 18-50-42 AND W. R/W LINE (S2, K/M) 201.35,52,E 22.29 **'8**E,60E 201.35,52,E -110,-B.C.R. E CÓRNER LOT 1 8. 10. PG. 38 B.C.R. NO THE NE 2 OF THE NE 2 8 4 OF THE NE 4 OF THE NE 2 5 SECTION 18-50-42 ¥ ¥ ¥ 器음 PORTION OF THE V & OF THE I SECTION 18-50-42 8.8 P.O.B. (2) SE CORNER P.B. 10. P. AND THE CENTERLINE C COUNTY ROCK ROAD COUNTY 3 P.B. C. AND P.B. C 4 ≩6 W. 32, 25.10N 1.601-844.50 ACREAGE N88.04 201.25,52,E 5 PLAT 35 B.C.R. SECTION WESTWOOD TERRACE P.B. 10, PG. 38 B.C.R. LOTS 18 THROUGH 34 NE CORNER FRAM - DAVIE P P.B. 132, PG. 31 PARCEL 'A' WESTWOOD TERRACE P.B. 10, PG. 38 B.C.R. LOTS 1 THROUGH 17 6 <u>(</u> 345.08 2 æ MATCH LINE SEE SHEET 3 OF 4 60 120 0 **SCALE FEET** LEGEND: PG. PLAT BOOK P.B. SHEET 4 OF 4 BROWARD COUNTY RECORDS B.C.R. CITY OF FORT LAUDERDALE RIGHT OF WAY R/W N.T.S. NOT TO SCALE EXHIBIT 1 PARKS, RECREATION AND OPEN SPACE (P) SHIRLEY SMALL PARK REZONING FROM (RS-8) AND (CB) TO (P) (CB) COMMUNITY BUSINESS (RS-8)RESIDENTIAL SINGLE FAMILY/LOW MEDIUM DENSITY ENGINEERING DATE: 10/7/22 BY: M.D. DIVISION SCALE: 1"=60' CHK'D M.D. CAM # 23-0442 Exhibit 7

Page 8 of 8