

## Public Works Update – Flash Flood 2023 April 12 - 21, 2023

City Commission Presentation May 2, 2023



### Agenda

- Rain Event and Rescue Operations April 12 –13, 2023
- Recovery Operations April 13 –20, 2023
  - Task Force Unwatering
  - Daily Situation Update
- Stormwater System and Stormwater Master Plan
- Debris Removal Operations
- Lessons Learned
- Immediate Actions and Long Term Plan

CAM 23-03478 Exhibit 1 Page 2 of 28

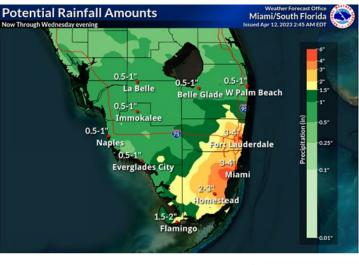


### Rain Event and Rescue Operations April 12 - 13, 2023

3:12 pm Melrose Manors flooding - 2 pump trucks respond
4:12 pm Flooding reported into homes in Edgewood
4:37 pm Edgewood received 8" rain
5:00 pm PW trucks pulled in for safety concerns Kinney Tunnel Closed
5:30 pm Croissant Park received 10" rain
6:22 pm 11" rain reported across city
9:00 pm Partial Activation EOC
11:57 pm Emergency Proclamation Issued







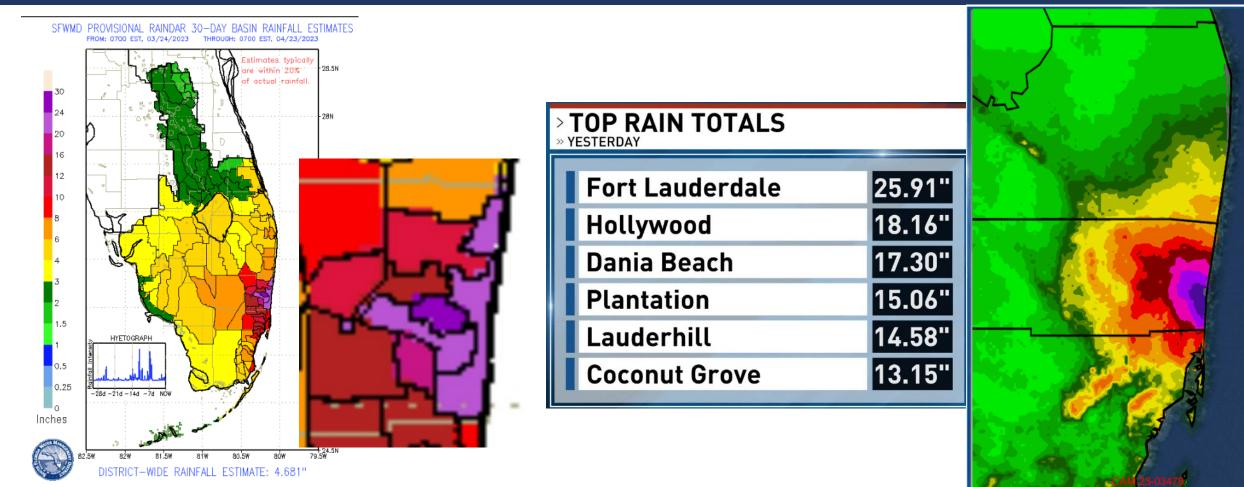


Fort Lauderdale Airport is closed due to flooding...





### Rainfall Amounts April 12 – 13, 2023

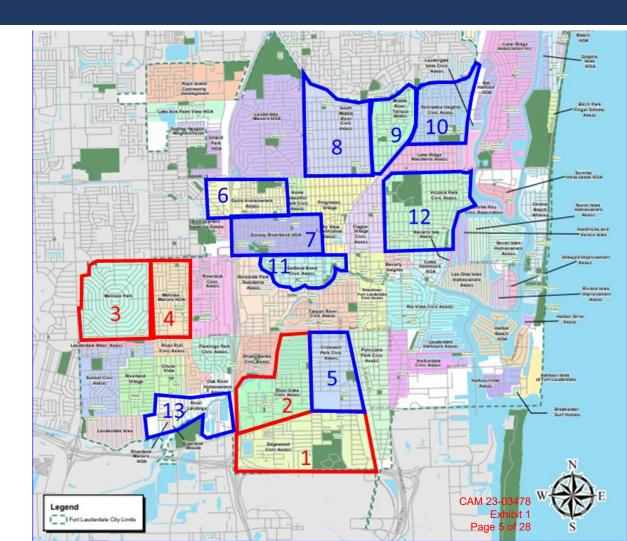




### Neighborhoods <u>Initially</u> Reporting Major Impacts

#### **Initial Flooding Assessments**

- 1) Edgewood
- 2) River Oaks
- 3) Melrose Park
- 4) Melrose Manors
- 5) Croissant Park
- 6) Durrs
- 7) Dorsey Riverbend
- 8) South Middle River
- 9) Middle River Terrace
- 10) Poinsettia Heights
- 11) Sailboat Bend
- 12) Victoria Park
- 13) River Landing





### City Hall Impacts of Flash Flood



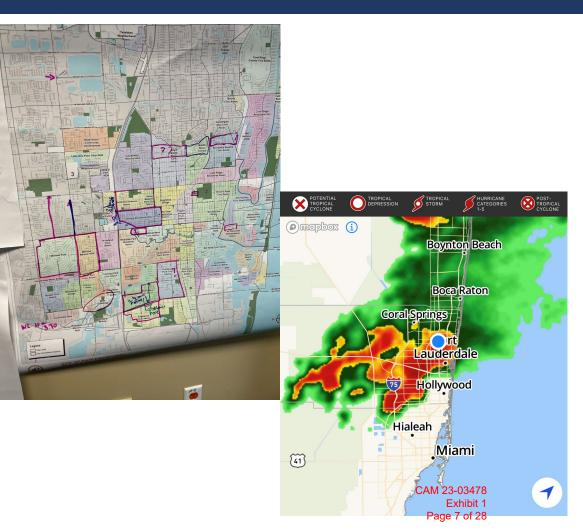




### Recovery Operations April 13, 2023

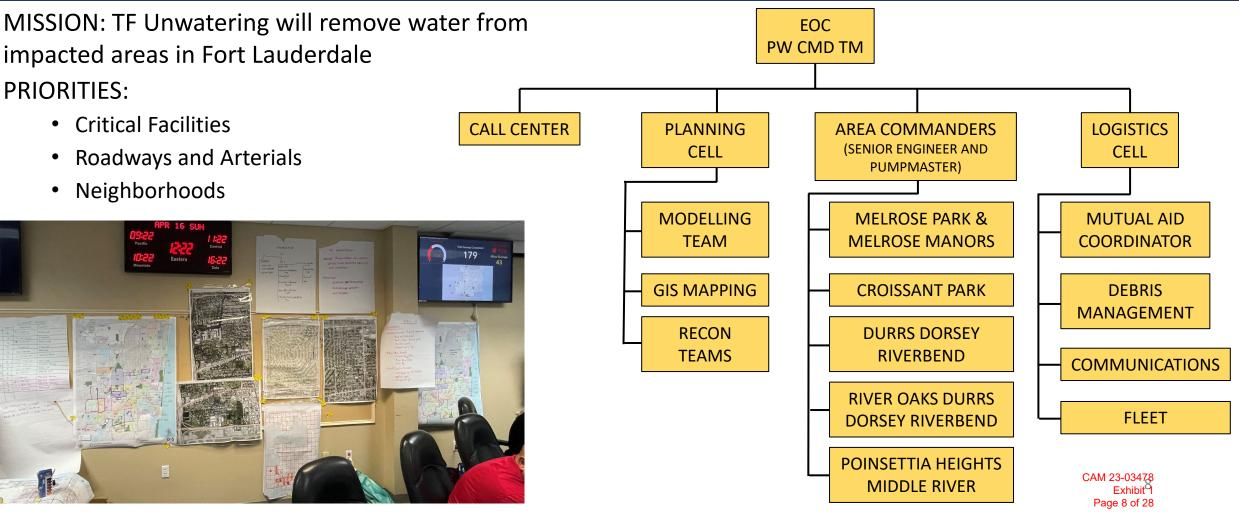
#### **Initial Situation**

- Numerous Areas Flooded Up to 26" of rain
- Police/Fire Rescue operations ongoing
- City Hall/Communications down
- GTL exceeding 100 MGD
- 30+ Wastewater stations offline
- Multiple water/sewer breaks reported
- All PW vehicles deployed
- 12:00 am Monitoring activity and prioritizing response from EOC
- 7:00 am Area Assessments ongoing
- 10:00 am City Hall Unwatering ongoing
- 10:30 am Multiple vendors engaged for emergency pumping services
- 2:00 pm Vendor Trucks in operation
- 3:00 pm Additional rain began (3")
- WebEOC request for additional pumping capacity



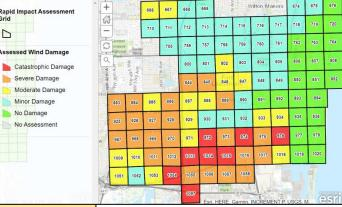


### Recovery Operations Task Force (TF) Unwatering





# Recovery Operations April 14, 2023



#### Assets on Hand

28 Pumping and/or Vactor Trucks

5 City, 17 Contractor, 6 Mutual Support

#### **Road and Arterials**

SW 27 Ave between Broward and Davie (Passable)

SW 31 Ave between Broward and Davie (Passable)

- Sistrunk (Passable Trucks/SUVs, cars not recommended)
- NW 9 Ave (Passable trucks/SUVs, cars not recommended)

Riverland Road (Coned Off)

Multiple sink holes

#### Water and Wastewater

GTL: 98 MGD; discharging over the Emergency Outfall Lift Stations: 120 surcharged: 6 without power Water Main Breaks: 2

#### **Call Center**

1,257 calls since 6AM; 4,432 since incident began

#### **City Hall**

Basement drained; assessments initiated

#### Heavily Impacted Neighborhoods (above 1' Depth)

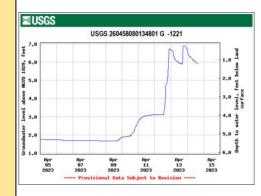
- Edgewood (2-3') Canals too high to pump; tankers only
- River Oaks (2-3') Initiated pumping w/new stormwater system
- Melrose Manors (2-3') Tankers only; no connection to waterways/outfalls. Meeting with County to discuss
- **Melrose Park** (2-3') Drainage ditch not flowing due to waterway elevations/sluice gate
- **Durrs** (2-3') Tankers only; no connection to waterways/outfalls
- **Dorsey-Riverbend** (2-3') Tankers only; no connection to waterways/outfalls

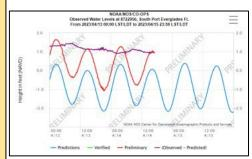
#### **Additional Areas of Concern**

- Sailboat Bend
- Victoria Park (East Side)
- Croissant Park
- **Riverland Areas**
- SE Isles •
- South Middle River
- **Poinsettia Heights**
- Middle River Terrace
- Holiday Park Reunification Center entrance flooded

#### 9:49 am FDOT authorizes discharging into FDOT systems

11:00 am Meeting to authorize discharge into Broward County system





CAM 23-03478 Exhibit Page 9 of 28



### Recovery Operations April 14, 2023

#### **River Oaks Progress :**





#### Holiday Park (Red Cross)



CAM 23-03478 Exhibit 1 Page 10 of 28



### Recovery Operations April 15, 2023



#### Assets on Hand

36 Pumping and/or Vactor Trucks

8 City, 21 Contractor, 7 Mutual Support

#### Road and Arterials

All Roadways Passable

- Road Crew responding to potholes and sinkholes
- Road Assessments initiated

Muck removal initiated in Melrose Park

#### Water and Wastewater

GTL: 83 MGD; discharging over the Emergency Outfall Lift Stations: 48 surcharged, all on FPL power; 2 out of service

Water Main Breaks: 0

Wastewater Break: 1

#### Call Center

5,127 calls since incident began

#### <u>City Hall</u>

Emergency Repairs ongoing


#### Heavily Impacted Neighborhoods (1 to 3' Depth)

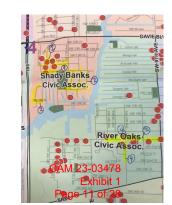
- Edgewood (1') Initiated pumping into FDOT system at SW 9<sup>th</sup> and 12<sup>th</sup> Ave;
- **River Oaks** (1-2') 2 x 12" pumps operating into South Fork New River
- Melrose Manors (2') Tankers only; no connection to waterways/outfalls
- Melrose Park (1') Levels fall by 1' following opening of sluice gate; cleaned debris buildup in system
- **Durrs** (ponding) All roads open and passable
- **Dorsey-Riverbend** (1-2') Tankers only; no connection to waterways/outfalls

#### **Additional Areas of Concern**

- Sailboat Bend: 6" flooding in some areas
- Victoria Park: (East Side) 6" 9" in some areas
- Croissant Park: 2" of ponding water
- Riverland Areas County response
- SE Isles
- South Middle River: Dry; small pockets of standing water
- Poinsettia Heights: Dry; small pockets of standing water
- Middle River Terrace
- Holiday Park: pump truck needed to maintain access









### Recovery Operations April 15, 2023

Edgewood



#### **River Oaks**



Melrose Manors



CAM 23-03478 Exhibit 1 Page 12 of 28



## Recovery Operations April 16, 2023



#### Assets on Hand

36 Pumping and/or Vactor Trucks

1 City, 25 Contractor, 10 Mutual Support

#### **Road and Arterials**

Day 2 Road assessments ongoing

Road Crew responding to potholes and sinkholes Muck removal ongoing in areas no longer flooded Durrs roads swept

#### Water and Wastewater

GTL: 81 MGD; emergency outfall discharge resumed After rainfall started

Lift Stations: 37 surcharged, 2 out of service

Water Main Breaks: 0

Wastewater Breaks: 0

#### Call Center

5,909 calls since incident began

#### <u>City Hall</u>

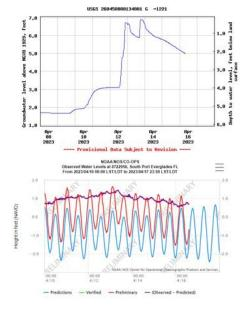
**Emergency Repairs ongoing** 

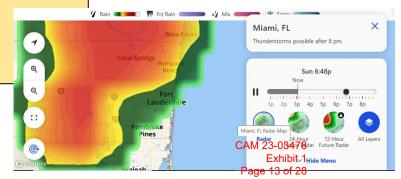
#### Heavily Impacted Neighborhoods (1 to 3' Depth)

- **Edgewood** (4") Pumping into FDOT system at SW 9<sup>th</sup> and 12<sup>th</sup> Ave; unable to pump into River Oaks due to surcharging
- River Oaks (1-2') 2 x 12" pumps operating into South Fork New River
- Melrose Manors (over 6") Tankers only; no connection to waterways/outfalls
- **Melrose Park** (4"-6") Flooding persists in middle of neighborhood. Debris cleared at grates to improve flow
- **Durrs** (ponding) All roads open and passable
- Dorsey-Riverbend All roads open and passable

#### **Additional Areas of Concern**

- Sailboat Bend: Dry; small pockets of standing water
- Victoria Park: Dry; small pockets of standing water
- Croissant Park: 2" of ponding water
- Riverland Areas County response







### Recovery Operations April 16, 2023

#### River Oaks





#### **Melrose Manors**





CAM 23-03478 Exhibit 1 Page 14 of 28



### Recovery Operations April 17, 2023



#### Assets on Hand

27 Pumping and/or Vactor Trucks

2 City, 18 Contractor, 7 Mutual Support

#### **Road and Arterials**

Day 3 Road assessments ongoing

Road Crew responding to potholes and sinkholes Muck removal in Melrose Manors, River Oaks Durrs and Dorsey-Riverbend roads swept

#### **Water and Wastewater**

GTL: 89 MGD; discharging over emergency outfall Lift Stations: 48 surcharged Water Main Breaks: 5

Wastewater Breaks: 0

#### Call Center

6,761 calls since incident began

#### <u>City Hall</u>

Emergency Repairs ongoing

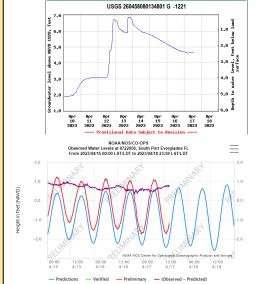
#### Heavily Impacted Neighborhoods (1 to 3' Depth)

- Edgewood (Ponding) Pumping into FDOT system at SW 9<sup>th</sup> and 12<sup>th</sup> Ave; unable to pump into River Oaks due to surcharging
- **River Oaks** (Ponding) 2 x 12" pumps operating into South Fork New River
- Melrose Manors (over 6") Added 6" pump on SW 1<sup>st</sup> St, discharging to Broward Blvd and continued tanker use
- Melrose Park (4"-6") Flooding persists in middle of neighborhood
- Durrs (ponding) All roads open and passable
- Dorsey-Riverbend All roads open and passable

#### **Additional Areas of Concern**

- Sailboat Bend: Dry; small pockets of standing water
- Victoria Park: Dry; small pockets of standing water
- Croissant Park: 2" of ponding water
- Riverland Areas County response

\*Conditions worsened due to additional rainfall during the previous 24 hours



≈USGS



CAM 23-03478 Exhibit 1 Page 15 of 28



### Recovery Operations April 17, 2023

#### **Melrose Manors**







CAM 23-03478 Exhibit 1 Page 16 of 28



### Recovery Operations April 18, 2023



#### Assets on Hand

24 Pumping and/or Vactor Trucks

2 City, 11 Contractor, 10 Mutual Support

#### Road and Arterials

Day 4 Road assessments ongoing

Road Crew responding to potholes and sinkholes Muck removal through all impacted areas Roadway sweeping of areas no longer flooded

#### Water and Wastewater

GTL: 79 MGD; intermittently discharging over emergency outfall

Lift Stations: 31 surcharged

Water Main Breaks: 0

Wastewater Breaks: 0

#### Call Center

8,214 calls since incident began

#### <u>City Hall</u>

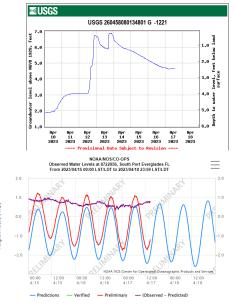
Emergency Repairs ongoing

#### Heavily Impacted Neighborhoods (1 to 3' Depth)

- **Edgewood** (Ponding") Pumping into FDOT system at SW 9<sup>th</sup> and 12<sup>th</sup> Ave; unable to pump into River Oaks due to surcharging
- **River Oaks** (Ponding') 2 x 12" pumps operating into South Fork New River
- **Melrose Manors** (4" or less) Flooding persists in eastern portion of neighborhood; continued use of tankers and 2 stationary pumps
- Melrose Park (4"-6") Flooding persists in middle of neighborhood
- Durrs All roads open and passable
- Dorsey-Riverbend All roads open and passable

#### **Additional Areas of Concern**

• Riverland Areas – County response





#### CAM 23-03478 Exhibit 1 Page 17 of 28



### Recovery Operations April 18, 2023

#### **Melrose Manors**





Melrose Park





CAM 23-03478 Exhibit 1 Page 18 of 28



## Recovery Operations April 19, 2023



#### Assets on Hand

All Contractor and Mutual Aide Dewatering Assets released at 3:00PM

#### **Road and Arterials**

Muck removal ongoing in impacted areas and initiated in Melrose Park and Melrose Manors Swept roads in Riverland area

#### Water and Wastewater

GTL: 70-80 MGD; no longer discharging over emergency outfall Lift Stations: 26 surcharged

Water Main Breaks: 0

Wastewater Breaks: 0

#### Call Center

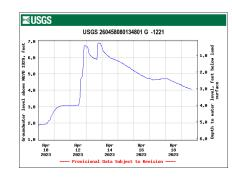
9,371 calls since incident began

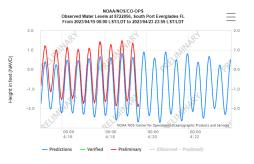
#### <u>City Hall</u>

**Emergency Repairs ongoing** 

#### Heavily Impacted Neighborhoods (1 to 3' Depth)

- Edgewood All roads open and passable
- River Oaks All roads open and passable
- Melrose Manors (Ponding) All roads open and passable; Flooding restricted to swales
- Melrose Park (Ponding) All roads open and passable; Flooding restricted to swales
- **Durrs** All roads open and passable
- Dorsey-Riverbend All roads open and passable









### Recovery Operations April 19, 2023

#### Melrose Manors

Melrose Park



CAM 23-03478 Exhibit 1 Page 20 of 28



### Recovery Operations April 19, 2023

#### Melrose Park Drainage Ditch and Catch Basin Clearing







CAM 23-03478 Exhibit 1 Page 21 of 28



### Recovery Operations April 20, 2023

#### **Road and Arterials**

Muck Removal Activities continue in the Melrose Manors, Melrose Park, Riverland, River Oaks, Edgewood, Dorsey Riverbend, and Durrs Neighborhoods

Streetsweeping continues in impacted areas

#### Water and Wastewater

GTL: 75 MGD

Lift Stations: 19 surcharged

Water Main Breaks: 1

Wastewater Breaks: 0

#### **Call Center**

9,690 calls since incident began; Call Center experienced significant technical issues preventing calls from being answered (resolved 7AM)

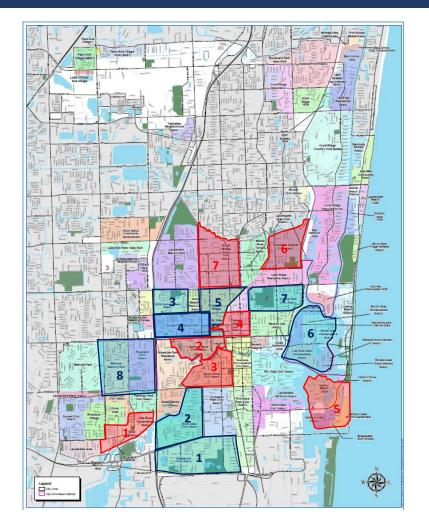
CAM 23-03478 Exhibit 1 Page 22 of 28



### Stormwater Master Plan

#### Tranche 1

- 1. Edgewood: In Construction
- 2. River Oaks: In Construction
- 3. Durrs: Design Complete; Bidding May 2023
- 4. Dorsey-Riverbend: Design Complete; Bidding May 2023
- 5. Progresso Village: Design Complete; Bidding May 2024
- 6. Southeast Isles: Design Complete; Bidding May 2025
- 7. Victoria Park: Design Complete; Bidding May 2024
- 8. Melrose Manors/Riverland Civic: In Design; est completion Dec 2024
- Tranche 2 (Planning and Design to begin 2025)
  - 1. Riverland Road Areas
  - 2. Sailboat Bend
  - 3. Tarpon River
  - 4. Flagler Village
  - 5. Harbor Isles/Inlet
  - 6. Poinsettia Heights
  - 7. South Middle River



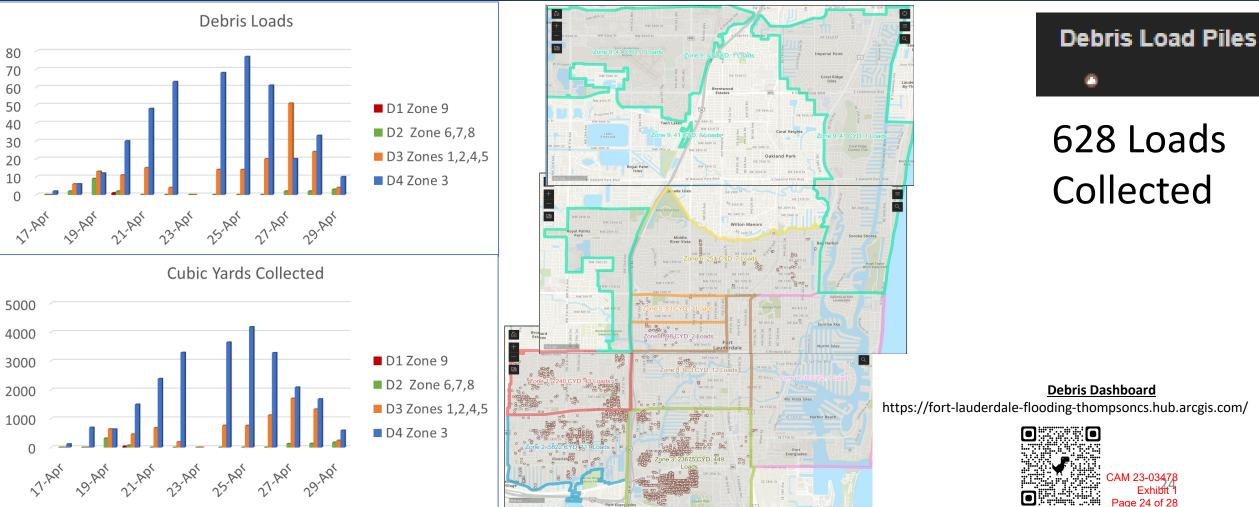






# Daily Debris Summary (as of 4/29)

NOTE: District Boundaries do not exactly align with the Debris Zones





### Recovery Operations Lessons Learned

- Effectiveness of Portable Pumps vs Vactor/Pumping Trucks
- Stormwater Operations not staffed for 24/7 operations; organizational changes needed during emergencies for operations greater than 48 hours to maintain continuous coverage
- Impact of canal levels and groundwater levels on drainage capacity and unwatering operations
- Importance of ILAs with Broward County, Lauderhill and adjacent communities to operate & maintain systems
- Emergency use of Broward County / FDOT drainage systems necessary when flood thresholds reached
- Use of emergency contracts to augment vactor/pump truck capacity
- Area commanders & pump masters to manage operations in each neighborhood
- Coordination of mutual aid support
- Airtags to track location of vendors/mutual support vehicles to augment GPS tracking of City vehicles
- Use of drones and helicopters for rapid assessments
- Debris clearing of stormwater systems to aid in water flow (Melrose Park ditch)
- Integration of Qalerts, GIS mapping, and recon teams for situational awareness (assessment and prioritization)
- Muck removal and debris management scheduled immediately following unwatering operations



### Recovery Operations Immediate Actions

- Temporary Pumping Plan for Melrose Manors with sump pits, pre-identified equipment, and ILAs with Broward County and FDOT
- Accelerate Melrose Manors design and permitting to the extent possible
- Procure additional Vactor truck and 4"/6" pumps with hoses
- Work with IT to develop GIS tracking program to directly input recon data



### Recovery Operations Long Term Plan

- Review priorities for Stormwater Master Plan
  - Tranche 1
    - Edgewood & River Oaks In Construction
    - Durrs & Dorsey Riverbend Solicitation May 2023, start construction January 2024
    - Progresso & Victoria Park Solicitation May 2024, start construction January 2025
    - Southeast Isles Solicitation May 2025, start construction January 2026
    - Melrose Manors Design complete December 2024, solicitation January 2025, start construction September 2025
  - Tranche 2 development planning and design January 2025 December 2027

Riverland Road Areas	Наг
Sailboat Bend	Poi
Tarpon River	Soι
Flagler Village	

Harbor Isles/Inlet Poinsettia Heights South Middle River

 Adjust staffing levels to prioritize and accelerate stormwater project execution (project management)
 Adjust staffing levels to prioritize and accelerate stormwater project execution (project Exhibit 1 Page 27 of 28



### Conclusion

Although much more intense than any storm system is designed to handle, the rain event of April 2023 demonstrated the City's strong emergency response capacity and the ability to quickly implement respond need to for robust response plans to alleviate flooding