NEW RIVER CENTER SPECIAL SIGN DISTRICT

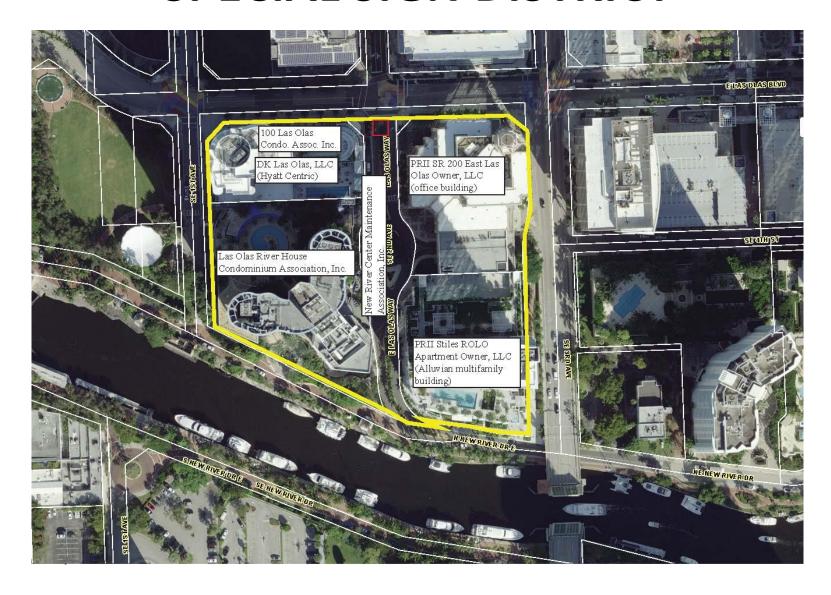


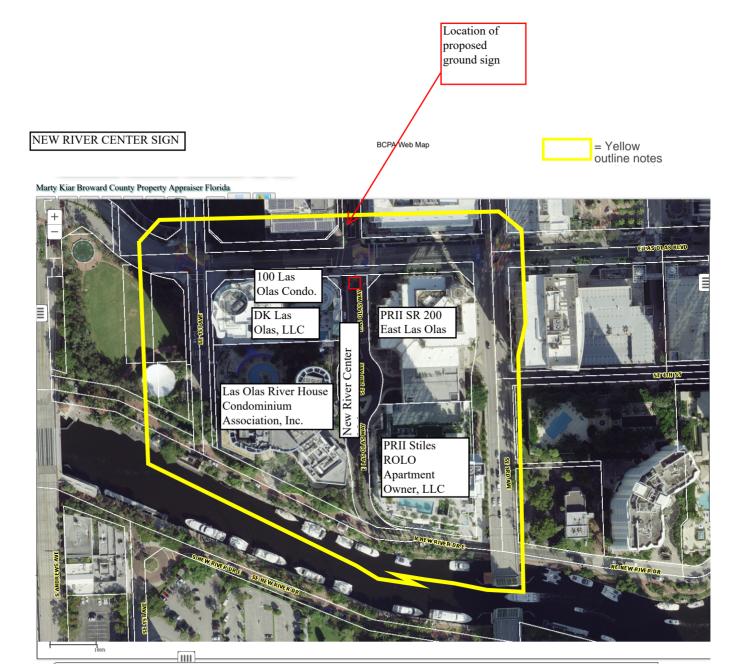
Table of Contents:

- 1- Aerial with location of proposed sign
- 2- Land use and zoning maps
- 3- Sign plan/rendering
- **4- New River Center Plat**



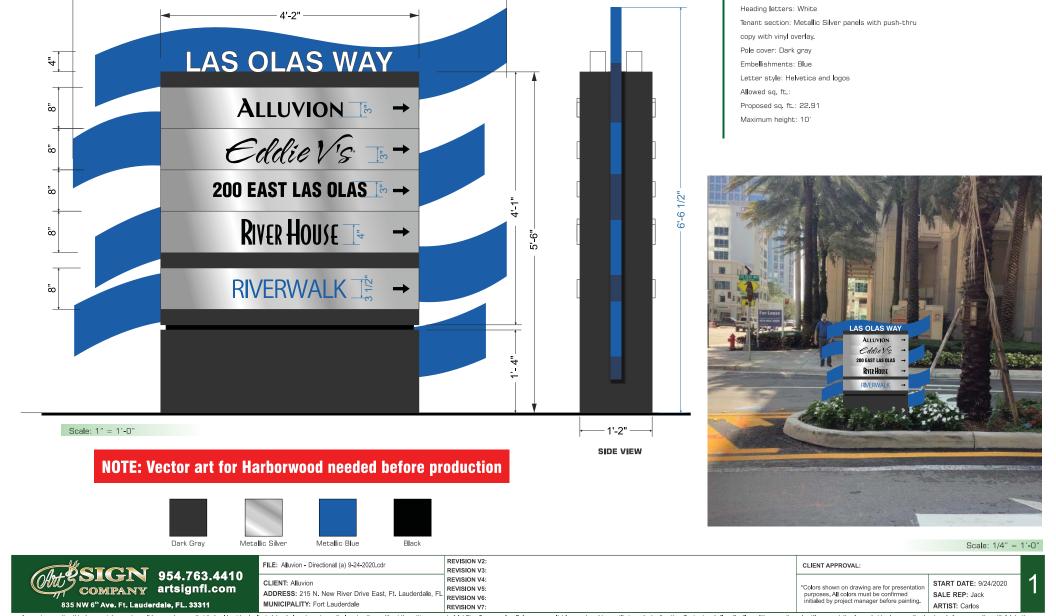


2 of 8



https://gisweb-adapters.bcpa.net/bcpawebmap_ex/bcpawebmap.aspx

1/1



Any party accepting this document does so in confidence and agrees that it should not be duplicated, in whole or in part, nor disclose to others without the written consent of Art Sign Company, Inc. Reference copy list for copy/graphic specific to each sign location. Contractor shall verify all conditions on site and notify any variation from what is shown on the drawings before proceeding with fabrication.

CASE: UDP-T22003 Exhibit 2

4 of 8

22003 CAM #22-0327 Exhibit 2 4 of 8



| ABCICRI OF A TOO AAAO | FILE: Alluvion |
|---|---|
| SIGN 954.763.4410 COMPANY artsignfl.com 835 NW 6th Ave. Ft. Lauderdale, FL. 33311 | CLIENT: Allur ADDRESS: 2 MUNICIPALI |
| | |

| FILE: Alluvion - Directional (a) 9-24-2020.cdr | REVISION V2: 7/16 - Dimensions from stop line to median, to signage (JA) REVISION V3: | CLIENT APPROVAL: | | |
|---|---|--|---|---|
| CLIENT: Alluvion ADDRESS: 215 N. New River Drive East, Fort Lauderdale, F MUNICIPALITY: Fort Lauderdale | REVISION V4: REVISION V5: TEVISION V6: REVISION V7: | *Colors shown on drawing are for presentation purposes. All colors must be confirmed initialed by project manager before painting. | START DATE: 9/24/2020 SALE REP: Jack ARTIST: Carlos | 2 |
| plicated, in whole or in part, nor disclose to others without the written consent of Art Sign Company, Inc. Reference copy list for copy/graphic specific to each sign location. Contractor shall verify all conditions on site and notify any variation from what is shown on the drawings before proceeding with fabrication. | | | | |

DESCRIPTION

STATE OF FLORIDA COUNTY OF BROWARD SS KNOW ALL MEN BY THESE PRESENTS THAT REVERWALK CENTER JOINT WENTURE, A FLORIDA GENERAL PARTNERSHP,

OWNER OF THE LANDS DESCRIBED HEREON AS BEING INCLUDED WITHIN THIS

PLAT, HAS CAUSED SAID LANDS TO BE SURVEYED AND PLATTED IN THE MANNER SHOWN HEREON, SAID PLAT TO BE KNOWN AS "NEW RIVER CENTER",

A REPLAT.

EASEMENTS SHOWN HEREON ARE DEDICATED TO THE PERPETUAL USE OF

CASSIGNET'S SHOWN REFERD ARE DEDICATED 10 THE PERMETURAL USE OF THE PUBLIC, FOR PROPER PURPOSE, THE PUBLIC FOR PROPER PURPOSE, PROPER PURPOSES, IN WINESS WHEREOF, THE REVERBALK-CENTER I JOINT VENTURE, A FLORIDA OF PARTHERSHIP MAS CHIESD THESE PRESENTS TO BE EXECUTED THIS AND 1990.

NITES NITES BY STEEN PROSPECT STEEN STEEN STEEN PROSPECT STEEN PROSPECT.

"NEW RIVER CENTER"

A PORTION OF THE N.E. 1/4 OF SECTION 10, TOWNSHIP 50 SOUTH, RANGE 42 EAST

A REPLAT OF A PORTION OF BLOCK 30, TOWN OF FORT LAUDERDALE, PLAT BOOK B, PAGE 40, DADE COUNTY RECORDS CITY OF FORT LAUDERDALE, BROWARD COUNTY, FLORIDA A PORTION OF LOTS I, 13, 14, 15, 16, 17, 18, 19, AND 20 AND ALL OF LOTS 2, 3, 4, 5, 6, 7, 6, 9, 10, II, AND 12, BLOCK 30, "TOWN OF FORT LAUDERDALE", ACCORDING TO THE PLAT THEREOF, AS RECORDED IN PLAT & BOOK "B", PAGE 40 OF THE PUBLIC RECORDS OF DADE COUNTY, FLORIDA, BEING MORE PARTICULAR—LY DESCRIBED AS FOLLOWS:

KEITH AND SCHNARS, P.A. ENGINEERS - PLANNERS - SURVEYORS
6500 NORTH ANDREWS AVENUE
FORT LAUGEDALE, FLORIDA 33309 (305) 776-1616 FEBRUARY, 1990



BROWARD COUNTY OFFICE OF PLANNING

THIS PLAT IS HEREBY APPROVED AND ACCEPTED FOR RECORD



3-18-52

19

294

700

BROWARD COUNTY ENGINEERING DIVISION

THIS PLAT IS HEREBY APPROVED AND ACCEPTED FOR RECORD.

HENRY P. COOK
FLORIDA P.E., REG. NO. 12506DIRECTOR OF ENGINEERING

BY: Emilio V. Dufus EMILIO V. LLUFRIO FLORIDA PL.S., REG. NO. 4429 COUNTY SURVEYOR DATE: 3/17/92.

DATE: 3-/8-9-

BROWARD COUNTY PLANNING COUNCIL

December 6, 1990

BY: 2 . Amily

THIS IS TO CERTIFY THAT THE BROWARD COUNTY PLANNING COUNCIL APPROVED THIS PLAT SUBJECT TO ITS CONCLUNICE WITH DEDICATION OF RIGHTS OF WAY FOR PLAT SUBJECT TO ITS CONCLUNICE WITH DEDICATION OF GIVEN FOR THE PLATFORM OF APPRIL AD. 1994

BY: A TO CHAMPERSON DATE

DATE

THIS PLAT COMPLIES WITH THE APPROVAL OF THE BROWARD COUNTY PLANNING COUNCIL OF THE ABOVE DATE AND IS HEBBBY APPROVED AND ACCEPTED FOR RECORD THIS 22 DAY OF

BROWARD COUNTY FINANCE AND ADMINISTRATIVE

SERVICES DEPARTMENT, COUNTY RECORDS DIVISION-

THIS IS TO CERTIFY THAT THIS PLAT COMPLIES WITH THE PROVISIONS OF CHAPTER 177, FLORIDA STATUTES, AND WAS ACCEPTED FOR RECORD BY THE BOARD OF COUNTY COMMISSIONERS OF BROWARD COUNTY, FLORIDA, THIS 18 DAY

DEDICATION

STATE OF FLORIDA
COUNTY OF BROWARD
SS KNOW ALL MEN BY THESE PRESENTS THAT
NEWS AND SUN-SENTINEL COMPANY,
A DELAWARE CORPORATION,

OWNER OF THE LANDS DESCRIBED HEREON AS BEING INCLUDED WITHIN THIS PLAT, HAS CAUSED SAID LANDS TO BE SURVEYED AND PLATTED IN THE MANNER SHOWN HEREON, SAID PLAT TO BE KNOWN AS 'NEW RIVER CENTER',

A REPLAT.

A REPLAT.

EASSMENTS SHOWN HEREON ARE DEDICATED TO THE PERPETUAL USE OF THE PUBLIC, FOR PROPER PROPOSES. ROUGHTS-OF-MAY SHOWN HEREON ARE DEDICATED TO THE PUBLIC FOR PROPER PURPOSES.

WHITESS MEMBERO, THE NEWS AND SUB-SENTINEL COMPANY, A DELANAGE COMPANY MAY BE PRESENTED TO BE DESCRIBED THIS DESCRIPTION OF THE PUBLIC PROPERTY OF THE PUBLIC PUBLIC PROPERTY OF THE PUBLIC PROPERTY OF THE PUBLIC PROPERTY OF THE PUBLIC PUBLIC PROPERTY OF THE PUBLIC PUBL

WINESS O 11-10-10

BY: THOMAS P. O'DONNELL PRESIDENT NEWS AND SUN-SENTINEL COMPANY

ACKNOWLEDGEMENT STATE OF FLORIDA SS

BEFORE ME PERSONALLY APPEARED THOMAS P. O'DONNELL PRESIDENT

TO ME WELL KNOWN AND KNOWN TO ME TO BE THE INDIVIDUAL DESCRIBED IN AND WHO EXECUTED THE FORECOND DEDICATION AS PRESIDENT OF NEWS AND SUN-SENTINEL COMMANY, A DELAWARC CORPORATION, AND THAT HE ACKNOWLEDGED BEFORE ME THAT HE EXECUTED SUCH DEDICATION AS SUCH OFFICER, AND THAT SAID DEDICATION IS THE FREE ACT AND DEED OF SAID OFFICER.

WITHESS MY HAND AND SEAL THIS L DAY OF NOV A.D., 1990.

WY COMMISSION EXPIRES:

MY COMMISSION EXPIRES:

MY COMMISSION EXPIRES:

MY COMMISSION EXPIRES:

CITY COMMISSION

LITY COMMISSIONTY

THIS IS TO CERTIFY THAT THIS PLAT HAS BEEN ACCEPTED AND
APPROVED FOR RECORD BY THE CITY COMMISSION OF THE CITY OF FORT
APPROVED FOR RECORD BY THE CITY COMMISSION OF THE CITY OF FORT
CITY COMMISSION THIS DEPLOY OF THE CITY OF TH

THIS IS TO CERTIFY THAT THIS PLAN HAS BEEN APPROVED BY THE PLANNING AND ZONING BOARD OF THE CITY OF FT. LAUDERDALE, FLORIDA, THIS $\underline{274h}$ DAY OF $\underline{71uB}$, A.D. 1990.

SEPTEMBER 25, 1993

DEDICATION

Had S. Plank Care Son

ACKNOWLEDGEMENT

STATE OF FLORIDA SS

"/5/40

BEFORE ME PERSONALLY APPEARED TERRY W. STILES, PRESIDENT

ACKNOWLEDGEMENT

STATE OF FLORIDA COUNTY OF BROWARD SS

WITNESS MY HAND AND SEAL THIS DAY OF ET. A.D., 1990.

TO ME WELL KNOWN AND KNOWN TO ME TO BE THE INDIVIDUAL DESCRIBED IN AND WHO EXECUTED THE FOREOGONG DEDICATION AS DIRECTOR OF REAL ESTATE FOR THE TREBUNE COMPANY, HERDON AND THAT HE ACKNOWLEDOB BEFORE ME THAT HE EXECUTED SUCH DEDICATION AS OFFICER, AND THAT SAID DEDICATION IS THE FREE ACT AND DEDICATION.

TO, ME WELL KNOWN AND KNOWN TO ME TO BE THE INDIVIDUAL DESCRIBED IN AND WHO EXECUTED THE FOREOMOR DEDICATION AS PRESIDENT OF STILES DOWNTOWN ASSOCIATES, MC, AND THAT HE ACKNOWLEDGED BEFORE ME THAT HE EXECUTED SUCH DEDICATION AS OFFICER, AND THAT SAID DEDICATION IS THE FREE ACT AND DEDICE OF SAID OFFICER.

WITNESS MY HAND AND SEAL THIS STDAY OF A.D., 1990.

BROWARD COUNTY FINANCE AND ADMINISTRATIVE SERVICES DEPARTMENT, COUNTY RECORDS DIVISION-RECORDING SECTION

THIS INSTRUMENT WAS FILED FOR RECORD THIS HEADY OF MOLECULE ALUS & AND RECORDED IN PLAT BOOK AST. PAGE AS RECORD VERIFIED.

ATTEST: B. JACK OSTERHOLT COUNTY ADMINISTRATOR

MINUTES SECTION

ATTEST B JACK OSTERHOLT COUNTY ADMINISTRATOR

BY: Carale C. Du

Namet School WITNESS AS TO BOTH

ACKNOWLEDGEMENT

STATE OF GEORGIA SS

MOVEMBER 1.1997

WE HEREBY CERTIFY THAT THE ATTACHED PLAT IS A TRUE AND CORRECT REPRE-SENTATION OF THE LANDS RECENTLY SURVEYED, SUBDIVIDED AND PLATTED UNDER COR RESPONSIBLE DIRECTION AND SURPEVISION, THAT THE SURVEY DATA SHOWN CONFORMS TO THE APPLICABLE RECOMERMENTS OF CHAPTER TIT, FLORDA STATUTES, AND WITH THE APPLICABLE SECTIONS OF CHAPTER TIT, FLORDA STATUTES, AND WITH THE APPLICABLE SECTIONS OF CHAPTER 21HH-6, FLORDA ADMINISTRATIVE CODE. THE PERMANENT REFERENCE MONAMENTS OF PAILS SINERS EST IN ACCORDANCE WITH SECTION 17T.0910F SAID CHAPTER 117. THE BENCHMARKS SHOWN ARE REFERENCED TO THE NATIONAL GEODETIC VERTICAL DATUM GALGA, DO FIRE 31 NOORFORMTY WITH STANDARDS ADDPTED BY THE NATIONAL OCEAN SLRYEY FOR THRO ORDER CONTROL STANDARDS.

WITNESS MY HAND AND SEAL THIS/3th DAY OF MAY A.D.,1990.

BLOCK SO, "TOWN OF FORT LUDBIPALE", ADECROOS OF DARK LUT HORSENS, ASSESSMENT AND THE ART COMPRISE OF DARK LUT HORSENS ASSESSMENT AND THE ART COMPRISE OF LUT HORSENS ASSESSMENT AND THE ART COMPRISE AT THE MORTHAGT COMPRISE OF LUT HORSENS ASSESSMENT AND THE ART COMPRISE AT THE MORTHAGT COMPRISE OF LUT HORSENS ASSESSMENT AND THE ART COMPRISE OF LUT HORSENS ASSESSMENT AND THE ART COMPRISE ASSESSMENT ASSESSMENT

SAID LANDS LYING IN THE CITY OF FORT LAUDERDALE, BROWARD COUNTY, FLORIDA; CONTAINING 6,729 ACRES, MORE OR LESS.

STATE OF GEORGIA COUNTY OF COBB SS THE FIRST NATIONAL BANK OF CHICAGO ANTIONAL BANK OF CHICAGO ANTIONAL BANK OF CHICAGO ANTIONAL BANK OF CHICAGO

A NATIONAL BANNING ASSOCIATION

IN THE MIDERSIGNED HERBEY CERTIFIES THAT IT IS THE RUDGE OF A MOTTGAGE

IN THE MIDERSIGNED HERBEY CERTIFIES THAT IT IS THE RUDGE OF A MOTTGAGE

IN THE MIDERSIGNED HERBEY CERTIFIES AND IN AND CONCENT

HERBEYS AND ARREST THAT IT IS MIDERATED REPORTS OF BROWNING COUNTY, SHALL IS

BOOK DISCUSSED THE DEBOCKTON SOWN HERBEYS WHERE WE ARE THE PRETTY OF THE DEBOCKTON SOWN HERBEYS WHERE WE ARE THE PRETTY OF THE DEBOCKTON SOWN HERBEYS WHERE WE ARE THE PRETTY OF THE DEBOCKTON SOWN HERBEYS WHERE WE ARE THE PRETTY OF THE DEBOCKTON SOWN HERBEYS WHERE WE ARE THE PRETTY OF THE DEBOCKTON SOWN HERBEYS WHERE WE ARE THE PRETTY OF THE DEBOCKTON SOWN HERBEYS WHERE WE ARE THE PRETTY OF THE DEBOCKTON SOWN HERBEYS WHERE WE ARE THE PRETTY OF THE DEBOCKTON SOWN HERBEYS WHERE WE ARE THE PRETTY OF THE DEBOCKTON SOWN HERBEYS WHERE WE ARE THE PRETTY OF THE DEBOCKTON SOWN HERBEYS WHERE WE ARE THE PRETTY OF THE DEBOCKTON SOWN HERBEYS WHERE WE ARE THE PRETTY OF THE DEBOCKTON SOWN HERBEYS WHERE WE ARE THE PRETTY OF THE DEBOCKTON SOWN HERBEYS WHERE WE ARE THE PRETTY OF THE DEBOCKTON SOWN HERBEYS WHERE WE ARE THE PRETTY OF THE DEBOCKTON SOWN HERBEYS WHERE WE ARE THE PRETTY OF THE DEBOCKTON SOWN HERBEYS WHERE WE ARE THE PRETTY OF THE P

MORTGAGEE'S CONSENT

STATE OF FLORIDA

MORTGAGEE CONSENT MORTGAGEE'S AG

PLANNING AND ZONING BOARD

CITY ENGINEER

CHAIRMAN MORTGAGEE'S CONSENT (K

Tris L. Mills

FLA. P.E. REG. * 9700

CITY CLERK

Dilione

Taubludary .







SEPTEMBER 25, 1445





Buke A







028-MP-90

DEDICATION OK

NOTARY DEDICATION OK.

SURVEYOR'S CERTIFICATE

KEITH AND SCHNARS, P.A.

BEFORE ME PERSONALLY APPEARED DAVID K. YOUNG AND NEIL A. FREEDLAND,

And main

NOTARY PUBLIC, STATE OF GEORGIA

TO ME WELL KNOWN AND KNOWN TO ME TO BE THE ROYDOLLS DESCRIBED IN AND WIG DEFECTED THE FOREGONE INSTRUMENT AS ASST. WICE PRESIDENT AS THE PREST HATCOME, BANK OF CHACLOGY, A MATIONAL DARKING ASSOCIATION, AND THEY ACKNOWLEDED BEFORE HE THAT THEYEXCUTED SAID INSTRUMENT AS SULFA OFFICERS.

Homes Sun Sunday 11-21-90
BY THOMAS GENE LUNSFORD DATE
PROFESSIONAL LAND SURVEYOR *4646 (FOR THE FIRM)

CASE: UDP-T22003 Fxhibit 2 6 of 8

CAM #22-0327 Exhibit 2 6 of 8

SHEET 2 OF 3

RIVER CENTER" A PORTION OF THE N.E. 1/4 OF SECTION 10, TOWNSHIP 50 SOUTH, RANGE 42 EAST

A REPLAT OF BLOCK 30, TOWN OF FORT LAUDERDALE", PLAT BOOK "B", PAGE 40, DADE COUNTY RECORDS CITY OF FORT LAUDERDALE, BROWARD, COUNTY, FLORIDA

PREPARED BY
KEITH AND SCHNARS, P.A.
ENINIBERS - PLANIBERS - SURVEYORS
6500 NORTH ANDREWS AVENUE
FORT LAUDERDALE, FLORIDA 33309
(305) 776-166
FEBRUARY, 1990

DEDICATION

DEDICATION

STATE OF FLOORAGE 35

KNOW ALL, MEN BY, THESE PRESENTS THAT

NOW ROYRE CONTER MANIPOMANCE ASSOCIATION, INC.

OWERS OF THE MANDS DESCRIBED AND A FLOORAGE OPENIN DELLOCATION THIN

FLATINGS CAUSED SEAR LANDS TO BE SERVED AS THE PROPERTY OF THE PRESENT AS THE PROPERTY OF THE PR

ACKNOWLEDGEMENT STATE OF FLORIDA COUNTY OF BROWARD SS

TO ME WELL KNOWN AND KNOWN TO ME TO BE THE MODIFICIAL DESCRIBED IN AND MINOSECUTIED THE FOREGOING DEDICATION AS PRESIDENT OF NOW RIVER CENTER FOREGOING CORPORATION, AND THAT HE ACKNOWLEDGED BEFORE ME THAT HE EXECUTED SUCH DEDICATION AS OF THAT HE ACKNOWLEDGED BEFORE ME THAT HE EXECUTED SUCH DEDICATION AS DISTRICT.

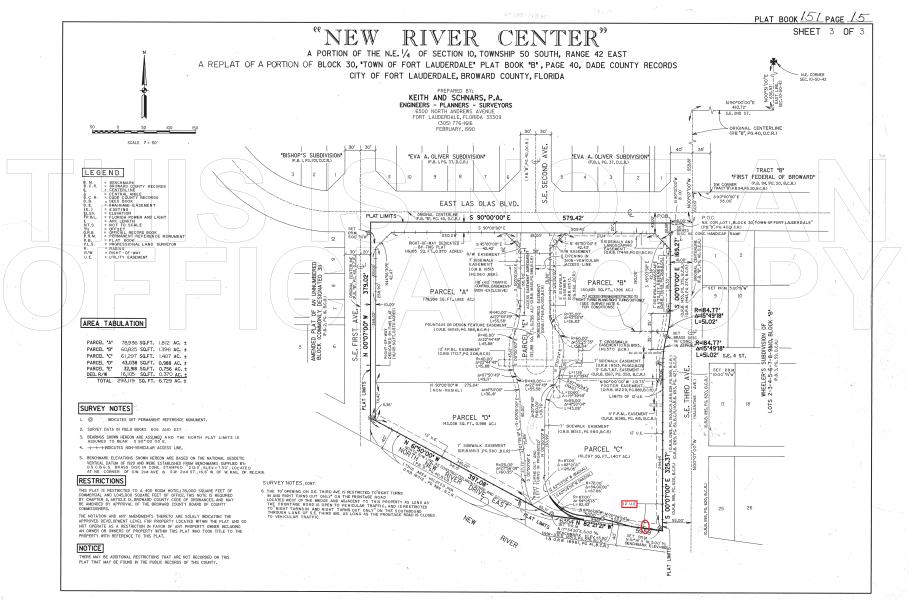
WINESS MY HAND AND SEAL THIS 19 TH DAY OF DECEMBER A.D., 1945

MY COMMISSION EXPRESS

DEDICATION



028-MP-90



028-MP-90