


PROPOSED CONDITIONS SECTION (TYP.)

DISTANCE FROM PROPERTY LINE TO PROPOSED TRIPLE PILE CLUSTERS

±43.4' - ±44.2'



THIS DRAWING AND ALL APPURTENANT MATTER CONTAINS INFORMATION PROPRIETARY TO THE CHAPPELL GROUP, INC. AND IS LOANED SUBJECT TO RETURN UPON DEMAND AND MUST NOT BE REPRODUCED, COPIED, LOANED, REVEALED, NOR LISTED FOR ANY PURPOSE OTHER THAN THAT FOR WHICH IT IS SPECIFICALLY FURNISHED WITHOUT EXPRESSED WRITTEN CONSENT OF THE CHAPPELL GROUP, INC.
© THE CHAPPELL GROUP, INC. 2013

THE Chappell GROUP INC.
714 East McNab Road
Pompano Beach, Florida 33060
tel. 954.782.1908
fax. 954.782.1108
www.thechappellgroup.com


- Environmental Consultants
- Marina & Wetland Permitting
- Mitigation Design & Monitoring
- TSE Species Surveys
- Phase I ESAs

3012 NE 20 COURT

PREPARED FOR:
SHUTTS & BOWEN, LLP


SECTIONS

Date: 5/29/13	Sheet:	of:
Proj No.: 13-0013	4	4













3012 NE 20th Ct, Fort Lauderdale, FL

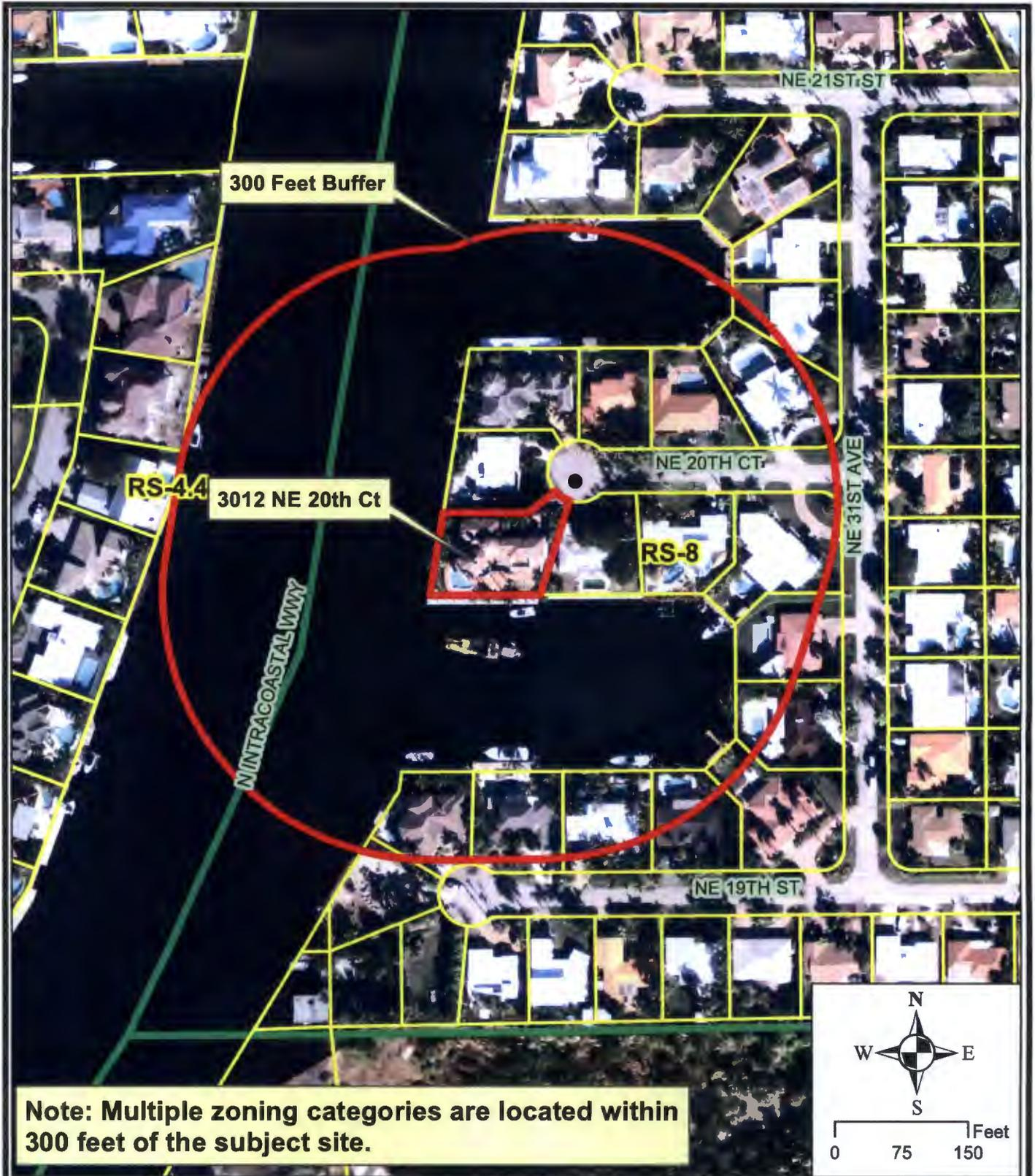
NE 20th Ct

NE 31st Ave

NE 19th St

© 2013 Google

Google earth



3012 NE 20th CT



